

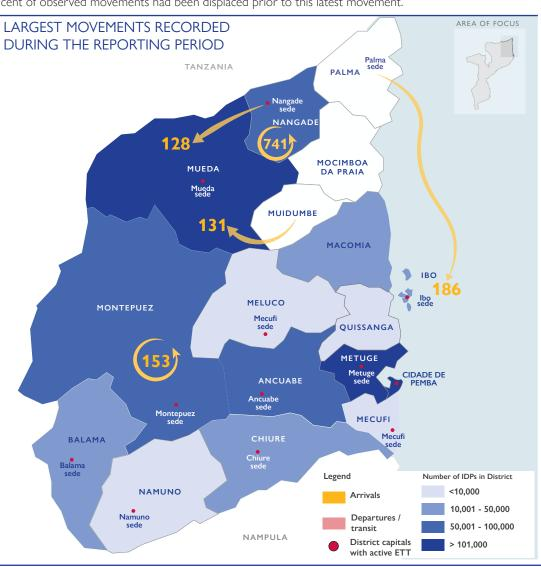
DISPLACEMENT TRACKING MATRIX - Mozambique EMERGENCY TRACKING TOOL (ETT)



DTM Emergency Tracking Tool (ETT) is deployed to track and provide up-to-date information on sudden displacement and other population movements

ETT Report: No. 117/25 - 31 August 2021

During the reporting period (25 to 31 August 2021), a total of 73 movements were recorded - 62 arrivals (2,059 individuals), 11 departures (167 individuals), The largest arrivals were recorded in Nangade (741 individuals), Montepuez (443 individuals), Mueda (259 individuals), Cidade de Pemba (220 individuals), and Ibo (216 individuals). A total 222 individuals originated from Palma district. Almost half of the population (42%) were displaced for the first time following attacks in Muidumbe and Nangade. An estimated 58 per cent of observed movements had been displaced prior to this latest movement.





2,226

PEOPLE ON THE MOVE **DURING THE** REPORTING PERIOD

11%

PALMA

46%

OF THE IDP MOVEMENTS MAIN REPORTED NEEDS ORIGINATED FROM

DEMOGRAPHICS

Women





49%

Bus



80%

OF THE REPORTED IDPs ARE LIVING WITH THE HOST COMMUNITY

76 **ELDERLY WERE** REPORTED. REPRESENTING THE LARGEST **VULNERABLE GROUP**

30%



MAIN DISTRICTS OF ORIGIN







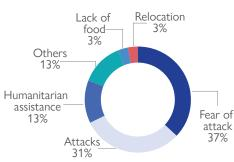
MEANS OF DISPLACEMENT

39%

Foot



REASON OF DISPLACEMENT





MAIN ARRIVAL DISTRICTS

33%

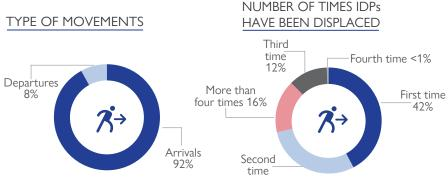
20%

12%

Nangade

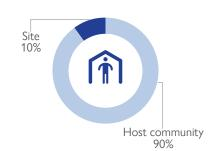
Montepuez

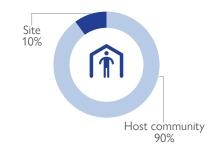


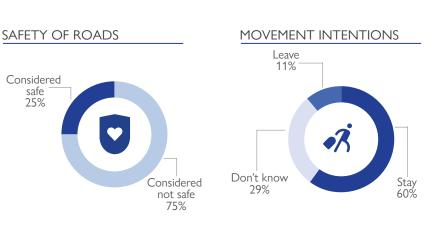




WHERE ARE IDPs LIVING







DISPLACEMENT FLOWS BY DISTRICTS (ARRIVALS) **ORIGIN TRANSIT DESTINATION** From Nangade: 971 Nangade: 741 From Mueda: 188 Mueda: 329 Montepuez: 443 From Montepuez: 153 Montepuez: 287 From Muidumbe: 203 Mueda: 259 Muidumbe: 210 From Palma: 222 Balama: 33 From Cidade De Pemba: 42 lbo: 216 Cidade De Pemba: 41 From Ibo: 110 Metuge: 37 lbo: 114 - From Metuge: 8 Cidade De Pemba: 220 From Cidade de Nampula: 41 From Macomia: 47 Macomia: 31 Chiure: 16 From Ancuabe: 41 Ancuabe: 49 Namuno: 73 From Mecufi: 23 Mecufi: 23 Ancuabe: 21 = - From Meluco: 10 Meluco: 10















ABOUT THE EMERGENCY TRACKING TOOL (ETT)

Due to the volume and fluidity of population movements in Cabo Delgado and Nampula, IOM's Displacement Tracking Matrix (DTM) rolled out its Emergency Tracking Tool (ETT) methodology in key areas presenting rapid and important movements of populations, in order to ensure the tracking of population on the move and to identify areas of displacement and settlements, and support the identification of critical needs. Mapping displacement trends on a weekly basis complements the information obtained through other activities of the DTM data collection in the country.

The objective of the Emergency Tracking Tool (ETT) is to collect information on large and sudden population movements. Findings from the Emergency Tracking tool aim to provide support to the Government and the humanitarian community by disseminating data on IDPs for effective humanitarian response planning amongst affected populations.

Emergency tracking teams and enumerators are deployed to Ancuabe, Namuno, Balama, Chiure, Ibo, Mueda, Nangade, Montepuez, Meluco, Mecufi, and Cidade de Pemba districts to collect data on displacement. movements on a daily basis. Due to recent attacks, the DTM team has temporarily stopped assessments in Macomia, Muidumbe, Palma and Mocimboa da Praia districts.

VULNERABILITIES BY LOCALITY (ARRIVALS)

District	Total Individuals	Unaccompanied/Separated Children	Pregnant Women	Ederly	Person with disability
Ancuabe	21	-	-	4	-
Ntele	21	-	-	4	-
Balama	33	4	-	-	-
Ingonane	8	2	-	-	-
Marimba A	14	2	-	-	-
Ntanta	11	-	-	-	-
Chiure	16	-	1	-	-
Cimento	10	-	-	-	-
Namissiri	6	-	1	-	-
Cidade De Pemba	220	-	2	5	-
Chuíba	61	-	2	1	-
Eduardo Mondlane	92	-	-	-	-
Metula	14	-	-	-	-
Natite	53	-	-	4	-
lbo	216	2	10	10	11
Cimento	3	-	-	-	-
Cumuamba	4	-	-	2	1
Muanacombo	180	-	9	7	10
Rituto	29	2	1	1	-
Metuge	37	-	-	3	1
1 de Maio	16	-	-	1	-
25 de junho	11	-	-	-	1

District	Total Individuals	Unaccompanied/Separated Children	Pregnant Women	Ederly	Person with disability
Ngura	10	-	-	2	-
Montepuez	443	1	2	11	-
Marcune	252	-	2	10	-
Massasse	126	1	-	1	-
Upajo	65	-	-	-	-
Mueda	259	-	4	9	-
Lilondo	71	-	1	3	-
Maimio	30	-	1	-	-
Maputo	27	-	-	-	-
Rovuma	131	-	2	6	-
Namuno	73	-	-	-	-
Bem Vindo	3	-	-	-	-
Cumone C	8	-	-	-	-
Sede	49	-	-	-	-
Vitória	13	-	-	-	-
Nangade	741	-	8	25	2
Chitunda	250	-	4	9	1
Holota	238	-	2	7	1
Ndenganamade	24	-	-	-	-
Ntanga	229	-	2	9	-
Grand Total	2,059	7	27	67	14







