

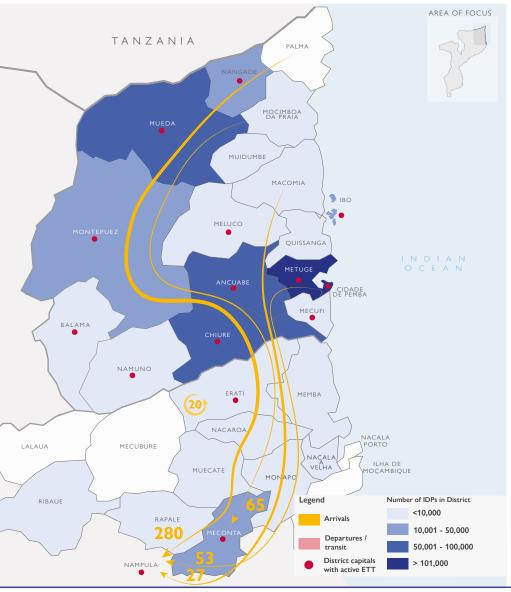
DISPLACEMENT TRACKING MATRIX - Mozambique EMERGENCY TRACKING TOOL (ETT) - Nampula Province



DTM Emergency Tracking Tool (ETT) is deployed to track and provide up-to-date information on sudden displacement and other population movements

ETT Report: No. 115/ 16 - 22 August 2021

During the reporting period (16 to 22 August 2021), a total of 9 movements were recorded - 1 arrival (13 individuals). This arrival was recorded in Erati. 293 of the total number of individuals originated from Palma district. Only four per cent of the population was displaced for the first time, while 96 per cent had been displaced prior to this latest movement.



KEY FIGURES

458

PEOPLE ON THE MOVE DURING THE REPORTING PERIOD

64%

OF THE IDP MOVEMENTS ORIGINATED FROM PALMA

57%

OF THE IDPs REPORTED ARE CHILDREN

100%

OF THE REPORTED

IDPs ARE LIVING WITH

THE HOST COMMUNITY

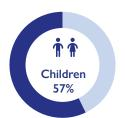
8

PEOPLE WITH
DISABILTIES WERE
REPORTED,
REPRESENTING
THE LARGEST
VULNERABLE GROUP

DEMOGRAPHICS







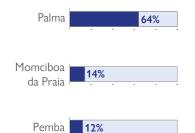
MAIN REPORTED NEEDS



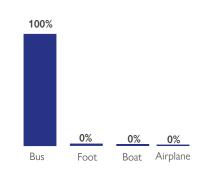




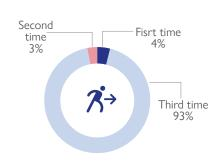
MAIN DISTRICTS OF ORIGIN



MEANS OF DISPLACEMENT



NUMBER OF TIMES IDPS HAVE BEEN DISPLACED







ABOUT THE EMERGENCY TRACKING TOOL (ETT)

Due to the volume and fluidity of population movements in Cabo Delgado, IOM's Displacement Tracking Matrix (DTM) rolled out its Emergency Tracking Tool (ETT) methodology in key areas presenting rapid and important movements of populations, in order to ensure the tracking of population on the move and to identify areas of displacement and settlements, and support the identification of critical needs. Mapping displacement trends on a weekly basis complements the information obtained through other activities of the DTM data collection in the country.

The objective of the Emergency Tracking Tool (ETT) is to collect information on large and sudden population movements. Findings from the Emergency Tracking tool aim to provide support to the Government and the humanitarian community by disseminating data on IDPs for effective humanitarian response planning amongst affected populations.

Emergency tracking teams and enumerators are deployed in the Provinces of Cabo Delgado (Ancuabe, Namuno, Balama, Chiure, Ibo, Mueda, Nangade, Montepuez, Mecufi, and Cidade de Pemba districts) and Nampula (Meconta) to collect data on displacement movements on a daily basis. Due to recent attacks, the DTM team has temporarily stopped assessments in Macomia, Muidumbe, Palma and Mocimboa da Praia districts.

VULNERABILITIES BY LOCALITY

District	Total Individuals	Unaccompanied/ Separated Children	Pregnant Women	Ederly	Person with disability
Cidade De Nampula	425	-	-	8	2
Muahivire	138	-	-	2	-
Muatala	104	-	-	-	-
Murrapania	27	-	-	-	-
Namicopo	78	-	-	1	-
Natiquiri	78	-	-	5	2
Erati	33	-	-	-	-
7 de Abril	33	-	-	-	-
Grand Total	458	-	-	8	2

DISPLACEMENT FLOWS BY DISTRICTS













From Erati: 20