

DISPLACEMENT TRACKING MATRIX - Mozambique EMERGENCY TRACKING TOOL (ETT)

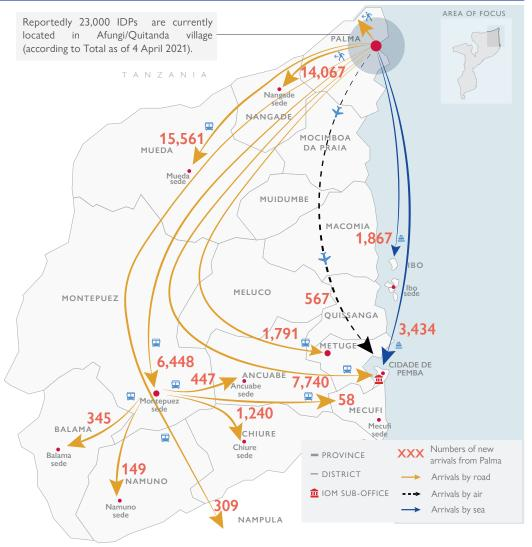
UN MIGRATION

DTM Emergency Tracking Tool (ETT) is deployed to track and provide up-to-date information on sudden displacement and other population movements

ETT Report: No. 85/ 27 March - 19 May 2021 17:00h

Following the recent attacks in Palma Sede, DTM teams in Nangade, Mueda, Montepuez, Mecufi, Ibo and Pemba districts continue to register significant rise in IDP arrivals since 27 March. On the 19th of May 2021, an estimated number of 1,375 IDPs were registered in the receiving districts bringing the total number of IDPs to **54,023** people who have been displaced from Palma. IDPs continue to arrive in Nangade on foot and by bus from Nangade to Mueda, Montepuez, and Pemba.

For live update, click here



KEY FIGURES

54,023

PEOPLE ON THE MOVE DURING THE REPORTING PERIOD

43%

OF THE IDPs REPORTED ARE CHILDREN

660

UNACCOMPANIED/ SEPARATED CHILDREN

83%

OF THE REPORTED

IDPs ARE LIVING

WITHIN HOST

COMMUNITIES

1,741

ELDERLY WERE REPORTED, REPRESENTING THE LARGEST VULNERABLE GROUP

DEMOGRAPHICS







PALMA CRISIS

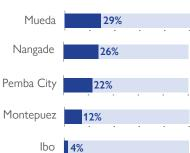
MAIN REPORTED NEEDS



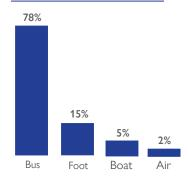




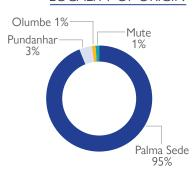
MAIN ARRIVAL DISTRICTS



MEANS OF DISPLACEMENT



LOCALITY OF ORIGIN







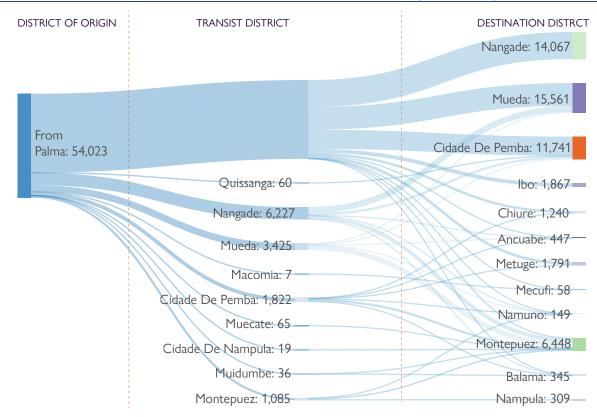
ABOUT THE EMERGENCY TRACKING TOOL

The objective of the Emergency Tracking Tool (ETT) is to collect information on large and sudden population movements, and to provide support to the Government and th humanitarian community by disseminating data on IDPs for ensuring effective humanitarian response to the affected population. Emergency tracking teams and enumerators are deployed to Cidade de Pemba, Mueda, Meluco, Nangade, Montepuez, Ancuabe, Namuno, Balama, Chiure, Ibo, Metuge and Mecufi districts to collect data on displacement movements on a daily basis.

VULNERABILITY BY POSTO OF ARRIVAL

District	Posto	Unaccompanied /Separated Children	Pregnant Women	Ederly	Person w/ disability
Ancuabe	Ancuabe	-	1	6	1
Ancuabe	Mesa	1	1	1	- !
Ancuabe	Metoro	-	-	-	-
Balama	Balama	19	20	10	3
Chiure	Chiure	18	29	59	9
Cidade De Pemba	Cidade De Pemba	44	74	333	16
Ibo	Ibo	55	28	114	8
Mecufi	Mecufi	-	-	-	- !
Mecufi	Murrebue	-	1	-	-
Metuge	Metuge	18	16	38	18
Montepuez	Mapupulo	31	24	122	10
Montepuez	Montepuez	62	53	296	26
Montepuez	Namanhumbir	1	-	-	-
Mueda	Mueda	37	238	286	31
Mueda	Negomano	8	14	16	-
Nampula	Cidade De Nampula	-	-	-	- !
Namuno	Namuno	-	4	-	3
Nangade	Nangade	366	263	460	106
Grand Total		660	766	1,741	231

DISPLACEMENT FLOWS BY DISTRICTS (ARRIVALS)



DEMOGRAPHIC EVOLUTION PER DAY



2021-03-25 2021-04-01 2021-04-07 2021-04-13 2021-04-19 2021-04-25 2021-05-01 2021-05-07 2021-05-13 2021-05-19









Website: https://displacement.iom.int/mozambique

Feedback: DTMMozambique@iom.int

@IOM Mozambique

