

DISPLACEMENT TRACKING MATRIX (DTM) LIPTAKO GOURMA CRISIS – MONTHLY DASHBOARD #I

Context: The Liptako Gourma region, which borders Burkina Faso, Mali and Niger, is affected by a complex crisis involving growing competition over dwindling resources; climatic variability; demographic pressure; high levels of poverty; disaffection and a lack of livelihood opportunities; communal tensions; the absence of state institutions and basic services; and violence related to

organized Non-State crime Armed Groups. and The crisis has led to the death of an estimated 3,334 people and triggered significant displacement of populations in the three affected countries. As of 15 January 2020, 912,344 individuals have been displaced, including 816,070 Internally Displaced Persons (89% of the displaced population) and 96,274 Refugees

(11% of the displaced population). 63 per cent of the affected population (representing 571,775 individuals) were located in Burkina Faso, while 22 per cent resided in Mali (204,015 individuals) and 15 per cent in Niger (136,554 individuals).

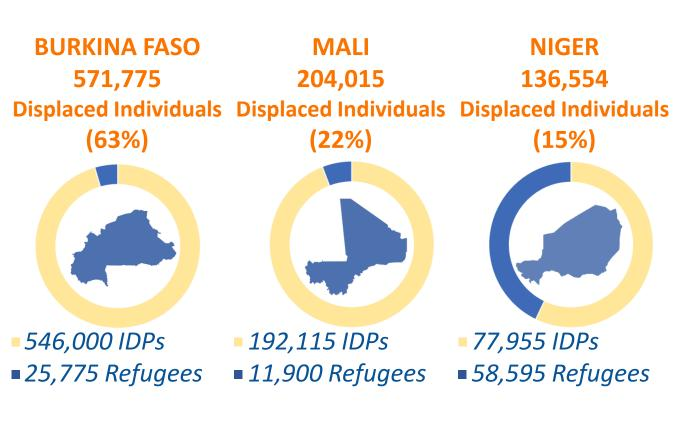
NB: Displacements may also be linked to the crisis affecting Northern Mali since 2012.



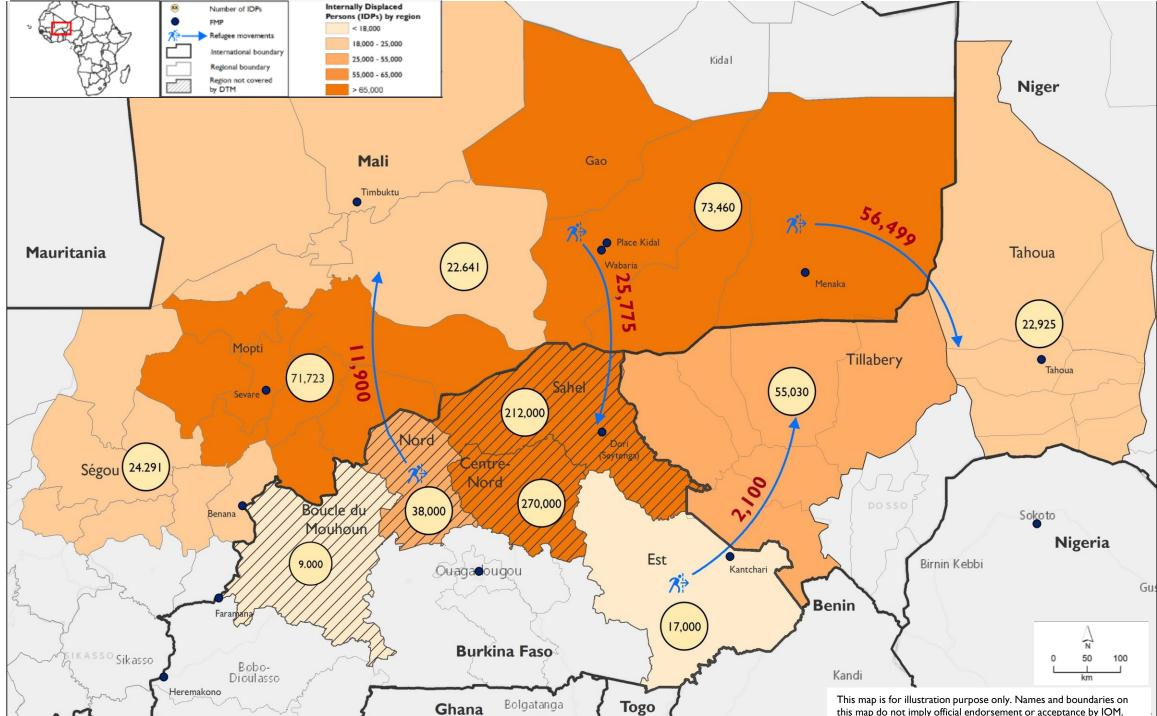




96,270 **Refugees** (11%)



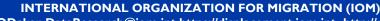
Sources: ACLED (Oct 2019), ACAPS (Nov 2019) DTM Mali, Commission de mouvements de populations (CMP) (Dec 2019), UNHCR Mali (31 Dec 2019), DREC/M-R Niger (31 Aug 2019), UNHCR Niger (31 Aug 2019), CONASUR Burkina Faso/OCHA (9 Dec 2019), UNHCR Burkina Faso (30 Nov 2019).













this map do not imply official endorsement or acceptance by IOM.