

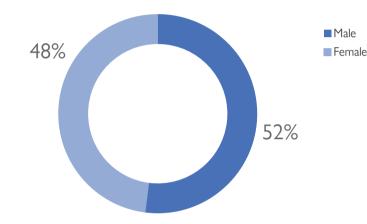
OVERVIEW

The lingering conflict in Nigeria's North East Zone has been the major cause of widespread population displacement. Over 2 million persons have been forced to leave their areas of residence in search of safety and security in neighbouring wards and LGAs.

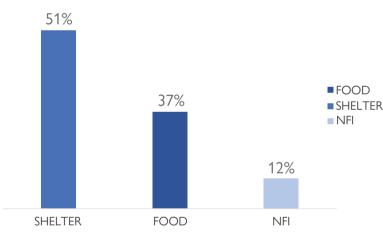
Since the beginning of March, repeated attacks by Non-State Armed Groups (NSAG) have been reported in Dikwa LGA. Following these attacks, numerous displacements have occurred and continue to occur until today. Flow monitoring assessments have been conducted by IOM DTM field staff with the purpose of informing the humanitarian community and government partners about forced population movements, and enabling targeted response. DTM enumerators were deployed in the transit point Dikwa Motor Park in the ward Dusuman in Jere LGA. IDPs passing through the transit point were asked about their intended destinations and most needed assistance. Since the beginning of May, it was noted that numerous households have started to return to their locations of origin. These return movements were also captured at Dikwa Motor Park in the ward Dusuman and are presented on the map and graphic below.

As a result of the attacks between 26 June and 2 July 2021, a total of 1,319 individuals were displaced from Dikwa LGA towards the LGAs Jere and Maiduguri Metropolitan Council. They arrived at Dikwa Motor Park from various camps and communities in Dikwa LGA. As presented on the map below, their intended destinations were locations in the LGAs Jere and Maiduguri Metropolitan Council in Borno State. Since the first attack in Dikwa on 1 March 2021, a total of 24,143 IDPs have been recorded by DTM in Dikwa Motor Park. They were displaced from Dikwa LGA and en route to destinations in the LGAs Jere and Maiduguri Metropolitan Council in Borno State. Additionally, since 1 May 2021, a total of 11,049 returnees have been recorded by DTM in the same transit point. They are returning from locations in the LGA Maiduguri Metropolitan Council towards Dikwa LGA.

GENDER OF IDPs RECORDED BETWEEN 26 JUNE AND 2 JULY (FIG. 1)

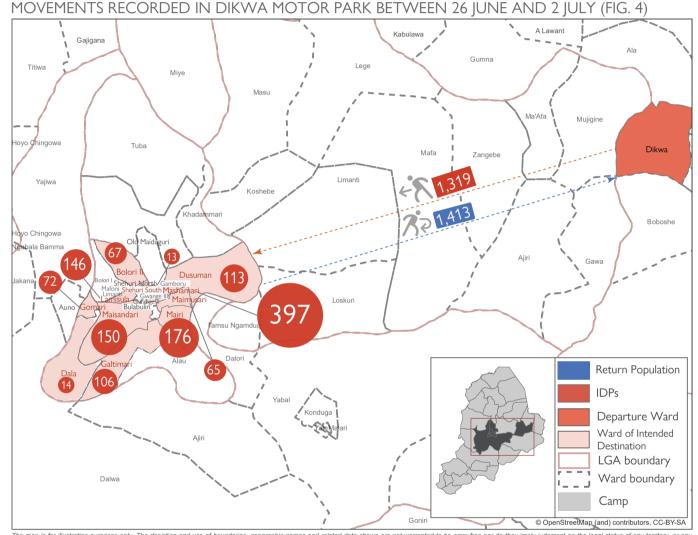


IDPs MOST NEEDED ASSISTANCE OF IDPs RECORDED BETWEEN 26 JUNE AND 2 JULY (FIG. 2)



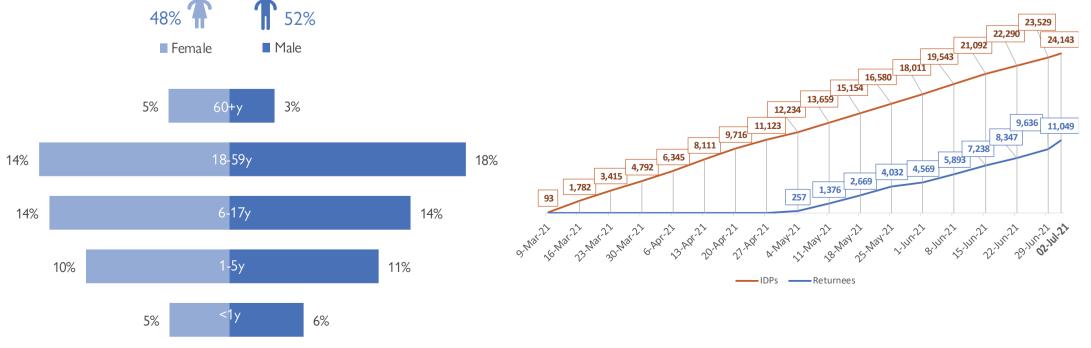
AGE CLASSIFICATION OF IDPs RECORDED

BETWEEN 26 JUNE AND 2 JULY (FIG. 3)



The map is for illustration purposes only. The depiction and use of boundaries, geographic names and related data shown are not warranted to be error free nor do they imply judgment on the legal status of any territory, endorsement or acceptance of such boundaries by IOM.

TOTAL NUMBER OF IDPs & RETURNEES RECORDED AT DIKWA MOTOR PARK SINCE 1 MARCH (FIG. 5)



"When quoting, paraphrasing, or in any other way using the information mentioned in this report, the source needs to be stated appropriately as follows: "Source: Displacement Tracking Matrix (DTM) of the International Organization for Migration (IOM), July 2021.""

For more information or to report an alert, please contact: Henry Kwenin, DTM Project Coordinator: hkwenin@iom.int | +234 903 8852 524 https://displacement.iom.int/nigeria; https://dtm.iom.int/nigeria



MOVEMENT DETAILS PER LOCATION OF ARRIVAL OF IDPs BETWEEN 26 JUNE AND 2 JULY

LGA OF	WARD OF			Number of	Number of
ARRIVAL	ARRIVAL	LOCATION	Location Status	Households	Individuals
Jere	Bale Galtimari	Fori	Host Community	11	60
		Jiddari Polo	Host Community	4	27
		Jiddari	Host Community	4	19
	Dusuman	Muna	Host Community	17	79
		Muna Asheri	Host Community	7	34
	Maimusari	Gwozari	Host Community	5	26
		Zannari	Host Community	8	39
	Mairi	Gwozari	Host Community	9	44
		Layin Bola	Host Community	10	54
		Mairi	Host Community	16	78
	Mashamari	Goni kachallari	Host Community	17	76
		London Ciki	Host Community	8	43
		Mashamari	Host Community	19	97
		Sinmari	Host Community	21	114
		Kwannan Yobe	Host Community	7	36
		Dikwa Lowcost	Host Community	6	31
	Gomari	Ajilari	Host Community	4	19
		Bulunkutu	Host Community	5	24
		Gomari	Host Community	5	29
	Dalanti	Dala Lawanti	Host Community	3	14
	Bolori II	Umarari	Host Community	7	34
		Jajeri	Host Community	7	33
	Lamisula	Lamisula	Host Community	4	19
		Limanti	Host Community	7	36
		Lawan Bukar	Host Community	5	24
		Bayan Quarters	Host Community	14	67
	Maisandari	Bulumkutu Tsallake	Host Community	8	42
		Kululuri	Host Community	7	34
		Kusheri	Host Community	6	31
		Moduganari	Host Community	7	34
		Pompomari Bypass	Host Community	2	9
	Shehuri South	Talbari	Host Community	3	13
				263	1319

SECTORIAL INFORMATION ON LOCATION OF ORIGIN - DIKWA

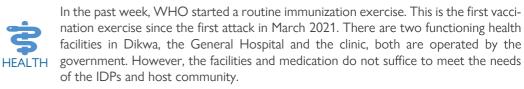


L

WASH

SAFETY AND SECURITY

There is still need for shelter support as shelter issues continue to persist across most camps in Dikwa LGA. It has been observed that most of the old shelters are completely destroyed by windstorms, rainfall and fire outbreaks while others are partially damaged because of termites and worn-out tarpaulins.



IOM WASH volunteers continued COVID-19 sensitization and hygiene promotion campaigns in various camps. In the past week, the hygiene promotion included a cholera prevention campaign in case an outbreak should occur. On a weekly basis, the environmental and sanitation situation is assessed by the IOM WASH volunteers.

There were no security issues reported in the past week.

SUPPORTING PARTNERS CURRENTLY PRESENT IN DIKWA



"When quoting, paraphrasing, or in any other way using the information mentioned in this report, the source needs to be stated appropriately as follows: "Source: Displacement Tracking Matrix (DTM) of the International Organization for Migration (IOM), July 2021.""

For more information or to report an alert, please contact: Henry Kwenin, DTM Project Coordinator: hkwenin@iom.int | +234 903 8852 524 https://displacement.iom.int/nigeria ; https://dtm.iom.int/nigeria



