

DISPLACEMENT TRACKING MATRIX - Nigeria

EMERGENCY TRACKING TOOL (ETT



DTM Emergency Tracking Tool (ETT) is deployed to track and provide up-to-date information on sudden displacement and other population movements

ETT Report: No. 69 | 30 May - 5 June 2018

SUMMARY OF MOVEMENTS

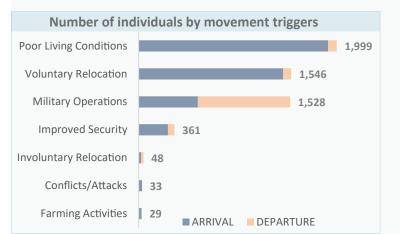
Total

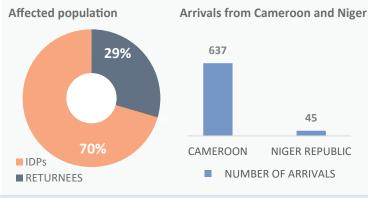
Arrivals: 4,344 individuals

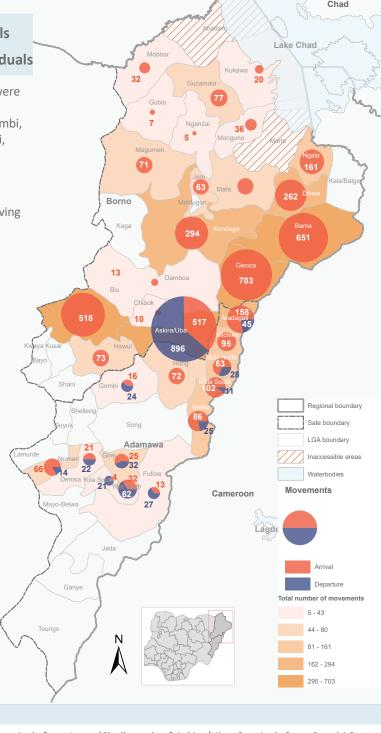
Departures: 1,200 individuals

Within the period of 30 May – 5 June 2018, a total of 5,544 movements were recorded, including 4,344 arrivals and 1,200 departures at locations in Askira/Uba, Bama, Biu, Chibok, Damboa, Demsa, Dikwa, Fufore, Girei, Gombi, Gubio, Guzamala, Gwoza, Hawul, Hong, Jere, Konduga, Kukawa, Madagali, Mafa, Magumeri, Maiha, Michika, Mobbar, Monguno, Mubi-North, Mubi-South, Ngala, Nganzai, Numan, Yola-North and Yola-South Local Government Areas (LGAs) of Adamawa and Borno States.

Assessments identified the following main triggers of movements: poor living conditions (36%), voluntary relocation (28%), military operations (28%), improved security (7%) and ongoing conflict (1%).







Summary of major movements

Askira/Uba: 517 arrivals were recorded at Askira/Uba LGA. These include 325 arrivals from Lassa/Chull wards of Askira/Uba, 6 arrivals from Bauchi State, 177 arrivals from Biu LGA and 9 arrivals from Gwoza LGA. The main movement triggers include poor living conditions and improved security. Further reports indicates an attempted return of IDPs in Mussa and Lassa wards of Askira/Uba to their ward of origin (Huyim/Dille ward) in order to engage in farming activities, a trend that has been ongoing since May 2018, however on 1 June 2018, the Nigerian Military declared that the location remains unsafe for civilian population, thereby instructing all the IDPs to move back to Mussa/Lassa wards. An estimated 896 individuals have been observed departing Huyim/Dille ward for Mussa ward between 2 and 5 June 2018.

Gwoza: 703 arrivals were recorded in Gwoza LGA. These include 481 arrivals at the Transit Camp in Pulka from Cameroon (355 individuals) and other surrounding locations in Gwoza (126 individuals); 195 arrivals at Hausari/Gadamayo ward; and 27 arrivals at Bulabulin/Gwoza Wakane ward. The main trigger of these movements was poor living conditions.

Bama: 651 arrivals were recorded in Bama LGA. These include 350 arrivals at GSSSS Camp from Abbaram/Bomari axis, due to military operations in the area; and 301 arrivals at Banki Camp from Cameroon (189 individuals) and Gulumba ward of Bama (112 individuals). The main movement triggers include military operations and voluntary relocation.

Biu: 518 individuals arrived at Biu LGA from Damboa LGA (416 individuals) and Gur ward of Biu LGA (102 individuals). These movements were voluntary.











Table 1. Details of movements by locations of assessment and locations of arrival/departure - only movements with more than 25 persons are listed below

Tracking location		Arriving from/Departing to		Movement Details	
LGA	Ward	LGA	Ward	Arrival	Departure
GWOZA	BULABULIN/GWOZA WAKANE	JERE	BALEGALTIMARI	27	0
	HAUSARI/GADAMAYO	JERE	MAIRI	151	0
		MAIDUGURI	HAUSARI/ZANGO	41	0
	PULKA	MARWA (CAMEROON)	KIRAWA	91	0
		ZAMGA (CAMEROON)	ASHEGASHIYA	44	0
	PULKA/BOKKO	GWOZA	DURE	78	0
			NGOSHE	36	0
		MARWA (CAMEROON)	KIRAWA	220	0
BAMA	BUDUWA	BAMA	WALESA, KOTE AND KUMSHE	31	0
		MARWA (CAMEROON)	KOLOFATA	189	0
	BUDUWA BULACHIRABE	BAMA	GULUMBA	51	0
	BUDUWA/BULACHIRABE	BAMA	GULUMBA	30	0
	SHEHURI/HAUSARI	BAMA	ABBARAM	241	0
			BOMARI	48	0
			SOYE	44	0
BIU	DONCHIBA	DAMBOA	ALLAWA	83	0
	MIRINGA	DAMBOA	AJIGIN	188	0
	YAWI	DAMBOA	WAWA KOREDE	81	0
	ZARA WIYAKU	BIU	GUR	102	0
		DAMBOA	AJIGIN	64	0
ASKIRA/UBA	KOPA/MULTHAFU	ASKIRA/UBA	LASSA	274	0
	NGULDE	BIU	DUGJA	177	0
	UBA	ASKIRA/UBA	LASSA	29	0
KONDUGA	AUNO	BAMA	SHEHURI/HAUSARI	52	0
		NGALA	GAMBORU C	172	0
	GUBIO IDP CAMP	GWOZA	ASHIGASHIYA	47	0
DIKWA	DIKWA CENTRAL	BAMA	WARSHELE	56	0
		DIKWA	BOBOSHE	47	0
		NGALA	WARSALE	100	0
			WARSHELE	28	0
MADAGALI	GULAK	MADAGALI	GULAK	28	0
	MADAGALI	GWOZA	BULABULIN/ WAKANE	100	0
		MUBI SOUTH	GUDE	0	35
NGALA	NGALA	MARTE	CHIKONGUDU	33	0
		MARWA (CAMEROON)	WAZA	31	0
		NGALA	WULGO	29	0
GUZAMALA	MAIRARI	GUZAMALA	KINGARWA	77	0
MUBI SOUTH	GUDE	GWOZA	BULABULIN/ WAKANE	37	
		MADAGALI	MADAGALI	35	0
MAFA	MAFA	MAFA	GAWA	63	0
JERE	DUSUMAN	BAMA	ZANGERI	40	
MAIHA	BELEL	MARWA (CAMEROON)	MAKARI	27	
MOBBAR	DAMASAK CENTRAL	DIFFA (NIGER)	SHETTIMARI	28	
MONGUNO	MONGUNO	MARTE	NGLEIWA	36	0

The depiction and use of boundaries, geographic names, and related data shown on maps and included in this report are not warranted to be error free nor do they imply judgment on the legal status of any territory, or any endorsement or acceptance of such boundaries by IOM.

For more information or to report an alert, please contact:

Henry Kwenin, DTM Project Coordinator: hkwenin@iom.int | +234 9038852524 Fouad Diab, Emergency Coordinator: fdiab@iom.int | +234 9075070001 DTM information products: http://nigeria.iom.int/dtm









