

DISPLACEMENT TRACKING MATRIX - Nigeria

EMERGENCY TRACKING TOOL (ETT)

DTM Emergency Tracking Tool (ETT) is deployed to track and provide up-to-date information on sudden displacement and other population movements

ETT Report: No. 174 | 1 - 7 June 2020

Arrivals:
1,600 individuals

Departures:
534 individuals

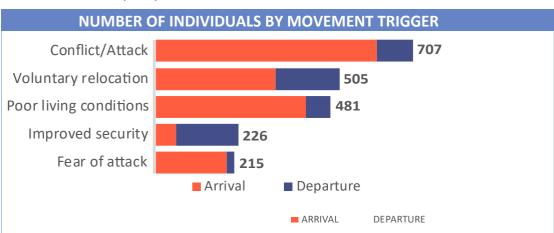
NEW ARRIVAL SCREENING BY NUTRITION PARTNERS

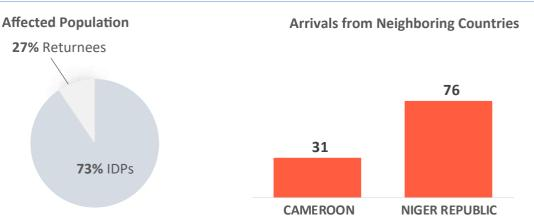


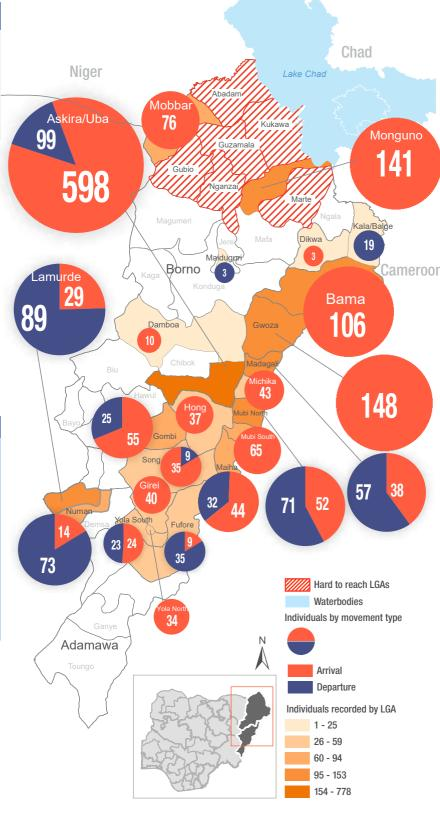
A total of 2,134 movements were recorded, comprising 1,600 arrivals and 534 departures, between 1 and 7 June 2020. Arrivals were recorded at locations in Askira/Uba, Bama, Damboa, Dikwa, Gwoza, Mobbar, and Monguno Local Government Areas (LGAs) of the most-affected Nigerian State of Borno. Arrivals were also recorded in Fufore, Girei, Gombi, Hong, Lamurde, Madagali, Maiha, Michika, Mubi North, Mubi South, Numan, Song, Yola North and Yola South LGAs of the state of Adamawa.

Departures were recorded in Askira/Uba, Kala Balge and Maiduguri Metropolitan Council LGAs of Borno; Fufore, Gombi, Lamurde, Madagali, Maiha, Mubi North, Numan, Song and Yola South LGAs of Adamawa.

ETT assessments identified the following movement triggers: conflict/attack (33%), voluntary relocation (24%) poor living conditions (22%), improved security (11%) and fear of attack (10%).







* Movements in Kala/Balge were captured by ETT outreach staff in the LGA

SUMMARY OF MAJOR MOVEMENTS

Askira/Uba: 598 arrivals and 99 departures were recorded in Askira/Uba LGA of Borno state. The arrivals included 468 from Wamdeo/Giwi and 122 from Chul/Rumirgo wards in Askira/Uba LGA of Borno state and 8 from K/Wurogayndi ward in Madagali LGA of Adamawa state. The departures included 72 from Sorau A ward in Maiha LGA and 27 from Lamorde ward in Mubi South LGA of Adamawa state. 81 per cent of the movements recorded were as a result of conflict/attack, 18 per cent from fear of attack and 1 per cent due to poor living conditions.

Gwoza: 148 arrivals were recorded in Gwoza LGA of Borno state. The arrivals included 66 from Bama, 37 from Konduga, 19 from Mafa and 4 from Maiduguri Metropolitan Counsil LGAs in Borno state. 22 arrivals were also recorded from Numan, Michika and Madagali LGAs in Adamawa state. 88 per cent of the movements were due to poor living conditions, 9 per cent improved security and 3 per cent voluntary relocations.

Monguno: 141 arrivals were recorded in Monguno LGA of Borno. The arrivals included 129 from Kukawa LGA and 12 from Guzamala LGAs of Borno state. 80 per cent of movements recorded were as a result of conflict/attack and 20 per cent poor living conditions.

Mubi North: 52 arrivals and 71 departures were recorded in Mubi North LGA of Adamawa state. The arrivals included 35 from Askira/Uba LGA in Borno state and 17 from Mubi South LGA in Adamawa state. The 71 departures were recorded from Maiha, Mubi South and Hong. 72 per cent of the movements recorded were due to voluntary relocation and 28 per cent triggered by fear of attack.

NEW ARRIVAL MALNUTRITION SCREENING SUMMARY (CHILDREN 6-59 MONTHS)

An exhaustive nutrition screening using mid upper arm circumference (MUAC) and Oedema for acute malnutrition was conducted by Sector partners for 78 children of 6-59 months. Of the 78 children screened, the MUAC reading was 1 child was in the Red category, 4 were in the Yellow category and 73 were measured in the Green category. No case of Oedema was reported in the 3 LGAs that reported.

The results also include 28 children from neighboring countries (7 in Bama, 2 in Gwoza and 19 in Mobbar); of all 28 children measured, no child was in the Red category with 25 in the Green category and the remaining 3 in the Yellow category. All children found with acute malnutrition have been admitted for treatment. Please note, the data presented are not surveillance results and should be interpreted with caution.

LGA	MUAC Categories								
	Green (>12.5cm)		Yellow (1: 12.50		Red (<11.5cm)		Total		
	Inaccessible	Accessible	Inaccessible	Accessible	Inaccessible	Accessible			
Bama	16	11	0	0	1	0	28		
Gwoza	1	29	1	0	0	0	31		
Mobbar	0	16	0	3	0	0	19		
Total	17	56	1	3	1	0	78		

Nourished Moderate Acute Severe Acute Malnutrition (MAM) (SAM)

Please note, the data presented are not surveillance results and should be interpreted with caution.

Table 1. Details of movements by locations of assessment and locations of arrival / departure - only movements with at least 18 persons are listed below

Tracking location			Movement location			A DDIV/AI	DEDARTUR	CDAND TOTAL
STATE	LGA	WARD	STATE	LGA	WARD	AKKIVAL	DEPARTURE	EGRAND TOTAL
ADAMAWA	FUFORE	PARIYA	ADAMAWA	GOMBI	GOMBI NORTH	-	25	25
	GOMBI	BOGA	BORNO	BIU	DUGJA	30	-	30
	GOMBI	GUYAKU	ADAMAWA	JADA	LEKO	-	18	18
	HONG	GARAHA	ADAMAWA	MAIHA	MAIHA GARI	24	-	24
	MADAGALI	GULAK	ADAMAWA	SONG	SONG WAJE	-	20	20
		DUHU/SHUWA		MADAGALI	HYAMBULA	38	-	38
		MADAGALI			WAGGA	-	29	29
	MAIHA	SARAU A	ADAMAWA	MUBI NORTH	BETSO	19	-	19
	MUBI NORTH	YELWA	BORNO	ASKIRA/UBA	CHUL/RUMIRGO	35	-	35
		BETSO		MAIHA	SORAU A	-	19	19
		DIGIL	ADAMAWA			-	22	22
		LOKUWA		MUBI SOUTH	GUDE	-	18	18
	MUDICOUTU	LAMORDE	BORNO	ASKIRA/UBA	WAMDEO/GIWI	27	-	27
	MUBI SOUTH	GUDE	ADAMAWA	MUBI NORTH	LOKUWA	18	-	18
	NUMAN	IMBURU	ADAMAWA	LAMURDE	WADUKU	-	34	34
					LAFIYA	-	21	21
		NUMAN II		NUMAN	BOLKI	-	18	18
	GIREI	GIREI I	ADAMAWA	FUFORE	PARIYA	18	-	18
	02.			HONG	HILDI	22	-	22
	LAMURDE	LAFIYA	ADAMAWA	LAMURDE	WADUKU	-	68	68
				GUYUK	DUMNA	29		29
		LAMURDE	ADAMAWA	LAMURDE	WADUKU	-		21
	ASKIRA/UBA	CHUL/RUMIRGO		ASKIRA/UBA	WAMDEO/GIWI	184	-	184
		MUSSA	BORNO		CHUL/RUMIRGO	30	-	30
		UBA				92	-	92
		WAMDEO/GIWI	ADAMAWA	MAIHA	SORAU A	-	72	72
				MUBI SOUTH		-	27	27
					WAMDEO/GIWI	125	-	125
BORNO		ASKIRA EAST				35	-	35
		HUSARA/TAMPUL	BORNO			83	-	83
		UDA/UVU				41	-	41
	GWOZA	PULKA/BOKKO	BORNO	BAMA	DIPCHARI/JERE/DAR-JAMAL/KOTEMBE	45	-	45
				KONDUGA	AUNO / CHABBOL	37		37
		GWOZA WAKANE / BULABULIN		MAFA	TAMSU NGAMDUA	19		19
	MOBBAR	DAMASAK	NIGER REPUBLIC	DIFFA	GAMAMARI	76		76
	BAMA	SHEHURI / HAUSARI / MAIRI	BORNO	BAMA	BUDUWA / BULA CHIRABE			
					,	19		19
	VALA B				DIPCHARI/JERE/DAR-JAMAL/KOTEMBE	41		41
	KALA BALGE	RANN "A"	BORNO	NGALA	NGALA WARD	-		19
	MONGUNO	MONGUNO	BORNO	KUKAWA	ALAGARNO	105		105
					KEKENO	24	-	24

The depiction and use of boundaries, geographic names, and related data shown on maps and included in this report are not warranted to be error free nor do they imply judgment on the legal status of any territory, or any endorsement or acceptance of such boundaries by **IOM**.

When quoting, paraphrasing or in anyway using the information mentioned in this report, the source needs to be stated appropriately as follows: "Source: International Organization for Migration [month, year], Displacement Tracking Matrix (DTM)".

* MUAC data is provided by UNICEF

For more information or to report an alert, please contact:

Henry Kwenin, DTM Project Coordinator: hkwenin@iom.int | +234 903 8852 524

Dave Bercasio, Emergency Coordinator: dbercasio@iom.int | +234 907 5070 001

DTM information products: http://dtm.iom.int/nigeria











