

DISPLACEMENT TRACKING MATRIX - Nigeria

EMERGENCY TRACKING TOOL (ETT)

DTM Emergency Tracking Tool (ETT) is deployed to track and provide up-to-date information on sudden displacement and other population movements

ETT Report: No. 155 | 20 - 26 January 2020

Arrivals:
2,396 individuals
Departures:

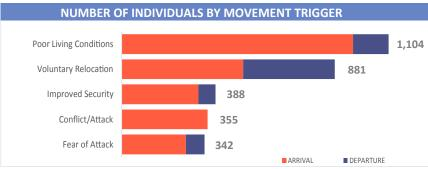
674 individuals

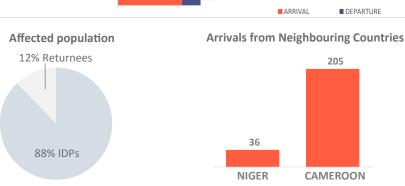
228 Children (6-59 months) screened for malnutrition
MUAC category of screened children
Green: 213 Yellow: 8 Red: 7

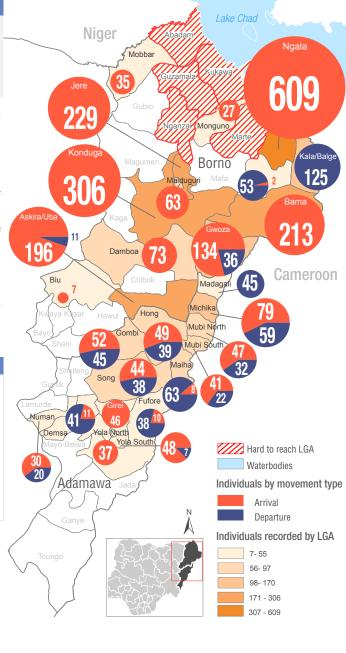
From 20 – 26 January 2020, a total of 3,070 movements were recorded, composed of 2,396 arrivals and 674 departures. Arrivals were recorded at locations in Maiduguri Metropolitan Council, Askira/Uba, Bama, Biu, Damboa, Dikwa, Gwoza, Jere, Konduga, Mobbar and Ngala Local Government Areas (LGAs) of Borno State. Arrivals were also recorded in Demsa, Fufore, Girei, Gombi, Hong, Maiha, Michika, Mubi North, Mubi South, Numan, Song, Yola North and Yola South LGAs of Adamawa State.

Departures were recorded in Askira/Uba, Dikwa, Gwoza and Kala/Balge LGAs of Borno State. Departures were also recorded in Demsa, Fufore, Gombi, Hong, Madagali, Maiha, Michika, Mubi North, Mubi South, Numan, Song and Yola South LGAs of Adamawa State.

ETT assessments identified the following movement triggers: poor living conditions (36%), voluntary relocation (29%), improved security (13%), conflict/attack (11%) and fear of attack (11%).







* Movements in Kala/Balge were captured by ETT outreach staff in the LGA

SUMMARY OF MAJOR MOVEMENTS

Ngala: 609 arrivals were recorded in Ngala LGA of Borno State. The arrivals include 609 from Rann "A" ward. The arrivals were all due to poor living conditions.

Konduga: 306 arrivals were recorded in Konduga LGA of Borno State. The arrivals include 305 from Auno/Chabbol ward and were tracked in Dalori/Wanori ward and one from Diffa of Republic of Niger. 99.7% of the new arrivals reported to have relocated due to the ongoing conflict/attack while 0.3% relocated voluntarily.

Jere: 229 arrivals were recorded in Jere LGA of Borno State. The arrivals include 27 from Addamari/Ngudua ward and were tracked in Old Maiduguri ward. Other arrivals include 114 from Monguno ward of Monguno LGA and 88 from Gaji Ganna ward of Magumeri LGA. The arrivals were all due to fear of attack.

Bama: 213 arrivals were recorded in Bama LGA of Borno State. The arrivals include 15 from Abbaram ward and were tracked in Shehuri/Hausari/Mairi ward. Other arrivals include 159 from Mora of Cameroon and 39 from Dikwa Central ward of Dikwa LGA. 93% of the new arrivals reported to have relocated voluntarily while 7% were reportedly due to poor living conditions.

IOM's Emergency Tracking Tool (ETT) is deployed in Nigeria's northeastern states. Only Local Government Areas (LGAs) in which the IDP population changed since the latest DTM round of assessments are represented in this report. The data has been collected by DTM staff deployed at the locations listed and cross-checked with the partners present on the ground.

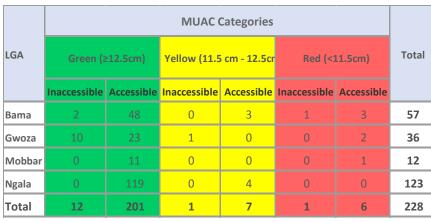
NEW ARRIVAL MALNUTRITION SCREENING SUMMARY (CHILDREN 6-59 MONTHS)

An exhaustive nutrition screening using monitoring of symptoms of acute malnutrition mid upper arm circumference (MUAC) and Oedema was conducted by Nutrition Sector partners for 228 children of 6-59 months. Of the 228 children screened, the MUAC reading was: 7 children (1 from Inaccessible and 6 from an accessible area) in the Red category, 8 in the Yellow category and 213 measured in the Green category. No cases of Oedema were reported in the 4 LGAs that reports were received from.

The results also include 106 children from neighbouring Cameroon and Republic of Niger. Of these arrivals, 38 children moved to Bama, 2 to Gwoza, 12 to Mobbar and 54 to Ngala); 3 of the 106 arrivals were screened into the red category, 100 into the green category and 3 in the yellow category.

All children found with acute malnutrition have been admitted for treatment.

Please note, the data presented are not surveillance results and should be interpreted with caution.



Moderate Acute Severe Acute Malnutrition Nourished Malnutrition (MAM)

Table 1. Details of movements by locations of assessment and locations of arrival / departure - only movements with at least 20 persons are listed below

Tracking Location				Movement Location					
STATE	LGA	WARD	STATE2	LGA2	WARD2	ARRIVAL	DEPARTURE	Grand Total	
ADAMAWA	FUFORE	PARIYA	ADAMAWA	GOMBI	TAWA	-	22	22	
	GIREI	DAMARE	ADAMAWA	GIREI	MODIRE/VINIKILANG	20	-	20	
	GOMBI	BOGA/DINGI	ADAMAWA	MICHIKA	TUMBARA/NGABILI	-	36	36	
	GOIVIBI	TAWA		FUFORE	PARIYA	22	-	22	
	HONG	BANSHIKA	ADAMAWA	SONG	SONG WAJE	17	-	17	
		GARAHA		HONG	HONG	-	22	22	
		HONG			BANSHIKA	-	17	17	
		UBA			GARAHA	21	-	21	
	MADAGALI	KIRCHINGA/WURO NGAYANDI	ADAMAWA	MUBI NORTH	KOLERE	-	36	36	
	MAIHA	HUMBUTUDI	ADAMAWA	HONG	HUSHERE ZUM	-	18	18	
	MICHIKA	MICHIKA II	GOMBE	AKKO	GONA	-	25	25	
		MODA/DLAKA/GHENJUWA	ADAMAWA	SONG	SONG WAJE	43	-	43	
		TUMBARA/NGABILI		GOMBI	BOGA/DINGAI	36	-	36	
	MUBI NORTH	KOLERE	ADAMAWA	MADAGALI	KIRCHINGA/WURO NGAYANDI	36	-	36	
	MUBI SOUTH	GUDE	BORNO	BAMA	BAMA	21	-	21	
	SONG	SONG GARI	ADAMAWA	NUMAN	NUMANI	17	-	17	
				SONG	DRIMA	-	38	38	
BORNO	ASKIRA/UBA	ASKIRA EAST	BORNO	ASKIRA/UBA	ZADAWA	159	-	159	
	BAMA	BUDUWA / BULA CHIRABE	CAMEROON	MAYO-SAVA	MORA	30	-	30	
		SHEHURI / HAUSARI / MAIRI	BORNO	DIKWA	DIKWA CENTRAL	39	-	39	
			CAMEROON	MAYO-SAVA	MORA	129	-	129	
	DAMBOA	DAMBOA CENTRAL	BORNO	DAMBOA	AZUR/ MULTE/ FOR FOR	73	-	73	
	DIKWA	DIKWA CENTRAL	BORNO	NGALA	NGALA	-	53	53	
	GWOZA	GWOZA WAKANE/BULABULIN	ADAMAWA	FUFORE	DAWARE	21	-	21	
		PULKA/BOKKO	ADAMAWA	YOLA SOUTH	WURALADE	54	-	54	
			BORNO	BAMA	SHEHURI / HAUSARI / MAIRI	-	36	36	
			CAMEROON	MAYO-SAVA	MORA	19	-	19	
	JERE	OLD MAIDUGURI	BORNO	JERE	ADDAMARI/NGUDUA	27	-	27	
				MAGUMERI	GAJI GANNA	88	-	88	
				MONGUNO	MONGUNO	114	-	114	
	KALA/BALGE	RANN "A"	BORNO	NGALA	NGALA	-	125	125	
	KONDUGA	DALORI/WANORI	BORNO	KONDUGA	AUNO / CHABBOL	305	-	305	
	MAIDUGURI M. C.	BOLORI II	BORNO	KONDUGA	AUNO / CHABBOL	19	-	19	
				NGANZAI	GAJIRAM	21	-	21	
		MAISANDARI	CAMEROON	MAYO-TSANAGA	MINAWAO	23	-	23	
	MOBBAR	DAMASAK CENTRAL	REPUBLIC OF NIGER	DIFFA	CHETIMARI	35	-	35	
	MONGUNO	MONGUNO	BORNO	JERE	BALE GALTIMARI	25	-	25	
	NGALA	NGALA	BORNO	KALA/BALGE	RANN "A"	609	-	609	

legal status of any territory, or any endorsement or acceptance of such boundaries by IOM. MUAC data is provided by UNICEF

For more information or to report an alert, please contact:

Henry Kwenin, DTM Project Coordinator: hkwenin@iom.int | +234 903 8852 524













