

DISPLACEMENT TRACKING MATRIX - Nigeria

EMERGENCY TRACKING TOOL (ETT)

DTM Emergency Tracking Tool (ETT) is deployed to track and provide up-to-date information on sudden displacement and other population movements


ETT Report: No. 132 | 12 -

12 - 18 August 2019

Movements Arrivals:

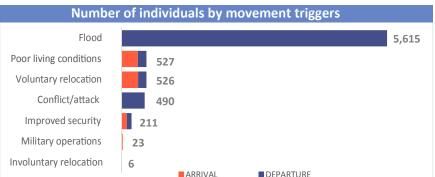
Arrivals:
821 individuals

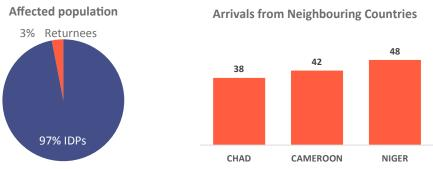
Departures:
6,577 individuals

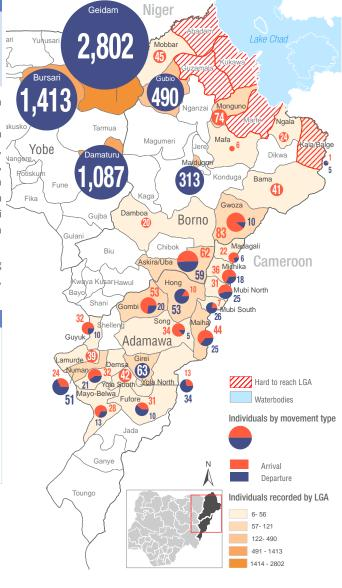


Within the period of 12 – 18 August, a total of 7,398 movements were recorded, of which include 821 arrivals and 6,577 departures. Arrivals were recorded at locations in Askira/Uba, Bama, Damboa, Gwoza, Kala/Balge, Mafa, Mobbar, Monguno and Ngala Local Government Areas (LGAs) of Borno state, and locations in Demsa, Fufore, Gombi, Guyuk, Hong, Lamurde, Madagali, Maiha, Mayo-Belwa Michika, Mubi North, Numan, Song, Yola North and Yola South LGAs of Adamawa state. Departures were recorded in Askira/Uba, Gubio, Gwoza, Kala/Balge and Maiduguri LGAs of Borno state, locations in Demsa, Fufore, Girei, Gombi, Guyuk, Hong, Madagali, Maiha, Mayo-Belwa, Michika, Mubi North, Mubi South, Numan, song and Yola North LGAs of Adamawa state and locations in Bursari, Damaturu and Geidam LGAs of Yobe state.

ETT assessments identified the following movement triggers: flood (76%), poor living conditions (7%), Voluntary relocation (7%), conflict/attack (7%), improved security (3%), military operations (0.3%) and involuntary relocation (0.1%).







* Movements in Kala/Balge were captured by ETT outreach staff in the LGA

Summary of major movements

Geidam: 2,802 departures were recorded in Geidam LGA of Yobe state. These include 858 departures from Asheikri ward, 644 from Gumsa ward, 494 from Kawuri ward, 364 from Hausari ward, 325 from Ma'anna/Dagambi ward and 117 from Balle Ward. All the departures were due to flood.

Bursari: 1,413 departures were recorded in Bursari LGA of Yobe state. These include 998 departures from Dapchi ward and 415 from Guba ward. All the departures were due to flood.

Damaturu: 1,087 departures were recorded in Damaturu LGA of Yobe state. These include 662 departures from Maisandari/Waziri Ibrahim Estate ward, 425 departures from Kukareta/Warsala ward. All the departures were due to flood.

Gubio: 490 departures were recorded in Gubio LGA of Borno state. These include 265 departures from Gubio I ward comprising of 137 departures to Bolori II ward, 36 to Fezzan ward, 13 to Lamisula Jambamri ward, 2 to Bolori I ward of Maiduguri Metropolitan Council, 13 to Bale Galtimari ward and 34 to Dusuman ward of Jere LGA, other departures within this ward include 4 to Bauchi state, 9 to Yobe and 17 to Kano state. 225 departures from Gubio II ward which include 16 to Bolori I ward, 4 to Bolori II ward, 11 to Gwange ward, 37 to Shehuri North and 49 to Maisandari ward of Maiduguri Metropolitan Council, 28 to Mashamari ward and 16 to Gomari ward of Jere LGA, 3 to Monguno ward of Mungono LGA of Borno state. Other departures within this ward include 43 to Yobe state and 18 to Bauchi state. All the departures were due to the ongoing conflict.

New Arrival Malnutrition Screening Summary (children 6-59 months)

An exhaustive nutrition screening using monitoring of symptoms of acute malnutrition mid-upper arm circumference (MUAC) and Oedema was conducted by Nutrition Sector partners for 78 children of 6-59 months. Of the 78 children screened, the MUAC reading was: 4 children (1 from inaccessible and 3 from accessible area) were in the Red category, 15 were in the Yellow category and 59 were measured in the Green category. No case of Oedema was reported in the 5 LGAs.

The results also include 20 children from neighbouring Cameroon, Chad and Republic of Niger (7 moved to Bama, 10 to Mobbar while 3 moved to Ngala). Out of the 20 children measured, none was in the red category, 14 were in the green category and 6 children were in the yellow category. All children found with severe acute malnutrition have been admitted for treatment.

LGA	MUAC Categories								
	Green (≥12.5cm)		Yellow (: 12.5		Red (<11.5cm)		Total		
	In-Accessible	Accessible	In-Accessible	Accessible	In-Accessible	Accessible			
Bama	1	13	0	2	1	0	17		
Gwoza	0	6	2	0	0	0	8		
Mobbar	0	7	0	3	0	0	10		
Monguno	0	28	0	7	0	3	38		
Ngala	1	3	0	1	0	0	5		
Total	2	57	2	13	1	3	78		

Moderate Acute

Malnutrition (MAM)

Severe Acute Malnutrition

(SAM)

Please note, the data presented are not surveillance results and should be interpreted with caution.

Table 1. Details of movements by locations of assessment and locations of arrival / departure - only movements with at least 18 persons are listed below

Nourished

	Tracking location			Movement location						
STATE	LGA	WARD	STATE2	LGA2	WARD2	ARRIVAL	DEPARTURE	Grand Tota		
ADAMAWA	FUFORE	BETI	ADAMAWA	YOLA SOUTH	ADARAWO	18	-	-		
	CIDEI	DAMARE	ADAMAWA	GIREI	GERENG WARD	-	24	2		
	GIREI	WURO DOLE	BORNO	ASKIRA/UBA	DILLE HUYIM	-	26	:		
	GOMBI	GOMBI SOUTH	BORNO	JERE	MAIRI	-	20			
		GUYAKU	ADAMAWA	MAIHA	BELEL	18	-			
	HONG	THILBANG	ADAMAWA	MICHIKA	MINSKI/WURO NGIKI	-	18			
	LAMURDE	LAFIYA	ADAMAWA	LAMURDE	GYAWANA	29	-			
	MICHIKA	MICHIKA I	BORNO	GWOZA	PULKA / BOKKO	-	18			
BORNO	ASKIRA/UBA	DILLE / HUYUM	ADAMAWA	GIREI	WURO DOLE	31	-			
		ZADAWA / HAUSARI	BORNO	DAMBOA	GUMSURI/MISAKURBUDU	-	59			
	BAMA	BUDUWA / BULA CHIRABE	CAMEROON	MAYO-SAVA	MORA	30	-			
	DAMBOA	DAMBOA	BORNO	DAMBOA	AZUR MULTE FORFOR	20	-			
		GUBIO I	BORNO	JERE	DUSUMAN	-	34			
				MAIDUGURI M.C	BOLORI II	-	32			
					BOLORI II	-	105	1		
					FEZAN	-	36			
	GUBIO	GUBIO II	BAUCHI	NINGI	BALMA	-	18			
			BORNO	JERE	MASHAMARI	-	28			
				MAIDUGURI M.C	MAISANDARI	-	36			
					SHEHURI NORTH	-	37			
			YOBE	GEIDAM	ASHEIKRI	-	31			
	GWOZA	GWOZA WAKANE / BULABULIN	LAGOS	IKEJA	IKEJA	20	-			
	MAIDUGURI M.C	MAISANDARI	BORNO	JERE	DALA LAWANTI	-	194	1		
				MAIDUGURI M.C	-	-	119	1		
	MONGUNO	MONGUNO	BORNO	KUKAWA	BAGA	49	-			
	NGALA	NGALA	CHAD	N'DJAMENA	N'DJAMENA	24	-			
		DAPCHI		BURSARI	DAPCH	-	998	g		
	BURSARI	GUBA	YOBE		GUBA	-	415	4		
	DAMATURU	KUKARETA/WARSALA		DAMATURU	KUKARETA/WARSALA	-	269	2		
YOBE		MAISANDARI	YOBE		MAISANDARI	-	662	е		
		KUKARETA/WARSALA			KUKARETA/WARSALA	-	156	1		
	GEIDAM	ASHEIKRI		GEIDAM	ASHEIKRI	-	858	8		
		BALLE/GALLABA/MELERI			MA'ANNA/DAGAMBI	-	117	1		
		GUMSA			GUMSA		644	6		
					ASHEIKRI	-	33			
		HAUSARI	YOBE		HAUSARI		331	3		
					ASHEIKRI	-	19			
		KAWURI			KAWURI	_	475	4		
		MA'ANNA/DAGAMBI			MA'ANNA/DAGAMBI		325	3		

The depiction and use of boundaries, geographic names, and related data shown on maps and included in this report are not warranted to be error free nor do they imply judgment on the legal status of any territory, or any endorsement or acceptance of such boundaries by IOM.

For more information or to report an alert, please contact:

Henry Kwenin, DTM Project Coordinator: hkwenin@iom.int | +234 903 8852 524

Dave Bercasio. Emergency Coordinator: dbercasio@iom.int | +234 907 5070 001 DTM information products: http://nigeria.iom.int/dtm











