

DISPLACEMENT TRACKING MATRIX - Nigeria

EMERGENCY TRACKING TOOL (ETT)

DTM Emergency Tracking Tool (ETT) is deployed to track and provide up-to-date information on sudden displacement and other population movements

Niger

ETT Report: No. 105 | 04 - 10 February 2019

Movements

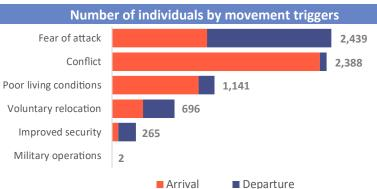
Arrivals:
4,752 individuals
Departures:
2,179 individuals

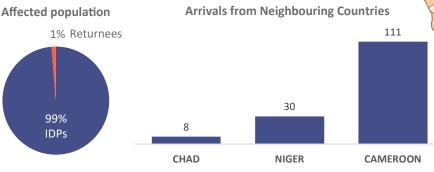
New Arrival Screening by Nutrition Partners

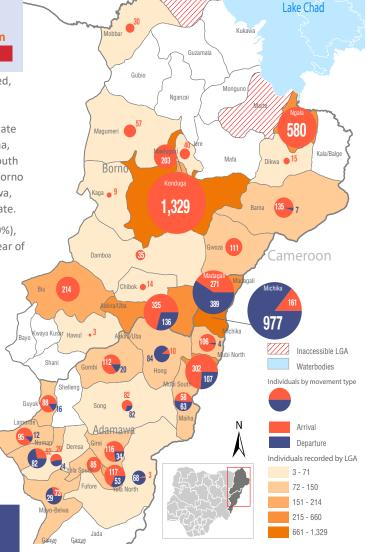
Children (6-59 months) screened for malnutrition MUAC category of screened children Green: 328 Yellow: 29 Red: 3

Within the period of 04 - 10 February 2019, a total of 6,931 movements were recorded, including 4,752 arrivals and 2,179 departures. Arrivals were recorded at locations in Askira/Uba, Bama, Biu, Chibok, Damboa, Dikwa, Gwoza, Hawul, Jere, Kaga, Konduga, Magumeri, Maiduguri, Mobbar and Ngala Local Government Areas (LGAs) of Borno state and locations in Demsa, Fufore, Girei, Gombi, Guyuk, Hong, Lamurde, Madagali, Maiha, Mayo Belwa, Michika, Mubi North, Mubi South, Numan, Song, Yola North and Yola South LGAs of Adamawa state. Departures were recorded at Askira/Uba and Bama LGA of Borno state and Demsa, Fufore, Girei, Guyuk, Hong, Lamaurde, Madagali, Maiha, Mayo Belwa, Michka, Mubi North, Mubi South, Numan, Song and Yola North LGAs of Adamawa state.

ETT assessments identified the following movement triggers: voluntary relocation (10%), improved security (4%), ongoing conflict (34.5%), poor living conditions (16.5%) and fear of attacks (35%)







Summary of major movements

Konduga: 1,329 arrivals were recorded in Konduga LGA of Borno state. These include 384 arrivals from Mhada ward of Kala Balge LGA, 355 arrivals from Baga ward and 577 arrivals from Doro ward of Kukawa LGA, 2 arrivals from Kamyam ward of Konduga LGA of Borno state and 11 arrivals from Marwa in Cameroon. 99% of the new arrivals reported to have relocated due to the ongoing conflict while 1% was due to poor living conditions.

Michika: 161 arrivals and 977 departures were recorded in Michika LGA of Adamawa state. These include 51 arrivals from Kamala ward and 39 arrivals from Futudou ward of Michika LGA tracked at Michika and Garka wards of Michika LGA of Adamawa State, 26 departures from Girei 1 ward of Girei LGA, 63 departures from Gombi South ward of Gombi LGA, 151 departures from Kwarhi ward of Hong LGA, 62 departures from Vi-Boka ward of Michika LGA tracked at Moda/Dlaka ward of Michika LGA, 183 departures from Betso ward of Mubi North LGA, 84 departures from Nassarawo ward and 76 departures from Kwaja ward of Mubi South LGA, 66 departures from Daubeli ward and 29 departures from Demsawo ward of Yola North LGA of Adamawa State and 84 departures from Husara/Tampul ward of Askira/Uba LGA of Borno State. The new arrivals reported to have relocated due to fear of being attacked. The Departures were also triggered by fear of attack.

Madagali: 271 arrivals and 389 departures were recorded in Madagali LGA of Adamawa state. These include 90 arrivals from Lamurde ward of Mubi South LGA, 31 arrivals from Nassarawo ward of Yola North, 150 arrivals from Mayo Wandu in Duhu/Shuwa ward of Madagali LGA tracked at Shuwa in Madagali LGA, 70 departures from Kopa/Muthfu ward of Askira/Uba LGA of Borno State, 132 departures from Wuro Dole ward of Girei LGA, 19 departures from Mayo Nguli ward of Maiha LGA, 45 departures from Vimtim ward of Mubi North LGA, 53 departures from Gude ward of Mubi South, 33 departures from Song Waje ward of Song LGA and 37departures from Jambutu ward of Yola North LGA of Adamawa. 67% of the new arrivals reported to have relocated due to the ongoing conflict while 33% was due to the fear attack. 74% of the departures reported to have departed due to fear of being attacked, 14% due to the ongoing conflict while 12% was due to improved security.

New Arrival Malnutrition Screening Summary (children 6-59 months)

An exhaustive nutrition screening using mid-upper arm circumference (MUAC) and Oedema for acute malnutrition was conducted by Sector partners for 360 children of 6-59 months. Of the 360 children screened, the MUAC reading was: 3 children (from accessible area) were in the Red category, 29 were in the Yellow category and 328 were measured in the Green category. No case of Oedema was reported in the 6 LGAs that sent in reports.

The results also include 25 children from a neighbouring countries (13 moved to Bama, 7 to Mobbar and 5 to Ngala): of all the 25 children measured, no child was in the red category, 23 were in the green category and 2 in the yellow category. All children found with severe acute malnutrition have been admitted for treatment. Please note, the data presented are not surveillance results and should be interpreted with caution.

LGA	MUAC Categories							
	Green (≥12.5cm)		Yellow (11.5 cm - 12.5cm)		Red (<11.5cm)		Total	
	In-Accessible	Accessible	In-Accessible	Accessible	In-Accessible	Accessible		
Bama	1	21	0	1	0	0	23	
Gwoza	16	2	3	1	0	0	22	
Mobbar	0	6	0	1	0	0	7	
Ngala	1	93	0	8	0	1	103	
Maiduguri	0	25	0	3	0	1	29	
Konduga	0	163	0	12	0	1	176	
Total	18	310	3	26	0	3	360	

Nourished Moderate Acute Severe Acute Malnutrition (SAM)

Table 1. Details of movements by locations of assessment and locations of arrival/departure - only movements with at least 40 persons are listed below

Tracking location			Movement location						
STATE	LGA	WARD	STATE	LGA	WARD	ARRIVAL	DEPARTURE		
ADAMAWA	GIREI	WURO DOLE	ADAMAWA	MADAGALI	DUHU/SHUWA	68	-		
	GIKEI	GOMBI SOUTH	ADAMAWA	MICHIKA	MODA	60	-		
		DUHU/SHUWA	ADAMAWA	GIREI	WURO DOLE	-	132		
				MADAGALI	DUHU/SHUWA	150			
	NAADACALI			MUBI NORTH	VIMTIM	-	45		
	MADAGALI			MUDICOUTU	LAMURDE	90	-		
		V/MIDO CVANDI		MUBI SOUTH	GUDE	-	53		
		K/WURO GYANDI	BORNO	ASKIRA UBA	KOPA/MUTHFU	-	70		
		BAZZA	ADAMAWA	SONG	DUMNE	-	56		
		BAZZA MARGHI		MUBI SOUTH	NASSARAWO	-	84		
		MADZI		GOMBI	GOMBI SOUTH	-	63		
				MUBI NORTH	BESTO	-	138		
		MAICHIIKA 1		HONG	KWARHI	-	151		
		MICHIKA 1		MICHIKA	KAMALE	51			
	MICHIKA			MUBI SOUTH	KWAJA	-	76		
		MICHIKA 2		YOLA NORTH	DAUBELI	-	66		
			BORNO	ASKIRA UBA	HUSARA/TAMPUL	-	84		
		MINISKI WURO NGIKI	ADAMAWA	MUBI NORTH	BESTO	-	45		
				SONG	GOLONTABAL	-	97		
		MODA/DLAKA		MICHIKA	VI-BOKA	-	62		
		WURO NGIKI		GIREI	GIREI 2	71	-		
	MUBI NORTH	BESTO	ADAMAWA	MICHIKA	MADZI	98	-		
		CLIDE	ADAMAWA MADAGALI	WURO GYANDI	53	-			
	MUBI SOUTH	GUDE		IVIADAGALI	DUHU/SHUWA	90	-		
		NASSARAWO	ADAMAWA	MICHIKA	BAZZA MARGHI	91	-		
	YOLA NORTH	DOUBELLI	ADAMAWA	MICHIKA	MICHIKA 2	66	-		
BORNO		HUSARA/TAMPUL	ADAMAWA	GIREI	DAMARE	-	98		
	ASKIRA/UBA			MICHIKA	MICHIKA 2	67	-		
		ZADAWA	BORNO	ASKIRA UBA	ASKIRA EAST	183	-		
	BAMA	SHEHURI	BORNO	GWOZA	PULKA	43	7		
	BIU	BURATAI	BORNO	BIU	BURATAI	199	-		
	DAMBOA	PULKA/BOKKO	BORNO	BAMA	SHEHURI	77	-		
	JERE	OLD MAIDUGURI	BORNO	KALA BALGE	RANN	40	-		
	KONDUGA	AUNO/CHABBOL	BORNO	KALA BALGE	MAHDA	384	-		
				KUKAWA	DORO	577	-		
		DALORI		KUKAWA	BAGA	355	-		
	MAIDUGURI	BOLORI 1	BORNO	KUKAWA	BAGA	185	-		
	NGALA	NGALA	BORNO	KALA BALGE	RANN	580	_		

The depiction and use of boundaries, geographic names, and related data shown on maps and included in this report are not warranted to be error free nor do they imply judgment on the legal status of any territory, or any endorsement or acceptance of such boundaries by IOM.

For more information or to report an alert, please contact:

Henry Kwenin, DTM Project Coordinator: hkwenin@iom.int | +234 9075070001











