

Mobility Tracking Round 6

Village / Neighbourhood Assessment Profiles

Warrap I (Gogrial East – Gogrial West)

June 2019







Table of Contents

Nyang Kuro 59 Kurnyuk 125 Ateyang 1 Malek-Agal 61 Lang Agothdit 127 Gamdhang 3 Milo Awan 63 Mading 129 Maluil 5 Peth-Awan 65 Thurmogok 131 Mayen Jur 7 Akon North Kuac North-Kuajok 131 Nyang 9 Ameth-wol 67 Agei 133 Pathoun East Athiengdit 69 Ajiep 135 Angernger 11 Lueth-Bany 71 Angui 137 Mabior Apang 13 Machar 73 Anyuot 139 Mading Biong 15 Mayen Pajok 75 LukLuk 141 Mayom Biong 17 Alek North Mathiang 143 Wunlit 19 Abuok Dit 77 Monyjoch 145 Yiik Adoor 21 Makuach 79 Panthoi 147	Gogrial East	1	Bulic	55	Garialwut	121
Ateyang 1 Malek-Agal 61 Lang Agothdit 127 Gamdhang 3 Milo Awan 63 Mading 129 Maluil 5 Peth-Awan 65 Thurmogok 131 Mayen Jur 7 Akon North Kuac North-Kuajok 131 Nyang 9 Ameth-wol 67 Agei 133 Pathoun East Angernger 11 Lueth-Bany 71 Angui 137 Angernger 11 Lueth-Bany 71 Angui 137 Mabior Apang 13 Machar 73 Anyuot 139 Mading Biong 15 Mayen Pajok 75 LukLuk 141 Mayom Biong 17 Alek North Mathiang 143 Wunlit 19 Abuok Dit 77 Monyjoch 145 Yiik Adoor 21 Makuach 79 Panthoi 147	Nyang		Hadhiak	57	Gogerial	123
Falek-Agail Sample Sampl	, 0	1			•	
Maluil 5 Peth-Awan 65 Thurmogok 131 Mayen Jur 7 Akon North Kuac North-Kuajok Nyang 9 Ameth-wol 67 Agei 133 Pathoun East Athiengdit 69 Ajiep 135 Angernger 11 Lueth-Bany 71 Angui 137 Mabior Apang 13 Machar 73 Anyuot 139 Mading Biong 15 Mayen Pajok 75 LukLuk 141 Mayom Biong 17 Alek North Wunlit 19 Abuok Dit 77 Monyjoch 145 Yiik Adoor 21 Abuok Dit Makuach 79 Panthoi 147	, 0		9		0 0	
Mayen Jur 7 Akon North Nyang 9 Ameth-wol 67 Agei 133 Pathoun East Angernger 11 Lueth-Bany 71 Angui 137 Mabior Apang 13 Machar 73 Anyuot 139 Mading Biong 15 Mayen Pajok 75 LukLuk 141 Mayom Biong 17 Alek North Wunlit 19 Abuok Dit 77 Monyjoch 145 Yiik Adoor 21 Makuach 79 Panthoi 147	9				9	
Nyang 9 Ameth-wol 67 Agei 133 Pathoun East Athiengdit 69 Ajiep 135 Angernger 11 Lueth-Bany 71 Angui 137 Mabior Apang 13 Machar 73 Anyuot 139 Mading Biong 15 Mayen Pajok 75 LukLuk 141 Mayom Biong 17 Alek North Mathiang 143 Wunlit 19 Abuok Dit 77 Monyjoch 145 Yiik Adoor 21 Makuach 79 Panthoi 147				65	9	131
Pathoun East Angernger Angernger Angernger Angernger Angernger Athiengdit Angernger Athiengdit Athiengdit Angernger Angernger Athiengdit Angernger Angernger Angernger Athiengdit Angui An					,	
Angernger Angernger 11 Lueth-Bany 71 Angui 137 Mabior Apang Mading Biong Mading Biong Mayom Biong Wunlit Yiik Adoor 15 Alek North Mayom Diong Makuach 76 Angui 17 Angui 187 Mayout 189 Mayen Pajok 75 LukLuk Mathiang 141 Mathiang 143 Monyjoch 145 Makuach 79 Panthoi 187	, 0	,				
Mabior Apang 13 Machar 73 Anyuot 139 Mading Biong 15 Mayen Pajok 75 LukLuk 141 Mayom Biong 17 Alek North Mathiang 143 Wunlit 19 Abuok Dit 77 Monyjoch 145 Yiik Adoor 21 Makuach 79 Panthoi 147		11	9			
Mading Biong 15 Mayen Pajok 75 LukLuk 141 Mayom Biong 17 Alek North Mathiang 143 Wunlit 19 Abuok Dit 77 Monyjoch 145 Yiik Adoor 21 Makuach 79 Panthoi 147	9 9		,		_	
Mayom Biong 17 Alek North Mathiang 143 Wunlit 19 Abuok Dit 77 Monyjoch 145 Yiik Adoor 21 Makuach 79 Panthoi 147	. 0					
Wunlit 19 Abuok Dit 77 Monyjoch 145 Yiik Adoor 21 Makuach 79 Panthoi 147			Mayen Pajok	75		
Yiik Adoor 21 Abuok Dit 7/ Plotyjoch 147 Makuach 79 Panthoi 147	, ,		Alek North		3	
Makuach /9 Failuioi 177			Abuok Dit	77	, ,	
		21	Makuach	79	Panthoi	147
Maikuacii 01 Rude Soutii	Pathoun West		Mankuach	81	Kuac South	
Luonyaker 23 Mayom 83 Adeet 149	,		Mayom	83	Adeet	149
Matiel 25 Ngok Kuac 85 Agukic 151			Ngok Kuac	85	Agukic	151
Riang Alek 27 Tol Anook 87 Dong 153	9		Tol Anook	87	Dong	153
Wut-ngot 29 Alek South Guou 155	Wut-ngot	29	Alek South		Guou	155
Toch East Alekaguok 89 Guryuom 157	Toch East			89	Guryuom	157
Maliai 31 Ameeth 91 Warkou 159	Maliai	31			Warkou	159
Nyangdit 33 Malual-Awien 93 Riau	Nyangdit	33			Riau	
Tap 35 Nyandior 95 Abarkou 161	Тар	35			Abarkou	161
Toch North Pajookbeek 97 Adeer 163	Toch North		,			
Ajogo 37 Alek West Awei Ngok 165	Ajogo	37	•		Awei Ngok	
Mangol 39 Alueth 99 Nyaath 167		39		99	9	
Mayom Chol 41 Keet 101 Panliet 169		41			*	169
Aduang 43 Madhan 103 Panyang 171	Aduang	43			Panyang	171
Toch West Maper 105					, 3	
Malual-Angui But 45 Nyok-thiang 107		45	•			
Panacier 47 Paduol 109	9		,			
Pinydit 49 Wundong 111						
Tarweng 51 Wunlet 113	•		<u> </u>			
Gogrial West 53 Gogrial				113		
445			_	115		
AL- 117		F3				
Ariang 53 Atap 117 Ayuang 119	Ariang	53	·			



Ateyang

Location SSID: ssid SS0801 0025

Postcode: SS080103

Accessibility: Accessible by foot

Community Leader: Yes

Registration: Yes, paper-based

Who is being registered: IDPs, returnees and host community



IDPs (not prev. abroad)



IDPs (prev. abroad)

0.0%

Returnees (internal)

30.4%

Returnees (abroad)

0.0%

97

No. IDPs: 525 Households: 91

Reason for displacement: Conflict

Origin of largest IDP group: Warrap, Gogrial East Origin of 2nd largest IDP group:

NA. NA



Female

Mobility (IDPs)

Date of arrival of first IDP group: 2019-01-07

Date of arrival of last IDP group:

2019-05-14

Have the IDPs been displaced previously?

Three main reasons preventing the majority of IDPs from returning:

Accessibility, Lack of food, Lack of safety

Mobility (returnees)

Date of return of first returnee group: 2019-04-04

Date of return of last returnee group: 2019-04-30

Are there people displaced from this village / neighbourhood who have not returned yet? Yes

Special needs

No. pregnant women:

97

No. breastfeeding mothers:

Total number of individuals with special needs:

427

Special needs include pregnant and breastfeeding women, separated, orphaned and unaccompanied children, persons with mental or physical disabilities, persons with chronic diseases or serious medical conditions and old people without caregivers.

Protection

Main security provider in the village / neighbourhood: Local Authorities

Health

Most common concern: Malaria Main provider: NA

Education

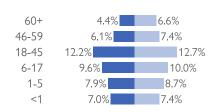
Temporary Learning Spaces Type of facility:

Availability of learning supplies: No Availability of teachers: Yes

No. returnees: 229

Households: 46

Reason for displacement: Conflict







Ateyang (ssid_SS0801_0025) Warrap, Gogrial East



Distance from main water source

<20 min walking

Water fit for human drinking

No

People feel safe collecting water

Yes



% collapsed or in danger of shelters*

Unknown Not reported

Average occupants

Unknown Not reported

Market access (NFIs)

No



Conditions of most latrines

Unknown

Not reportedEvidence of open defecation

Yes

Hygiene promotion campaign

No



Access to food

Yes onsite

Frequency of food assistance

Unknown

Not reported

Market access (food)

No



Separate male / female latrines

Unknown

Not reported

Toilets / bathrooms lock from inside

Unknown

Not reported

Lighting around all toilets / bathrooms

Unknown

Not reported



Access to health facility

No

Distance from health facility

Unknown

Not reported

Exclusion from health services

Unknown Not reported



Security provided at location

Yes

Conflict-related incidents

Yes

Areas avoided by women / girls

Yes



Access to primary education

Yes

Distance to nearest education facility

1-2 km

% children attending primary education

<25%

*The share of collapsed and in danger of collapse shelters in the figure above refers to IDP/returnee shelters only.

WASH

Connections to functioning pipelines: No

Main water purification method: Boiling

Main water source for cooking / washing: Hand Pumps
Main water source for drinking: Hand Pumps

No. functioning boreholes: 4 Non-functioning: 1

Complaints about drinking water quality: Ye

Main problem with water: Long queue

Type of toilet: Open defecation No. garbage disposal points:

Main garbage disposal method: Burning Is solid waste a problem? Yes

Shelter / NFIs

Main shelter type: Community structure (school, church, public building)

Shelter materials available in nature: Poles, Rope, Grass Shelter mat. available from local market: Poles, Rope, Grass

Three most needed NFIs:

Emergency shelter kits, Kitchen sets, Hygiene kits

Food

Groups struggling most with food access: IDPs, Returnees, Host community

Main source of food: Cultivation/Sale of livestock
Reason for lack of market access: Due to Conflict



Gamdhang

Location SSID: ssid SS0801 0026

Postcode: SS080103

Accessibility: Accessible by foot

Community Leader: Yes

Registration: Yes, paper-based

Who is being registered: IDPs, returnees and host community

IDPs (not prev. abroad)



43%

2019-02-28

IDPs (prev. abroad)

Returnees (internal)

75

Returnees (abroad) 0%

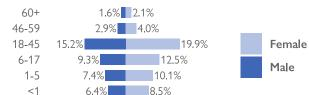
No. IDPs: 376 Households: 71

Reason for displacement: Conflict

Origin of largest IDP group: Warrap, Gogrial East

Origin of 2nd largest IDP group:

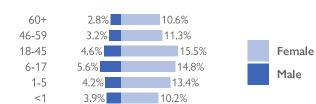
Warrap, Gogrial East



No. returnees: 284

Households: 43

Reason for displacement: Conflict



Mobility (IDPs)

Date of arrival of first IDP group: 2019-01-30 Date of arrival of last IDP group:

Have the IDPs been displaced previously?

Three main reasons preventing the majority of IDPs from returning:

Lack of food, House damaged/destroyed, No livelihood

Mobility (returnees)

Date of return of first returnee group: 2019-03-05 Date of return of last returnee group: 2019-05-31

Are there people displaced from this village / neighbourhood who have not returned yet?

Special needs

No. pregnant women: 10 No. breastfeeding mothers:

Total number of individuals with special needs: 150

Special needs include pregnant and breastfeeding women, separated, orphaned and unaccompanied children, persons with mental or physical disabilities, persons with chronic diseases or serious medical conditions and old people without caregivers.

Protection

Main security provider in the village / neighbourhood: Local Authorities

Health

Most common concern: Malaria Main provider: NGO/INGO

Education

Type of facility: Formal Primary Education



Gamdhang (ssid_SS0801_0026) Warrap, Gogrial East



Distance from main water source

>20 min walking

Water fit for human drinking

No

People feel safe collecting water

Yes



% collapsed or in danger of shelters*

>75%

Average occupants

5-6

Market access (NFIs)

Unknown

Not reported



Conditions of most latrines

Evidence of open defecation

Unknown

Not reported

Yes

Hygiene promotion campaign

Yes



Access to food

Yes offsite

Frequency of food assistance

Unknown

Not reported

Market access (food)

Yes



Separate male / female latrines

Unknown

Not reported
Toilets / bathrooms lock from inside

Unknown

Not reported

Lighting around all toilets / bathrooms

Unknown

Not reported



Access to health facility

Yes

Distance from health facility

On-site (>3 km)

Exclusion from health services

None



Security provided at location

Yes

Conflict-related incidents

No

Areas avoided by women / girls

No



Access to primary education

Yes

Distance to nearest education facility

3-5 km

% children attending primary education

25-50%

*The share of collapsed and in danger of collapse shelters in the figure above refers to IDP/returnee shelters only.

WASH

Connections to functioning pipelines: No

Main water purification method: Boiling

Main water source for cooking / washing: Hand Pumps
Main water source for drinking: Hand Pumps

No. functioning boreholes: 3 Non-functioning: 1

Complaints about drinking water quality: Yes

Main problem with water: Insufficient amount

Type of toilet: Open defecation No. garbage disposal points:

Main garbage disposal method: Burning Is solid waste a problem? Yes

Shelter / NFIs

Main shelter type: Tukul

Shelter materials available in nature: Poles, Bamboo, Rope, Grass Shelter mat. available from local market: Poles, Bamboo, Rope, Grass

Three most needed NFIs:

Emergency shelter kits, Kitchen sets, Hygiene kits

Food

Groups struggling most with food access:

IDPs, Returnees

Main source of food: Bought with cash from market

Reason for lack of market access: NA



Maluil



Location SSID: ssid SS0801 0022

Postcode: SS080103

Accessibility: Accessible by car

Community Leader: Yes

Registration: Yes, paper-based

Who is being registered: IDPs, returnees and host community

IDPs (not prev. abroad)



IDPs (prev. abroad)

0.0%

Returnees (internal)

47.8%

Returnees (abroad)

0.0%

No. IDPs: 894 Households: 79

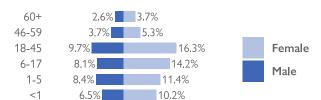
Reason for displacement: Communal Clashes

Origin of largest IDP group:

Warrap, Gogrial East

Origin of 2nd largest IDP group:

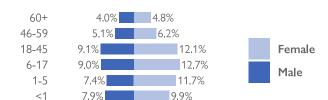
Warrap, Gogrial East



No. returnees: 820

Households: 109

Reason for displacement: Communal Clashes



Mobility (IDPs)

Date of arrival of first IDP group: 2018-01-16

Date of arrival of last IDP group:

2018-04-10

Have the IDPs been displaced previously?

Three main reasons preventing the majority of IDPs from returning:

Lack of food, House damaged/destroyed, No livelihood

Mobility (returnees)

Date of return of first returnee group: 2019-03-14

Date of return of last returnee group: 2019-03-31

Are there people displaced from this village / neighbourhood who have not returned yet? Yes

Special needs

No. pregnant women:

30

No. breastfeeding mothers:

15

Total number of individuals with special needs: 45

Special needs include pregnant and breastfeeding women, separated, orphaned and unaccompanied children, persons with mental or physical disabilities, persons with chronic diseases or serious medical conditions and old people without caregivers.

Protection

Main security provider in the village / neighbourhood: Local Authorities

Health

Respiratory infections Most common concern: Main provider: Government

Education

Type of facility: Formal Primary Education



Maluil (ssid_SS0801_0022) Warrap, Gogrial East



Distance from main water source

>20 min walking

Water fit for human drinking

No

People feel safe collecting water

Yes



% collapsed or in danger of shelters*

>75%

Average occupants

5-6

Market access (NFIs)

Yes



Conditions of most latrines

Unknown

Not reported

Evidence of open defecation

Yes

Hygiene promotion campaign

Yes



Access to food

Yes offsite

Frequency of food assistance

Unknown

Not reported

Market access (food)

Yes



Separate male / female latrines

Unknown

Not reported
Toilets / bathrooms lock from inside

Unknown

Not reported

Lighting around all toilets / bathrooms

Unknown

Not reported



Access to health facility

Yes

Distance from health facility

Off-site (<3 km)

Exclusion from health services

None



Security provided at location

Yes

Conflict-related incidents

Yes

Areas avoided by women / girls

No



Access to primary education

Yes

Distance to nearest education facility

6-10 km

% children attending primary education

25-50%

*The share of collapsed and in danger of collapse shelters in the figure above refers to IDP/returnee shelters only.

WASH

Connections to functioning pipelines: No

Main water purification method: Filtering

Main water source for cooking / washing: Hand Pumps
Main water source for drinking: Hand Pumps

No. functioning boreholes: 2 Non-functioning: 0

Complaints about drinking water quality: Ye

Main problem with water: Insufficient amount

Type of toilet: Open defecation No. garbage disposal points:

Main garbage disposal method: Burning Is solid waste a problem? Yes

Shelter / NFIs

Main shelter type: Community structure (school, church, public building)

Shelter materials available in nature: Poles, Rope, Grass Shelter mat. available from local market: Poles, Rope, Grass

Three most needed NFIs:

Emergency shelter kits, Kitchen sets, Bedding sets

Food

Groups struggling most with food access: IDPs, Returnees, Host community

Main source of food: Cultivation/Sale of livestock

Reason for lack of market access: NA



Mayen Jur



Location SSID: ssid SS0801 0023

Postcode: SS080103

Accessibility: Accessible by foot

Community Leader: Yes

Registration: Yes, paper-based

Who is being registered: IDPs, returnees and host community

IDPs (not prev. abroad)



IDPs (prev. abroad)

0.0%

Returnees (internal)

49.5%

2018-04-20

Returnees (abroad) 0.0%

Date of arrival of last IDP group:

No. IDPs: 46 Households: 10

Reason for displacement: Conflict

Origin of largest IDP group: Warrap, Gogrial East

Origin of 2nd largest IDP group:

NA. NA



Mobility (IDPs)

Date of arrival of first IDP group: 2018-03-03

Have the IDPs been displaced previously?

Three main reasons preventing the majority of IDPs from returning:

Accessibility, Lack of food, House damaged/destroyed

Mobility (returnees)

Date of return of first returnee group: 2019-01-10

Date of return of last returnee group: 2019-05-22

Are there people displaced from this village / neighbourhood who have not returned yet? Yes

Special needs

No. pregnant women:

No. breastfeeding mothers:

Total number of individuals with special needs: 29

Special needs include pregnant and breastfeeding women, separated, orphaned and unaccompanied children, persons with mental or physical disabilities, persons with chronic diseases or serious medical conditions and old people without caregivers.

Protection

Main security provider in the village / neighbourhood: Local Authorities

Health

Most common concern: Malaria Main provider: NGO/INGO

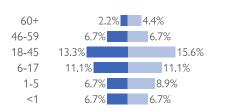
Education

Temporary Learning Spaces Type of facility:

Availability of learning supplies: No Availability of teachers: Yes

No. returnees: 45 Households: 7

Reason for displacement: Conflict





Female



Mayen Jur (ssid_SS0801_0023) Warrap, Gogrial East



Distance from main water source

>20 min walking

Water fit for human drinking

Yes

People feel safe collecting water

Yes



% collapsed or in danger of shelters*

Unknown Not reported

Average occupants

Unknown Not reported

Market access (NFIs)

No



Conditions of most latrines

Unknown Not reported

Evidence of open defecation

Yes

Hygiene promotion campaign

No



Access to food

Yes offsite

Frequency of food assistance

Unknown

Not reported

Market access (food)

Yes



Separate male / female latrines

Unknown

Not reported
Toilets / bathrooms lock from inside

Unknown

Not reported

Lighting around all toilets / bathrooms

Unknown

Not reported



Access to health facility

Yes

Distance from health facility

On-site (>3 km)

Exclusion from health services

None



Security provided at location

Yes

Conflict-related incidents

Yes

Areas avoided by women / girls

Yes



Access to primary education

Yes

Distance to nearest education facility

1-2 km

% children attending primary education

<25%

*The share of collapsed and in danger of collapse shelters in the figure above refers to IDP/returnee shelters only.

WASH

Connections to functioning pipelines: No

Main water purification method: Boiling

Main water source for cooking / washing: Hand Pumps
Main water source for drinking: Hand Pumps

No. functioning boreholes: 4 Non-functioning: 1

Complaints about drinking water quality: Yes

Main problem with water: Too far

Type of toilet: Open defecation No. garbage disposal points:

Main garbage disposal method: No waste disposal Is solid waste a problem? Yes

Shelter / NFIs

Main shelter type: Community structure (school, church, public building)

Shelter materials available in nature: Poles, Rope, Grass Shelter mat. available from local market: Poles, Rope, Grass

Three most needed NFIs:

Emergency shelter kits, Bedding sets, Hygiene kits

Food

Groups struggling most with food access:

IDPs, Returnees, Host community

Main source of food: Cultivation/Sale of livestock

Reason for lack of market access: NA

Warrap, Gogrial East, Nyang [GPS 8.583202, 28.611759]



Nyang



2019-05-11

Location SSID: ssid_SS0801_0024

Postcode: SS080103

Accessibility: Accessible by car

Community Leader: Yes

Registration: Yes, paper-based

Who is being registered: IDPs only

IDPs (not prev. abroad)

IDPs (prev. abroad)

Returnees (internal)

0%

0%

Returnees (abroad)

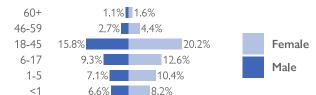
No. IDPs: 183 Households: 34

Reason for displacement: Conflict

Origin of largest IDP group: Warrap, Gogrial East

Origin of 2nd largest IDP group:

Warrap, Gogrial East



No. returnees: 0

Households: 0

Reason for displacement: NA

Mobility (IDPs)

Date of arrival of first IDP group: 2019-03-04 Date of arrival of last IDP group:

Have the IDPs been displaced previously?

Three main reasons preventing the majority of IDPs from returning:

Accessibility, Lack of food, No livelihood

Mobility (returnees)

Date of return of first returnee group: NA Date of return of last returnee group: NA

Are there people displaced from this village / neighbourhood who have not returned yet?

Special needs

No. pregnant women: 12 No. breastfeeding mothers: 20

Total number of individuals with special needs: 39

Special needs include pregnant and breastfeeding women, separated, orphaned and unaccompanied children, persons with mental or physical disabilities, persons with chronic diseases or serious medical conditions and old people without caregivers.

Protection

Main security provider in the village / neighbourhood: Local Authorities

Health

Most common concern: Respiratory infections Main provider: Government

Education

Type of facility: Formal Primary Education



Nyang (ssid_SS0801_0024) Warrap, Gogrial East



Distance from main water source

>20 min walking

Water fit for human drinking

No

People feel safe collecting water

No



% collapsed or in danger of shelters*

Unknown Not reported

Average occupants

Unknown
Not reported

Market access (NFIs)

No



Conditions of most latrines

Unknown
Not reported

Evidence of open defecation

Yes

Hygiene promotion campaign

No



Access to food

Yes offsite

Frequency of food assistance

Unknown Not reported

Market access (food)

Yes



Separate male / female latrines

Unknown

Not reported
Toilets / bathrooms lock from inside

Unknown

Not reported

Lighting around all toilets / bathrooms

Unknown

Not reported



Access to health facility

Yes

Distance from health facility

Off-site (>3 km)

Exclusion from health services

None



Security provided at location

Yes

Conflict-related incidents

Yes

Areas avoided by women / girls

No



Access to primary education

Yes

Distance to nearest education facility

6-10 km

% children attending primary education

25-50%

*The share of collapsed and in danger of collapse shelters in the figure above refers to IDP/returnee shelters only.

WASH

Connections to functioning pipelines: No
Main water purification method: Filtering
Main water source for cooking / washing: Hand Pumps
Main water source for drinking: Hand Pumps

No. functioning boreholes: 1 Non-functioning: 0

Complaints about drinking water quality: Ye

Main problem with water: Insufficient amount

Type of toilet: Open defecation No. garbage disposal points:

Main garbage disposal method: Burning Is solid waste a problem? No

Shelter / NFIs

Main shelter type: Community structure (school, church, public building)

Shelter materials available in nature: Poles, Rope, Grass Shelter mat. available from local market: Poles, Rope, Grass

Three most needed NFIs:

Kitchen sets, Bedding sets, Hygiene kits

Food

Groups struggling most with food access: IDPs, Host community

Main source of food: Cultivation/Sale of livestock

Reason for lack of market access: NA

10



Angernger



2019-03-31

Location SSID: ssid_SS0801_0002

Postcode: SS080104

Accessibility: Accessible by car

Community Leader: Yes

Registration: Yes, paper-based

Who is being registered: IDPs, returnees and host community



Returnees (abroad) 8.9%

Date of arrival of last IDP group:

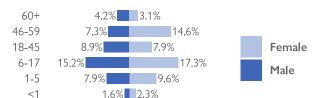
No. IDPs: 1123 Households: 225

Reason for displacement: Conflict

Origin of largest IDP group: Warrap, Gogrial East

Origin of 2nd largest IDP group:

Warrap, Gogrial East



No. returnees: 275 Households: 55

Reason for displacement: Conflict





Mobility (IDPs)

Date of arrival of first IDP group: 2018-02-19

Have the IDPs been displaced previously?

Three main reasons preventing the majority of IDPs from returning:

Accessibility, Lack of food, Lack of safety

Mobility (returnees)

Date of return of first returnee group: 2019-03-17 Date of return of last returnee group: 2019-04-26

Are there people displaced from this village / neighbourhood who have not returned yet? Yes

Special needs

No. pregnant women: 89 No. breastfeeding mothers: 89

Total number of individuals with special needs: 363

Special needs include pregnant and breastfeeding women, separated, orphaned and unaccompanied children, persons with mental or physical disabilities, persons with chronic diseases or serious medical conditions and old people without caregivers.

Protection

Main security provider in the village / neighbourhood: Police militia

Health

Most common concern: Respiratory infections Main provider: Government

Education

Type of facility: Formal Primary Education



Angernger (ssid_SS0801_0002) Warrap, Gogrial East



Distance from main water source

>20 min walking

Water fit for human drinking

No

People feel safe collecting water

Yes



% collapsed or in danger of shelters*

Unknown Not reported

Average occupants

Unknown Not reported

Market access (NFIs)

Yes



Conditions of most latrines

Unknown

Not reported

Evidence of open defecation

Yes

Hygiene promotion campaign

No



Access to food

Yes offsite

Frequency of food assistance

Unknown

Not reported

Market access (food)

Yes



Separate male / female latrines

Unknown

Not reported

Toilets / bathrooms lock from inside

Unknown

Not reported

Lighting around all toilets / bathrooms

Unknown

Not reported



Access to health facility

Yes

Distance from health facility

Off-site (>3 km)

Exclusion from health services

None



Security provided at location

Yes

Conflict-related incidents

Yes

Areas avoided by women / girls

No



Access to primary education

Yes

Distance to nearest education facility

6-10 km

% children attending primary education

25-50%

*The share of collapsed and in danger of collapse shelters in the figure above refers to IDP/returnee shelters only.

WASH

Connections to functioning pipelines: No

Main water purification method: Filtering

Main water source for cooking / washing: Hand Pumps Main water source for drinking: Hand Pumps

No. functioning boreholes: Non-functioning: 0

Complaints about drinking water quality: Main problem with water: NA

Type of toilet: Open defecation No. garbage disposal points:

Main garbage disposal method: Burning

Is solid waste a problem? Yes

Shelter / NFIs

Main shelter type: Community structure (school, church, public building)

Shelter materials available in nature: Poles, Rope, Grass Shelter mat. available from local market: Poles, Rope, Grass

Three most needed NFIs:

Emergency shelter kits, Kitchen sets, Bedding sets

Food

Groups struggling most with food access:

IDPs, Returnees

Bought with cash from market Main source of food:

Reason for lack of market access: NA



Mabior Apang

SOUTH SUDAN

2019-04-29

Location SSID: ssid SS0801 0004

Postcode: SS080104

Accessibility: Accessible by car

Community Leader: Yes

Registration: No

Who is being registered: NA



Returnees (abroad)

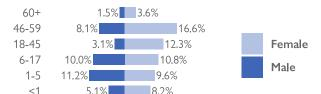
No. IDPs: 928 Households: 254

Reason for displacement: Conflict

Origin of largest IDP group: Warrap, Gogrial East

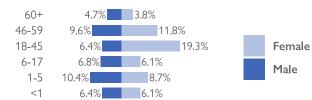
Origin of 2nd largest IDP group:

Warrap, Gogrial East



No. returnees: 425 Households: 85

Reason for displacement: Conflict



Mobility (IDPs)

Date of arrival of first IDP group: 2018-02-06 Date of arrival of last IDP group:

Have the IDPs been displaced previously?

Three main reasons preventing the majority of IDPs from returning:

Accessibility, Lack of food, No livelihood

Mobility (returnees)

Date of return of first returnee group: 2019-01-30 Date of return of last returnee group: 2019-05-27

Are there people displaced from this village / neighbourhood who have not returned yet?

Special needs

No. pregnant women: No. breastfeeding mothers: 100

Total number of individuals with special needs: 108

Special needs include pregnant and breastfeeding women, separated, orphaned and unaccompanied children, persons with mental or physical disabilities, persons with chronic diseases or serious medical conditions and old people without caregivers.

Protection

Main security provider in the village / neighbourhood: Local Authorities

Health

Most common concern: Respiratory infections Main provider: Government

Education

Type of facility: Formal Primary Education



Mabior Apang (ssid_SS0801_0004) Warrap, Gogrial East



Distance from main water source

>20 min walking

Water fit for human drinking

No

People feel safe collecting water

No



% collapsed or in danger of shelters*

Unknown Not reported

Average occupants

Unknown Not reported

Market access (NFIs)

Yes



Conditions of most latrines

Unknown Not reported

Evidence of open defecation

Yes

Hygiene promotion campaign

No



Access to food

Yes offsite

Frequency of food assistance

Unknown

Not reported

Market access (food)

Yes



Separate male / female latrines

Unknown Not reported

Toilets / bathrooms lock from inside

Unknown

Not reported

Lighting around all toilets / bathrooms

Unknown

Not reported



Access to health facility

Yes

Distance from health facility

On-site (>3 km)

Exclusion from health services

None

Shelter / NFIs

Main shelter type:

Three most needed NFIs:



Security provided at location

Yes

Conflict-related incidents

Yes

Areas avoided by women / girls

No



Access to primary education

Yes

Distance to nearest education facility

3-5 km

% children attending primary education

Community structure (school, church, public building)

Poles, Rope, Grass

25-50%

*The share of collapsed and in danger of collapse shelters in the figure above refers to IDP/returnee shelters only.

WASH

Connections to functioning pipelines: No Main water purification method: Filtering Main water source for cooking / washing: Hand Pumps Main water source for drinking: Hand Pumps

No. functioning boreholes:

Complaints about drinking water quality:

Main problem with water: Insufficient amount

Type of toilet: Open defecation No. garbage disposal points:

Main garbage disposal method: Burning Is solid waste a problem? Yes

Non-functioning: 1

Food

Groups struggling most with food access:

IDPs, Returnees, Host community

Cultivation/Sale of livestock Main source of food:

Shelter mat. available from local market: Poles, Rope, Grass

Reason for lack of market access:

Kitchen sets, Bedding sets, Hygiene kits

Shelter materials available in nature:

14



Mading Biong



2019-05-03

77.9%

Location SSID: ssid SS0801 0005

Postcode: SS080104

Accessibility: Accessible by other means of transport

Community Leader: Yes

Registration: Yes, paper-based

Who is being registered: IDPs, returnees and host community



IDPs (not prev. abroad)

IDPs (prev. abroad)

Returnees (internal)

Returnees (abroad)

Date of arrival of last IDP group:

8.5%

0.0%

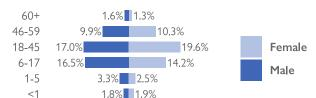
No. IDPs: 1143 Households: 249

Reason for displacement: Conflict

Origin of largest IDP group: Warrap, Gogrial East

Origin of 2nd largest IDP group:

Warrap, Gogrial East



No. returnees: 325 Households: 65

Reason for displacement: Conflict



Mobility (IDPs)

Date of arrival of first IDP group: 2018-04-14

Have the IDPs been displaced previously?

Three main reasons preventing the majority of IDPs from returning:

Accessibility, Lack of food, No livelihood

Mobility (returnees)

Date of return of first returnee group: NA

Date of return of last returnee group: 2019-03-23

Are there people displaced from this village / neighbourhood who have not returned yet?

Special needs

No. pregnant women:

No. breastfeeding mothers:

19

Total number of individuals with special needs:

39

Special needs include pregnant and breastfeeding women, separated, orphaned and unaccompanied children, persons with mental or physical disabilities, persons with chronic diseases or serious medical conditions and old people without caregivers.

Protection

Main security provider in the village / neighbourhood: Police militia

Health

Most common concern: Malaria Main provider: Government

Education

Temporary Learning Spaces Type of facility:



Mading Biong (ssid_SS0801_0005) Warrap, Gogrial East



Distance from main water source

>20 min walking

Water fit for human drinking

No

People feel safe collecting water

Yes



% collapsed or in danger of shelters*

Unknown Not reported

Average occupants

Unknown Not reported

Market access (NFIs)

No



Conditions of most latrines

Unknown

Not reported

Evidence of open defecation

Yes

Hygiene promotion campaign

No



Access to food

Yes offsite

Frequency of food assistance

Unknown

Not reported

Market access (food)

Yes



Separate male / female latrines

Unknown

Not reported
Toilets / bathrooms lock from inside

Unknown

Not reported

Lighting around all toilets / bathrooms

Unknown

Not reported



Access to health facility

Yes

Distance from health facility

Off-site (>3 km)

Exclusion from health services

None



Security provided at location

Yes

Conflict-related incidents

Yes

Areas avoided by women / girls

No



Access to primary education

Yes

Distance to nearest education facility

3-5 km

% children attending primary education

51-75%

*The share of collapsed and in danger of collapse shelters in the figure above refers to IDP/returnee shelters only.

WASH

Connections to functioning pipelines: No
Main water purification method: Filtering

Main water source for cooking / washing: Hand Pumps
Main water source for drinking: Hand Pumps

No. functioning boreholes: 4 Non-functioning: 0

Complaints about drinking water quality: Ye

Main problem with water: Insufficient amount

Type of toilet: Open defecation No. garbage disposal points:

Main garbage disposal method: Burning Is solid waste a problem? Yes

Shelter / NFIs

Main shelter type: Community structure (school, church, public building)

Shelter materials available in nature: Poles, Rope, Grass Shelter mat. available from local market: Poles, Rope, Grass

Three most needed NFIs:

Emergency shelter kits, Kitchen sets, Mosquito nets

Food

Groups struggling most with food access:

IDPs, Returnees

Main source of food: Bought with cash from market

Reason for lack of market access: NA



Mayom Biong



Location SSID: ssid SS0801 0009

Postcode: SS080104

Accessibility: Accessible by other means of transport

Community Leader: Yes

Registration: Yes, paper-based

Who is being registered: IDPs and returnees



2019-04-30

0.0%

72.4%

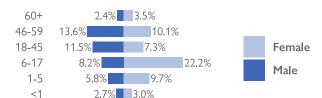
No. IDPs: 2029 Households: 386

Reason for displacement: Conflict

Origin of largest IDP group: Warrap, Gogrial East

Origin of 2nd largest IDP group:

Warrap, Gogrial East



No. returnees: 775 Households: 135

Reason for displacement: Conflict



Mobility (IDPs)

Date of arrival of first IDP group: 2019-04-11

Have the IDPs been displaced previously?

Three main reasons preventing the majority of IDPs from returning:

Lack of food, House damaged/destroyed, No livelihood

Mobility (returnees)

Date of return of first returnee group: 2019-03-05 Date of return of last returnee group: 2019-05-15

IDPs (not prev. abroad)

IDPs (prev. abroad)

Returnees (internal)

Returnees (abroad)

Date of arrival of last IDP group:

Are there people displaced from this village / neighbourhood who have not returned yet?

Special needs

No. pregnant women: No. breastfeeding mothers:

Total number of individuals with special needs: 111

Special needs include pregnant and breastfeeding women, separated, orphaned and unaccompanied children, persons with mental or physical disabilities, persons with chronic diseases or serious medical conditions and old people without caregivers.

Protection

Main security provider in the village / neighbourhood: Police militia

Health

Most common concern: Malaria Main provider: Government

Education

Type of facility: Formal Primary Education



Mayom Biong (ssid_SS0801_0009) Warrap, Gogrial East



Distance from main water source

>20 min walking

Water fit for human drinking

No

People feel safe collecting water

Yes



% collapsed or in danger of shelters*

>75%

Average occupants

5-6

Market access (NFIs)

No



Conditions of most latrines

Unknown

Not reported

Evidence of open defecation

Yes

Hygiene promotion campaign

No



Access to food

Yes offsite

Frequency of food assistance

Unknown

Not reported

Market access (food)

Yes



Separate male / female latrines

Unknown

Not reported
Toilets / bathrooms lock from inside

Unknown

Not reported

Lighting around all toilets / bathrooms

Unknown

Not reported



Access to health facility

Yes

Distance from health facility

Off-site (>3 km)

Exclusion from health services

None



Security provided at location

Yes

Conflict-related incidents

Yes

Areas avoided by women / girls

Yes



Access to primary education

Yes

Distance to nearest education facility

3-5 km

% children attending primary education

25-50%

*The share of collapsed and in danger of collapse shelters in the figure above refers to IDP/returnee shelters only.

WASH

Connections to functioning pipelines: No

Main water purification method: Filtering

Main water source for cooking / washing: Hand Pumps
Main water source for drinking: Hand Pumps

No. functioning boreholes: 4 Non-functioning: 1

Complaints about drinking water quality: Yes

Main problem with water: Insufficient amount

Type of toilet: Open defecation No. garbage disposal points:

Main garbage disposal method: Burning Is solid waste a problem? No

Shelter / NFIs

Main shelter type: Community structure (school, church, public building)

Shelter materials available in nature: Poles, Rope, Grass Shelter mat. available from local market: Poles, Rope, Grass

Three most needed NFIs:

Kitchen sets, Bedding sets, Hygiene kits

Food

Groups struggling most with food access:

IDPs, Returnees

Main source of food:

Cultivation/Sale of livestock

Reason for lack of market access:

NΑ

Warrap, Gogrial East, Pathoun East [GPS 8.272339, 28.533032]



Wunlit



Location SSID: ssid_SS0801_0014

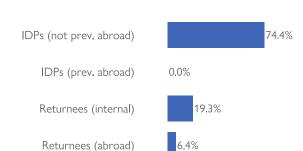
Postcode: SS080104

Accessibility: Accessible by car

Community Leader: Yes

Registration: Yes, paper-based

Who is being registered: IDPs, returnees and host community

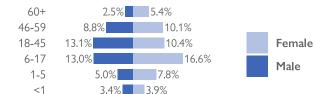


No. IDPs: 795 Households: 159

Reason for displacement: Conflict

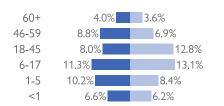
Origin of largest IDP group: Warrap, Gogrial East Origin of 2nd largest IDP group:

Warrap, Gogrial East



No. returnees: 274 Households: 55

Reason for displacement: Conflict





Mobility (IDPs)

Date of arrival of first IDP group: 2018-04-11 Date of arrival of last IDP group: 2019-05-10

Have the IDPs been displaced previously?

Three main reasons preventing the majority of IDPs from returning:

Lack of food, House damaged/destroyed, Lack of safety

Mobility (returnees)

Date of return of first returnee group: 2018-03-31 Date of return of last returnee group: 2019-04-01

Are there people displaced from this village / neighbourhood who have not returned yet?

Yes

Special needs

No. pregnant women: 83 No. breastfeeding mothers: 83

Total number of individuals with special needs: 199

Special needs include pregnant and breastfeeding women, separated, orphaned and unaccompanied children, persons with mental or physical disabilities, persons with chronic diseases or serious medical conditions and old people without caregivers.

Protection

Main security provider in the village / neighbourhood: Local Authorities

Health

Most common concern: Malaria Main provider: Government

Education

Type of facility: Formal Primary Education



Wunlit (ssid_SS0801_0014) Warrap, Gogrial East



Distance from main water source

>20 min walking

Water fit for human drinking

No

People feel safe collecting water

Yes



% collapsed or in danger of shelters*

Unknown Not reported

Average occupants

Unknown Not reported

Market access (NFIs)

Yes



Conditions of most latrines

Unknown
Not reported

Evidence of open defecation

Yes

Hygiene promotion campaign

No



Access to food

Yes offsite

Frequency of food assistance

Unknown

Not reported

Market access (food)

Yes



Separate male / female latrines

Unknown

Not reported
Toilets / bathrooms lock from inside

Unknown

Not reported

Lighting around all toilets / bathrooms

Unknown

Not reported



Access to health facility

Yes

Distance from health facility

Off-site (>3 km)

Exclusion from health services

None



Security provided at location

Yes

Conflict-related incidents

Yes

Areas avoided by women / girls

No



Access to primary education

Yes

Distance to nearest education facility

6-10 km

% children attending primary education

25-50%

*The share of collapsed and in danger of collapse shelters in the figure above refers to IDP/returnee shelters only.

WASH

Connections to functioning pipelines: No
Main water purification method: Filtering
Main water source for cooking / washing: Hand Pu

Main water source for cooking / washing: Hand Pumps
Main water source for drinking: Hand Pumps

No. functioning boreholes: 2 Non-functioning: 0

Complaints about drinking water quality: Ye

Main problem with water: Insufficient amount

Type of toilet: Open defecation No. garbage disposal points:

Main garbage disposal method: Burning Is solid waste a problem? No

Shelter / NFIs

Main shelter type: Community structure (school, church, public building)

Shelter materials available in nature: Poles, Rope, Grass Shelter mat. available from local market: Poles, Rope, Grass

Three most needed NFIs:

Emergency shelter kits, Kitchen sets, Bedding sets

Food

Groups struggling most with food access:

IDPs, Returnees

Main source of food: Bought with cash from market

Reason for lack of market access: NA



Yiik Adoor



77.9%

Location SSID: ssid_SS0801_0016

Postcode: SS080104

IDPs (prev. abroad) 0.0%

Community Leader: Yes

Returnees (internal)

Registration: Yes, paper-based

Returnees (abroad)

IDPs (not prev. abroad)

10.2%

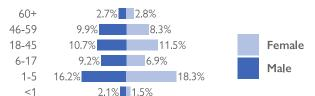
No. IDPs: 2289 Households: 457

Reason for displacement: Conflict

Origin of largest IDP group: Warrap, Gogrial East

Origin of 2nd largest IDP group:

Warrap, Gogrial East



No. returnees: 650 Households: 130

Reason for displacement: Conflict





Mobility (IDPs)

Accessibility: Accessible by other means of transport

Who is being registered: IDPs, returnees and host community

Date of arrival of first IDP group: 2018-03-01

Date of arrival of last IDP group:

2019-04-09

Have the IDPs been displaced previously?

Three main reasons preventing the majority of IDPs from returning:

Lack of food, House damaged/destroyed, Lack of safety

Mobility (returnees)

Date of return of first returnee group: 2018-03-11

Date of return of last returnee group: 2019-04-29

Are there people displaced from this village / neighbourhood who have not returned yet?

Special needs

No. pregnant women:

32

No. breastfeeding mothers:

49

Total number of individuals with special needs: 104

Special needs include pregnant and breastfeeding women, separated, orphaned and unaccompanied children, persons with mental or physical disabilities, persons with chronic diseases or serious medical conditions and old people without caregivers.

Protection

Main security provider in the village / neighbourhood: Police militia

Health

Most common concern: Malaria Main provider: Government

Education

Type of facility: Formal Primary Education



Yiik Adoor (ssid SS0801 0016) Warrap, Gogrial East



Distance from main water source

>20 min walking

Water fit for human drinking

No

People feel safe collecting water

Yes



% collapsed or in danger of shelters*

>75%

Average occupants

5-6

Market access (NFIs)

Yes



Conditions of most latrines

Unknown

Not reported

Evidence of open defecation

Yes

Hygiene promotion campaign

No



Access to food

Yes offsite

Frequency of food assistance

Unknown Not reported

Market access (food)

Yes

Separate male / female latrines

Unknown

Not reported

Toilets / bathrooms lock from inside

Unknown

Not reported

Lighting around all toilets / bathrooms

Unknown

Not reported



Access to health facility

Yes

Distance from health facility

Off-site (<3 km)

Exclusion from health services

None



Security provided at location

Yes

Conflict-related incidents

Yes

Areas avoided by women / girls

No



Access to primary education

Yes

Distance to nearest education facility

3-5 km

% children attending primary education

25-50%

*The share of collapsed and in danger of collapse shelters in the figure above refers to IDP/returnee shelters only.

WASH

Connections to functioning pipelines: No

Main water purification method: Boiling

Main water source for cooking / washing: Hand Pumps Main water source for drinking: Hand Pumps

No. functioning boreholes:

Complaints about drinking water quality:

Main problem with water: Insufficient amount

Type of toilet: Open defecation No. garbage disposal points:

Main garbage disposal method: Burning Non-functioning: 3

Is solid waste a problem? No

Food

Groups struggling most with food access:

Reason for lack of market access: NA

Shelter / NFIs

Main shelter type: Community structure (school, church, public building)

Shelter materials available in nature: Poles, Rope, Grass Shelter mat. available from local market: Poles, Rope, Grass

Three most needed NFIs:

Main source of food:

Emergency shelter kits, Kitchen sets, Bedding sets

IDPs. Returnees

Bought with cash from market



Luonyaker



Location SSID: ssid SS0801 0003

Postcode: SS080105

Accessibility: Accessible by foot

Community Leader: Yes

Registration: Yes, paper-based

Who is being registered: IDPs, returnees and host community



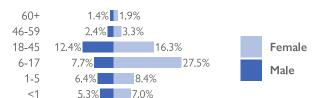
No. IDPs: 582 Households: 94

Reason for displacement: Conflict

Origin of largest IDP group: Warrap, Gogrial East

Origin of 2nd largest IDP group:

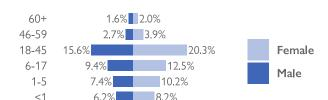
Warrap, Gogrial East



No. returnees: 256

Households: 48

Reason for displacement: Conflict



Mobility (IDPs)

Date of arrival of first IDP group: 2014-06-07

Date of arrival of last IDP group:

2017-04-08

Have the IDPs been displaced previously?

Three main reasons preventing the majority of IDPs from returning:

Accessibility, Lack of food, Lack of safety

Mobility (returnees)

Date of return of first returnee group: 2017-05-14

Date of return of last returnee group: 2018-09-07

Are there people displaced from this village / neighbourhood who have not returned yet? Yes

Special needs

No. pregnant women:

50

No. breastfeeding mothers:

Total number of individuals with special needs: 213

Special needs include pregnant and breastfeeding women, separated, orphaned and unaccompanied children, persons with mental or physical disabilities, persons with chronic diseases or serious medical conditions and old people without caregivers.

Protection

Main security provider in the village / neighbourhood: Local Authorities

Health

Most common concern: Malaria Main provider: NGO/INGO

Education

Temporary Learning Spaces Type of facility:



Luonyaker (ssid_SS0801_0003) Warrap, Gogrial East



Distance from main water source

>20 min walking

Water fit for human drinking

Yes

People feel safe collecting water

Yes



% collapsed or in danger of shelters*

Unknown Not reported

Average occupants

Unknown

Not reported

Market access (NFIs)

Yes



Conditions of most latrines

Unknown Not reported

Evidence of open defecation

Yes

Hygiene promotion campaign

Yes



Access to food

Yes onsite

Frequency of food assistance

Unknown

Not reported

Market access (food)

No



Separate male / female latrines

Unknown

Not reported
Toilets / bathrooms lock from inside

Unknown

Not reported

Lighting around all toilets / bathrooms

Unknown

Not reported



Access to health facility

Yes

Distance from health facility

Off-site (<3 km)

Exclusion from health services

None



Security provided at location

Yes

Conflict-related incidents

No

Areas avoided by women / girls

No



Access to primary education

Yes

Distance to nearest education facility

1-2 km

% children attending primary education

25-50%

*The share of collapsed and in danger of collapse shelters in the figure above refers to IDP/returnee shelters only.

WASH

Connections to functioning pipelines: No

Main water purification method: Tablets

Main water source for cooking / washing: Hand Pumps
Main water source for drinking: Hand Pumps

No. functioning boreholes: 1 Non-functioning: 3

Complaints about drinking water quality: Ye

Main problem with water: Long queue

Type of toilet: Open defecation No. garbage disposal points:

Main garbage disposal method: No waste disposal Is solid waste a problem? Yes

Shelter / NFIs

Main shelter type: Tukul

Shelter materials available in nature: Poles, Rope, Grass Shelter mat. available from local market: Poles, Rope, Grass

Three most needed NFIs:

Emergency shelter kits, Bedding sets, Mosquito nets

Food

Groups struggling most with food access:

IDPs, Returnees, Host community

Main source of food: Cultivation/Sale of livestock

Reason for lack of market access: Distance

Warrap, Gogrial East, Pathoun West [GPS 8.083406, 28.134459]



Matiel



2019-05-20

Location SSID: ssid SS0801 0008

Postcode: SS080105

Accessibility: Accessible by car

Community Leader: Yes

Registration: Yes, paper-based

Who is being registered: IDPs and returnees

68.7% IDPs (not prev. abroad) IDPs (prev. abroad) 0.0% 25.5% Returnees (internal)

Returnees (abroad)

5.8%

25

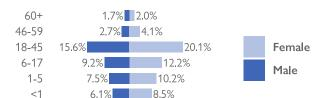
No. IDPs: 294 Households: 46

Reason for displacement: Conflict

Origin of largest IDP group: Warrap, Gogrial East

Origin of 2nd largest IDP group:

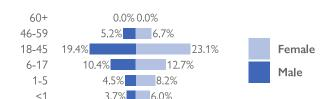
Warrap, Gogrial East



No. returnees: 134

Households: 18

Reason for displacement: Conflict



Mobility (IDPs)

Date of arrival of first IDP group: Date of arrival of last IDP group: 2017-04-27

Have the IDPs been displaced previously?

Three main reasons preventing the majority of IDPs from returning:

Lack of food, House damaged/destroyed, Lack of safety

Mobility (returnees)

Date of return of first returnee group: 2017-03-02 Date of return of last returnee group: 2018-04-25

Are there people displaced from this village / neighbourhood who have not returned yet? Yes

Special needs

No. pregnant women: 15 No. breastfeeding mothers:

Total number of individuals with special needs: 152

Special needs include pregnant and breastfeeding women, separated, orphaned and unaccompanied children, persons with mental or physical disabilities, persons with chronic diseases or serious medical conditions and old people without caregivers.

Protection

Main security provider in the village / neighbourhood: Police militia

Health

Most common concern: Malaria Main provider: Government

Education

Type of facility: Formal Primary Education



Matiel (ssid_SS0801_0008) Warrap, Gogrial East



Distance from main water source

>20 min walking

Water fit for human drinking

No

People feel safe collecting water

Yes



% collapsed or in danger of shelters*

Unknown Not reported

Average occupants

Unknown Not reported

Market access (NFIs)

No



Conditions of most latrines

Unknown
Not reported

Evidence of open defecation

Yes

Hygiene promotion campaign

Yes



Access to food

Yes offsite

Frequency of food assistance

Unknown

Not reported

Market access (food)

Yes



Separate male / female latrines

Unknown Not reported

Toilets / bathrooms lock from inside

Unknown

Not reported

Lighting around all toilets / bathrooms

Unknown

Not reported



Access to health facility

Yes

Distance from health facility

Off-site (>3 km)

Exclusion from health services

None



Security provided at location

Yes

Conflict-related incidents

Yes

Areas avoided by women / girls

No



Access to primary education

Yes

Distance to nearest education facility

3-5 km

% children attending primary education

25-50%

*The share of collapsed and in danger of collapse shelters in the figure above refers to IDP/returnee shelters only.

WASH

Connections to functioning pipelines: No

Main water purification method: Boiling

Main water source for cooking / washing: Hand Pumps
Main water source for drinking: Hand Pumps

No. functioning boreholes: 3 Non-functioning: 2

Complaints about drinking water quality: Ye

Main problem with water: Insufficient amount

Type of toilet: Open defecation No. garbage disposal points:

Main garbage disposal method: Burning Is solid waste a problem? No

Shelter / NFIs

Main shelter type: Tukul

Shelter materials available in nature: Poles, Rope, Grass Shelter mat. available from local market: Poles, Rope, Grass

Three most needed NFIs:

Kitchen sets, Bedding sets, Hygiene kits

Food

Groups struggling most with food access:

IDPs, Returnees

Main source of food: Cultivation/Sale of livestock

Reason for lack of market access: NA



Riang Alek



Location SSID: ssid SS0801 0012

Postcode: SS080105

Accessibility: Accessible by other means of transport

Community Leader: Yes

Registration: Yes, paper-based

Who is being registered: IDPs and returnees

IDPs (not prev. abroad)

IDPs (prev. abroad)

0.0%

Returnees (internal)

55.4%

2017-01-11

31.9%

Returnees (abroad)

Date of arrival of last IDP group:

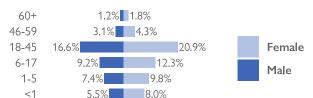
No. IDPs: 163 Households: 32

Reason for displacement: Conflict

Origin of largest IDP group: Warrap, Gogrial East

Origin of 2nd largest IDP group:

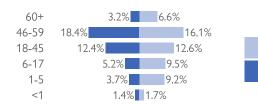
Warrap, Gogrial East



No. returnees: 348

Households: 63

Reason for displacement: Conflict



Mobility (IDPs)

Date of arrival of first IDP group: 2014-01-22

Have the IDPs been displaced previously?

Three main reasons preventing the majority of IDPs from returning:

Lack of food, House damaged/destroyed, Lack of safety

Mobility (returnees)

Date of return of first returnee group: 2018-04-25

Date of return of last returnee group: 2019-01-26

Are there people displaced from this village / neighbourhood who have not returned yet?

Special needs

No. pregnant women:

34

No. breastfeeding mothers:

34

Total number of individuals with special needs: 192

Special needs include pregnant and breastfeeding women, separated, orphaned and unaccompanied children, persons with mental or physical disabilities, persons with chronic diseases or serious medical conditions and old people without caregivers.

Protection

Main security provider in the village / neighbourhood: NA

Health

Female

Male

Most common concern:

Malaria

Main provider: NA

Education

Type of facility: Formal Primary Education

Availability of learning supplies:

No

Availability of teachers:

No



Riang Alek (ssid_SS0801_0012) Warrap, Gogrial East



Distance from main water source

>20 min walking

Water fit for human drinking

No

People feel safe collecting water

No



% collapsed or in danger of shelters*

Unknown Not reported

Average occupants

Unknown
Not reported

Market access (NFIs)

No



Conditions of most latrines

Unknown Not reported

Evidence of open defecation

Yes

Hygiene promotion campaign

Yes



Access to food

Yes offsite

Frequency of food assistance

Unknown

Not reported

Market access (food)

Yes



Separate male / female latrines

Unknown

Not reported
Toilets / bathrooms lock from inside

Unknown

Not reported

Lighting around all toilets / bathrooms

Unknown

Not reported



Access to health facility

No

Distance from health facility

Unknown

Not reported

Exclusion from health services

Unknown

Not reported



Security provided at location

No

Conflict-related incidents

Yes

Areas avoided by women / girls

No



Access to primary education

Yes

Distance to nearest education facility

3-5 km

% children attending primary education

25-50%

*The share of collapsed and in danger of collapse shelters in the figure above refers to IDP/returnee shelters only.

Hand Pumps

WASH

Connections to functioning pipelines: No

Main water purification method: Filtering

Main water source for cooking / washing: Hand Pumps

No. functioning boreholes: 0 Non-functioning: 0

Complaints about drinking water quality: Yes

Main water source for drinking:

Main problem with water: Insufficient amount

Type of toilet: Open defecation No. garbage disposal points:

Main garbage disposal method: Burning Is solid waste a problem? No

Shelter / NFIs

Main shelter type: Community structure (school, church, public building)

Shelter materials available in nature: Poles, Rope, Grass Shelter mat. available from local market: Poles, Rope, Grass

Three most needed NFIs:

Emergency shelter kits, Kitchen sets, Bedding sets

Food

Groups struggling most with food access:

IDPs, Returnees

Main source of food: Cultivation/Sale of livestock

Reason for lack of market access: NA

Warrap, Gogrial East, Pathoun West [GPS 7.996031, 28.172682]



Wut-ngot



2019-01-06

Location SSID: ssid_SS0801_0015

Postcode: SS080105

Accessibility: Accessible by car

Community Leader: Yes

Registration: Yes, paper-based

Who is being registered: IDPs only

1	00%
0%	
0%	
	0%

0%

Returnees (abroad)

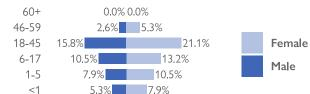
No. IDPs: 38 Households: 6

Reason for displacement: Conflict

Origin of largest IDP group: Warrap, Gogrial East

Origin of 2nd largest IDP group:

Warrap, Gogrial East



No. returnees: 0 Households: 0

Reason for displacement: NA

Mobility (IDPs)

Date of arrival of first IDP group: 2016-06-11 Date of arrival of last IDP group:

Have the IDPs been displaced previously?

Three main reasons preventing the majority of IDPs from returning:

Accessibility, Lack of food, Lack of safety

Mobility (returnees)

Date of return of first returnee group: NA Date of return of last returnee group: NA

Are there people displaced from this village / neighbourhood who have not returned yet?

Special needs

No. pregnant women: 8 No. breastfeeding mothers: 8

Total number of individuals with special needs: 77

Special needs include pregnant and breastfeeding women, separated, orphaned and unaccompanied children, persons with mental or physical disabilities, persons with chronic diseases or serious medical conditions and old people without caregivers.

Protection

Main security provider in the village / neighbourhood: Local Authorities

Health

Most common concern: Malaria Main provider: NGO/INGO

Education

Type of facility: Formal Primary Education



Wut-ngot (ssid_SS0801_0015) Warrap, Gogrial East



Distance from main water source

<20 min walking

Water fit for human drinking

No

People feel safe collecting water

Yes



% collapsed or in danger of shelters*

Unknown Not reported

Average occupants

Unknown Not reported

Market access (NFIs)

Yes



Conditions of most latrines

Unknown Not reported

Evidence of open defecation

Yes

Hygiene promotion campaign

Yes



Access to food

Yes offsite

Frequency of food assistance

Once a month

Market access (food)

Yes



Separate male / female latrines

Unknown

Not reported Toilets / bathrooms lock from inside

Unknown

Not reported

Lighting around all toilets / bathrooms

Unknown

Not reported



Access to health facility

Yes

Distance from health facility

Off-site (>3 km)

Exclusion from health services

None



Security provided at location

Yes

Conflict-related incidents

Yes

Areas avoided by women / girls

No



Access to primary education

Yes

Distance to nearest education facility

3-5 km

% children attending primary education

IDPs, Host community

<25%

*The share of collapsed and in danger of collapse shelters in the figure above refers to IDP/returnee shelters only.

WASH

Connections to functioning pipelines: No

Main water purification method: Boiling

Main water source for cooking / washing: Hand Pumps Main water source for drinking: Hand Pumps

No. functioning boreholes: Non-functioning: 1

Complaints about drinking water quality: Main problem with water: Too far

Type of toilet: Open defecation No. garbage disposal points:

Main garbage disposal method: Burning

Is solid waste a problem? No

Shelter / NFIs

Main shelter type: Tukul

Shelter materials available in nature: Poles, Rope, Grass Shelter mat. available from local market: Poles, Rope, Grass

Three most needed NFIs:

Main source of food:

Emergency shelter kits, Kitchen sets, Mosquito nets

Food

Groups struggling most with food access:

Cash assistance

Reason for lack of market access:

30

Warrap, Gogrial East, Toch East [GPS 8.32002, 28.459947]



Maliai



Location SSID: ssid SS0801 0021

Postcode: SS080106

Accessibility: Accessible by foot

Community Leader: Yes

Registration: Yes, paper-based

Who is being registered: IDPs, returnees and host community

IDPs (not prev. abroad)



IDPs (prev. abroad)

0.0%

Returnees (internal)

77.3%

2019-04-26

Returnees (abroad)

Date of arrival of last IDP group:

0.0%

No. IDPs: 329 Households: 74

Reason for displacement: Conflict

Origin of largest IDP group: Warrap, Gogrial East

Origin of 2nd largest IDP group:

NA. NA



No. returnees: 1120

Households: 240

Reason for displacement: Conflict





Female

Mobility (IDPs)

Date of arrival of first IDP group: 2019-03-18

Have the IDPs been displaced previously?

Three main reasons preventing the majority of IDPs from returning:

Accessibility, House damaged/destroyed, Lack of safety

Mobility (returnees)

Date of return of first returnee group: 2019-05-01

Date of return of last returnee group: 2019-05-10

Are there people displaced from this village / neighbourhood who have not returned yet?

Special needs

No. pregnant women:

66

Total number of individuals with special needs: 320 No. breastfeeding mothers: 66

Special needs include pregnant and breastfeeding women, separated, orphaned and unaccompanied children, persons with mental or physical disabilities, persons with chronic diseases or serious medical conditions and old people without caregivers.

Protection

Main security provider in the village / neighbourhood: Local Authorities

Health

Main provider: NGO/INGO Most common concern: Malaria

Education

Type of facility: Formal Primary Education



Maliai (ssid SS0801 0021) Warrap, Gogrial East



Distance from main water source

>20 min walking

Water fit for human drinking

No

People feel safe collecting water

No



% collapsed or in danger of shelters*

Unknown Not reported

Average occupants

Unknown Not reported

Market access (NFIs)

No



Conditions of most latrines

Unknown

Not reported

Evidence of open defecation

Yes

Hygiene promotion campaign

No



Access to food

Yes offsite

Frequency of food assistance

Unknown

Not reported

Market access (food)

Yes



Separate male / female latrines

Unknown

Not reported

Toilets / bathrooms lock from inside

Unknown

Not reported

Lighting around all toilets / bathrooms

Unknown

Not reported



Access to health facility

Yes

Distance from health facility

Off-site (>3 km)

Exclusion from health services

None



Security provided at location

Yes

Conflict-related incidents

Yes

Areas avoided by women / girls

Yes



Access to primary education

Yes

Distance to nearest education facility

3-5 km

% children attending primary education

25-50%

*The share of collapsed and in danger of collapse shelters in the figure above refers to IDP/returnee shelters only.

WASH

Connections to functioning pipelines: No

Main water purification method: Filtering

Main water source for cooking / washing: Hand Pumps Main water source for drinking: Hand Pumps

No. functioning boreholes: Non-functioning: 2

Complaints about drinking water quality:

Main problem with water: Too far

Type of toilet: Open defecation No. garbage disposal points:

Main garbage disposal method: Burning

Is solid waste a problem? Yes

Shelter / NFIs

Main shelter type: Community structure (school, church, public building)

Shelter materials available in nature: Poles, Rope, Grass Shelter mat. available from local market: Poles, Rope, Grass

Three most needed NFIs:

Emergency shelter kits, Kitchen sets, Hygiene kits

Food

Groups struggling most with food access:

IDPs, Returnees, Host community

Cultivation/Sale of livestock Main source of food:

Reason for lack of market access: NA

Warrap, Gogrial East, Toch East [GPS 8.724084, 28.693364]



Nyangdit



Location SSID: ssid_SS0801_0017

Postcode: SS080106

Accessibility: Accessible by car

Community Leader: Yes

Registration: Yes, paper-based

Who is being registered: IDPs only

IDPs (not prev. abroad)

IDPs (prev. abroad)

Returnees (internal)

0%

0%

Returnees (abroad)

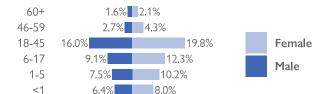
No. IDPs: 187 Households: 28

Reason for displacement: Conflict

Origin of largest IDP group: Warrap, Gogrial East

Origin of 2nd largest IDP group:

Warrap, Gogrial East



No. returnees: 0

Households: 0

Reason for displacement: NA

Mobility (IDPs)

Date of arrival of first IDP group: 2019-02-15 Date of arrival of last IDP group: 2019-04-30

Have the IDPs been displaced previously?

Three main reasons preventing the majority of IDPs from returning:

Lack of food, No livelihood

Mobility (returnees)

Date of return of first returnee group: NA Date of return of last returnee group: NA

Are there people displaced from this village / neighbourhood who have not returned yet?

Special needs

No. pregnant women: 15 No. breastfeeding mothers: 21

Total number of individuals with special needs: 36

Special needs include pregnant and breastfeeding women, separated, orphaned and unaccompanied children, persons with mental or physical disabilities, persons with chronic diseases or serious medical conditions and old people without caregivers.

Protection

Main security provider in the village / neighbourhood: Local Authorities

Health

Most common concern: Malaria Main provider: Government

Education

Type of facility: Formal Primary Education



Nyangdit (ssid_SS0801_0017) Warrap, Gogrial East



Distance from main water source

>20 min walking

Water fit for human drinking

No

People feel safe collecting water

Yes



% collapsed or in danger of shelters*

Unknown Not reported

Average occupants

Unknown Not reported

Market access (NFIs)

Yes



Conditions of most latrines

Unknown Not reported

Evidence of open defecation

Yes

Hygiene promotion campaign

Yes



Access to food

Yes offsite

Frequency of food assistance

Unknown Not reported

Market access (food)

Yes



Separate male / female latrines

Unknown Not reported

Toilets / bathrooms lock from inside

Unknown

Not reported Lighting around all toilets / bathrooms

> Unknown Not reported



Access to health facility

Yes

Distance from health facility

On-site (>3 km)

Exclusion from health services

None

Shelter / NFIs

Main shelter type:

Three most needed NFIs:



Security provided at location

Yes

Conflict-related incidents

Yes

Areas avoided by women / girls

No



Access to primary education

Yes

Distance to nearest education facility

3-5 km

% children attending primary education

Community structure (school, church, public building)

Poles, Rope, Grass

25-50%

*The share of collapsed and in danger of collapse shelters in the figure above refers to IDP/returnee shelters only.

WASH

Connections to functioning pipelines: No Main water purification method: Filtering Main water source for cooking / washing: Hand Pumps Main water source for drinking: Hand Pumps

No. functioning boreholes:

Complaints about drinking water quality:

Main problem with water: Insufficient amount

Type of toilet: Open defecation No. garbage disposal points:

Main garbage disposal method: Burning Is solid waste a problem? No

Non-functioning: 2

Food

Groups struggling most with food access: IDPs, Host community

Emergency shelter kits, Kitchen sets, Hygiene kits

Bought with cash from market Main source of food:

Shelter mat. available from local market: Poles, Rope, Grass

Reason for lack of market access: NA

Shelter materials available in nature:

34

Warrap, Gogrial East, Toch East [GPS 8.32, 28.46]



Tap



Location SSID: ssid_SS0801_0020

Postcode: SS080106

Accessibility: Accessible by foot

Community Leader: Yes

Registration: Yes, paper-based

Who is being registered: IDPs, returnees and host community

IDPs (not prev. abroad)



IDPs (prev. abroad)

0.0%

Returnees (internal)

24.4%

Returnees (abroad) 0.0%

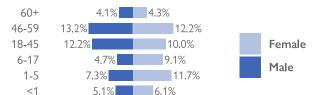
No. IDPs: 703 Households: 92

Reason for displacement: Conflict

Origin of largest IDP group: Warrap, Gogrial East

Origin of 2nd largest IDP group:

Warrap, Gogrial East



No. returnees: 227

Households: 42

Reason for displacement: Conflict



Mobility (IDPs)

Date of arrival of first IDP group: 2019-03-16 Date of arrival of last IDP group: 2019-04-29

Have the IDPs been displaced previously?

Three main reasons preventing the majority of IDPs from returning:

Accessibility, Lack of food, No livelihood

Mobility (returnees)

Date of return of first returnee group: 2019-03-20 Date of return of last returnee group: 2019-04-04

Are there people displaced from this village / neighbourhood who have not returned yet?

Special needs

No. pregnant women: 40 No. breastfeeding mothers: 30

Total number of individuals with special needs: 73

Special needs include pregnant and breastfeeding women, separated, orphaned and unaccompanied children, persons with mental or physical disabilities, persons with chronic diseases or serious medical conditions and old people without caregivers.

Protection

Main security provider in the village / neighbourhood: Local Authorities

Health

Most common concern: Respiratory infections Main provider: NGO/INGO

Education

Type of facility: Formal Primary Education

Availability of learning supplies: No Availability of teachers: Yes



Tap (ssid_SS0801_0020) Warrap, Gogrial East



Distance from main water source

>20 min walking

Water fit for human drinking

No

People feel safe collecting water

Yes



% collapsed or in danger of shelters*

Unknown Not reported

Average occupants

Unknown Not reported

Market access (NFIs)

No



Conditions of most latrines

Unknown Not reported

Evidence of open defecation

Yes

Hygiene promotion campaign

Yes



Access to food

Yes offsite

Frequency of food assistance

Unknown

Not reported

Market access (food)

Yes



Separate male / female latrines

Unknown Not reported

Toilets / bathrooms lock from inside

Unknown

Not reported

Lighting around all toilets / bathrooms

Unknown

Not reported



Access to health facility

Yes

Distance from health facility

Off-site (<3 km)

Exclusion from health services

None



Security provided at location

Yes

Conflict-related incidents

Yes

Areas avoided by women / girls

No



Access to primary education

Yes

Distance to nearest education facility

3-5 km

% children attending primary education

IDPs, Returnees, Host community

25-50%

*The share of collapsed and in danger of collapse shelters in the figure above refers to IDP/returnee shelters only.

WASH

Connections to functioning pipelines: No

Main water purification method: Filtering

Main water source for cooking / washing: Unprotected well
Main water source for drinking: Unprotected well

No. functioning boreholes: 2 Non-functioning: 2

Complaints about drinking water quality: Ye

Main problem with water: Insufficient amount

Type of toilet: Open defecation No. garbage disposal points:

Main garbage disposal method: Burning Is solid waste a problem? No

Shelter / NFIs

Main shelter type: Community structure (school, church, public building)

Shelter materials available in nature: Poles, Rope, Grass Shelter mat. available from local market: Poles, Rope, Grass

Three most needed NFIs:

Kitchen sets, Bedding sets, Hygiene kits

Food

Groups struggling most with food access:

Main source of food: Cultivation/Sale of livestock

Warrap, Gogrial East, Toch North [GPS 8.37452, 28.399752]



Ajogo



Location SSID: ssid SS0801 0001

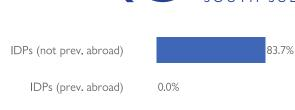
Postcode: SS080107

Accessibility: Accessible by car

Community Leader: Yes

Registration: Yes, paper-based

Who is being registered: IDPs, returnees and host community



Returnees (internal)

Returnees (abroad)

2.3%

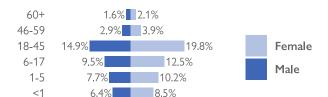
No. IDPs: 920 Households: 304

Reason for displacement: Conflict

Origin of largest IDP group: Warrap, Gogrial East

Origin of 2nd largest IDP group:

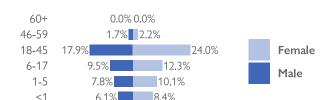
Warrap, Gogrial East



No. returnees: 179

Households: 36

Reason for displacement: Conflict



Mobility (IDPs)

Date of arrival of first IDP group: 2017-05-10

Date of arrival of last IDP group:

2019-02-09

Have the IDPs been displaced previously?

Three main reasons preventing the majority of IDPs from returning:

Lack of food, House damaged/destroyed, Lack of safety

Mobility (returnees)

Date of return of first returnee group: 2016-03-03

Date of return of last returnee group: 2019-04-10

Are there people displaced from this village / neighbourhood who have not returned yet?

Special needs

No. pregnant women:

29

No. breastfeeding mothers:

34

Total number of individuals with special needs: 169

Special needs include pregnant and breastfeeding women, separated, orphaned and unaccompanied children, persons with mental or physical disabilities, persons with chronic diseases or serious medical conditions and old people without caregivers.

Protection

Main security provider in the village / neighbourhood:

Police militia

Health

Most common concern: Diarrhea Main provider: Government

Education

Type of facility: Formal Primary Education

Availability of learning supplies: No Availability of teachers: Yes



Ajogo (ssid_SS0801_0001) Warrap, Gogrial East



Distance from main water source

>20 min walking

Water fit for human drinking

Yes

People feel safe collecting water

Yes



% collapsed or in danger of shelters*

>75%

Average occupants

5-6

Market access (NFIs)

No



Conditions of most latrines

Unknown Not reported

Evidence of open defecation

Yes

Hygiene promotion campaign

Yes



Access to food

Yes offsite

Frequency of food assistance

Once a month

Market access (food)

Yes



Separate male / female latrines

Unknown

Not reported
Toilets / bathrooms lock from inside

Unknown

Not reported

Lighting around all toilets / bathrooms

Unknown

Not reported



Access to health facility

Yes

Distance from health facility

On-site (<3 km)

Exclusion from health services

None



Security provided at location

Yes

Conflict-related incidents

Yes

Areas avoided by women / girls

No



Access to primary education

Yes

Distance to nearest education facility

3-5 km

% children attending primary education

<25%

*The share of collapsed and in danger of collapse shelters in the figure above refers to IDP/returnee shelters only.

WASH

Connections to functioning pipelines: No

Main water purification method: Boiling

Main water source for cooking / washing: Hand Pumps
Main water source for drinking: Hand Pumps

No. functioning boreholes: 3 Non-functioning: 1

Complaints about drinking water quality: Ye

Main problem with water: Insufficient amount

Type of toilet: Open defecation No. garbage disposal points:

Main garbage disposal method: Burning Is solid waste a problem? No

Shelter / NFIs

Main shelter type: Tukul

Shelter materials available in nature: Poles, Rope, Grass Shelter mat. available from local market: Poles, Rope, Grass

Three most needed NFIs:

Emergency shelter kits, Kitchen sets, Hygiene kits

Food

Groups struggling most with food access:

IDPs, Returnees, Host community

Main source of food: Food assistance Reason for lack of market access: NA

38



Mangol



Location SSID: ssid SS0801 0007

Postcode: SS080107

Accessibility: Accessible by other means of transport

Community Leader: Yes

Registration: Yes, paper-based

Who is being registered: IDPs, returnees and host community



2019-03-03

87.2%

0.0% IDPs (prev. abroad)

IDPs (not prev. abroad)

Returnees (internal)

Returnees (abroad)

2.1%

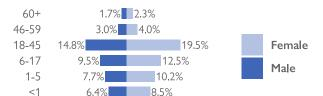
No. IDPs: 1640 Households: 328

Reason for displacement: Conflict

Origin of largest IDP group: Warrap, Gogrial East

Origin of 2nd largest IDP group:

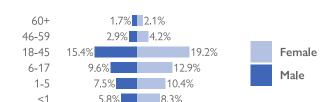
Warrap, Gogrial East



No. returnees: 240

Households: 48

Reason for displacement: Conflict



Mobility (IDPs)

Date of arrival of first IDP group: Date of arrival of last IDP group: 2016-02-01

Have the IDPs been displaced previously?

Three main reasons preventing the majority of IDPs from returning:

Accessibility, Lack of food, House damaged/destroyed

Mobility (returnees)

Date of return of first returnee group: 2017-04-09 Date of return of last returnee group: 2019-03-29

Are there people displaced from this village / neighbourhood who have not returned yet?

Special needs

No. pregnant women: No. breastfeeding mothers: 100

Total number of individuals with special needs: 194

Special needs include pregnant and breastfeeding women, separated, orphaned and unaccompanied children, persons with mental or physical disabilities, persons with chronic diseases or serious medical conditions and old people without caregivers.

Protection

Main security provider in the village / neighbourhood: Local Authorities

Health

Most common concern: Respiratory infections Main provider: Government

Education

Type of facility: Formal Primary Education

Availability of learning supplies: No Availability of teachers: Yes



Mangol (ssid_SS0801_0007) Warrap, Gogrial East



Distance from main water source

>20 min walking

Water fit for human drinking

No

People feel safe collecting water

Yes



% collapsed or in danger of shelters*

0-10%

Average occupants

1-4

Market access (NFIs)

No



Conditions of most latrines

Unknown

Not reportedEvidence of open defecation

Yes

Hygiene promotion campaign

No



Access to food

Yes offsite

Frequency of food assistance

Unknown

Not reported

Market access (food)

Yes



Separate male / female latrines

Unknown

Not reported

Toilets / bathrooms lock from inside

Unknown

Not reported

Lighting around all toilets / bathrooms

Unknown

Not reported



Access to health facility

Yes

Distance from health facility

Off-site (<3 km)

Exclusion from health services

None



Security provided at location

Yes

Conflict-related incidents

Yes

Areas avoided by women / girls

No



Access to primary education

Yes

Distance to nearest education facility

3-5 km

% children attending primary education

25-50%

IDPs, Returnees

*The share of collapsed and in danger of collapse shelters in the figure above refers to IDP/returnee shelters only.

WASH

Connections to functioning pipelines: No

Main water purification method: Filtering

Main water source for cooking / washing: Hand Pumps
Main water source for drinking: Hand Pumps

No. functioning boreholes: 1 Non-functioning: 2

Complaints about drinking water quality: Yes

Main problem with water: Too far

Type of toilet: Open defecation No. garbage disposal points:

Main garbage disposal method: Burning

rion fanctioning.

1 1 1 1 1 1 1 1 1

Is solid waste a problem? No

Shelter / NFIs

Main shelter type: Community structure (school, church, public building)

Shelter materials available in nature: Poles, Rope, Grass Shelter mat. available from local market: Poles, Rope, Grass

Three most needed NFIs:

Kitchen sets, Bedding sets, Hygiene kits

Food

Groups struggling most with food access:

Main source of food: Cultivation/Sale of livestock



Mayom Chol

IOM DISPLACEMENT TRACKING MATRIX SOUTH SUDAN

2019-04-01

Location SSID: ssid_SS0801_0010

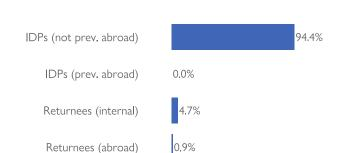
Postcode: SS080107

Accessibility: Accessible by car

Community Leader: Yes

Registration: Yes, paper-based

Who is being registered: IDPs and returnees



No. IDPs: 1104 Households: 194

Reason for displacement: Communal Clashes

Origin of largest IDP group:

Warrap, Gogrial East

Origin of 2nd largest IDP group:

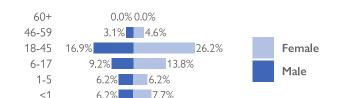
Warrap, Gogrial East



No. returnees: 65

Households: 13

Reason for displacement: Communal Clashes



Mobility (IDPs)

Date of arrival of first IDP group: 2015-05-01

Have the IDPs been displaced previously?

Three main reasons preventing the majority of IDPs from returning:

Accessibility, Lack of food, House damaged/destroyed

Mobility (returnees)

Date of return of first returnee group: 2015-04-03 Date of return of last returnee group: 2019-02-01

Are there people displaced from this village / neighbourhood who have not returned yet?

Yes

Special needs

No. pregnant women: 2

No. breastfeeding mothers: 5

Date of arrival of last IDP group:

Total number of individuals with special needs: 33

Special needs include pregnant and breastfeeding women, separated, orphaned and unaccompanied children, persons with mental or physical disabilities, persons with chronic diseases or serious medical conditions and old people without caregivers.

Protection

Main security provider in the village / neighbourhood: Military

Health

Most common concern: Diarrhea Main provider: NGO/INGO

Education

Type of facility: Formal Primary Education

Availability of learning supplies: No Availability of teachers: Yes



Mayom Chol (ssid_SS0801_0010) Warrap, Gogrial East



Distance from main water source

>20 min walking

Water fit for human drinking

Yes

People feel safe collecting water

No



% collapsed or in danger of shelters*

0-10%

Average occupants

1-4

Market access (NFIs)

Yes



Conditions of most latrines

Unknown

Not reported

Evidence of open defecation

Yes

Hygiene promotion campaign

No



Access to food

Yes offsite

Frequency of food assistance

Unknown

Not reported

Market access (food)

Yes



Separate male / female latrines

Unknown

Not reported

Toilets / bathrooms lock from inside

Unknown

Not reported

Lighting around all toilets / bathrooms

Unknown

Not reported



Access to health facility

Yes

Distance from health facility

On-site (>3 km)

Exclusion from health services

None

Shelter / NFIs

Main shelter type:

Three most needed NFIs:

Kitchen sets, Child Clothing



Security provided at location

Yes

Conflict-related incidents

Yes

Areas avoided by women / girls

No



Access to primary education

Yes

Distance to nearest education facility

1-2 km

% children attending primary education

Poles, Bamboo, Rope, Grass

Poles, Bamboo, Rope, Grass

25-50%

*The share of collapsed and in danger of collapse shelters in the figure above refers to IDP/returnee shelters only.

WASH

Connections to functioning pipelines: No

Main water purification method: Filtering

Main water source for cooking / washing: Hand Pumps Main water source for drinking: Hand Pumps

No. functioning boreholes: Non-functioning: 3

Complaints about drinking water quality: Main problem with water: Too far

Type of toilet: Open defecation

Main garbage disposal method: Unknown No. garbage disposal points:

Is solid waste a problem? No

Food

Groups struggling most with food access:

Shelter materials available in nature:

Shelter mat. available from local market:

IDPs, Returnees, Host community

Cultivation/Sale of livestock Main source of food:

Tukul

Warrap, Gogrial East, Toch West [GPS 8.46233, 28.329092]



Aduang

IOM DISPLACEMENT TRACKING MATRIX SOUTH SUDAN

Location SSID: ssid_SS0801_0027

Postcode: SS080108

Accessibility: Accessible by car

Community Leader: Yes

Registration: Yes, paper-based

Who is being registered: IDPs only

IDPs (not prev. abroad)

IDPs (prev. abroad)

Returnees (internal)

0%

0%

Returnees (abroad)

No. IDPs: 127 Households: 24

Reason for displacement: Conflict

Origin of largest IDP group: Warrap, Gogrial East

Origin of 2nd largest IDP group:

Warrap, Gogrial East



No. returnees: 0

Households: 0

Reason for displacement: NA

Mobility (IDPs)

Date of arrival of first IDP group: 2019-01-13 Date of arrival of last IDP group: 2019-02-20

Have the IDPs been displaced previously?

Yes

Three main reasons preventing the majority of IDPs from returning:

Lack of food, No livelihood

Mobility (returnees)

Date of return of first returnee group: NA Date of return of last returnee group: NA

Are there people displaced from this village / neighbourhood who have not returned yet?

Special needs

No. pregnant women: 30 No. breastfeeding mothers: 30

Total number of individuals with special needs: 289

Special needs include pregnant and breastfeeding women, separated, orphaned and unaccompanied children, persons with mental or physical disabilities, persons with chronic diseases or serious medical conditions and old people without caregivers.

Protection

Main security provider in the village / neighbourhood: Local Authorities

Health

Most common concern: Malaria Main provider: Government

Education

Type of facility: Temporary Learning Spaces

Availability of learning supplies: No Availability of teachers: Yes



Aduang (ssid_SS0801_0027) Warrap, Gogrial East



Distance from main water source

>20 min walking

Water fit for human drinking

No

People feel safe collecting water

Yes



% collapsed or in danger of shelters*

Unknown Not reported

Average occupants

Unknown Not reported

Market access (NFIs)

No



Conditions of most latrines

Unknown Not reported

Evidence of open defecation

Yes

Hygiene promotion campaign

Yes



Access to food

Yes offsite

Frequency of food assistance

Unknown

Not reported

Market access (food)

Yes



Separate male / female latrines

Unknown Not reported

Toilets / bathrooms lock from inside

Unknown

Not reported

Lighting around all toilets / bathrooms

Unknown

Not reported



Access to health facility

Yes

Distance from health facility

Off-site (>3 km)

Exclusion from health services

None

Shelter / NFIs

Main shelter type:

Three most needed NFIs:



Security provided at location

Yes

Conflict-related incidents

Yes

Areas avoided by women / girls

No



Access to primary education

Yes

Distance to nearest education facility

6-10 km

% children attending primary education

Community structure (school, church, public building)

Poles, Rope, Grass

<25%

*The share of collapsed and in danger of collapse shelters in the figure above refers to IDP/returnee shelters only.

WASH

Connections to functioning pipelines: Yes Main water purification method: Filtering Main water source for cooking / washing: Hand Pumps Main water source for drinking: Hand Pumps

No. functioning boreholes:

Complaints about drinking water quality:

Main problem with water: Insufficient amount

Type of toilet: Open defecation No. garbage disposal points:

Main garbage disposal method: Burning

Non-functioning: 0

Is solid waste a problem? Yes

Food

Groups struggling most with food access:

Kitchen sets, Bedding sets, Hygiene kits

Shelter materials available in nature:

IDPs, Host community

Cultivation/Sale of livestock Main source of food:

Shelter mat. available from local market: Poles, Rope, Grass



Malual-Angui But

IOM DISPLACEMENT TRACKING MATRIX SOUTH SUDAN

Location SSID: ssid_SS0801_0006

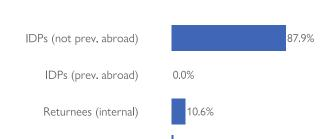
Postcode: SS080108

Accessibility: Accessible by car

Community Leader: Yes

Registration: Yes, paper-based

Who is being registered: IDPs and returnees



1.5%

Returnees (abroad)

No. IDPs: 1414 Households: 277

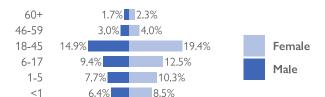
Reason for displacement: Communal Clashes

Origin of largest IDP group:

Warrap, Gogrial East

Origin of 2nd largest IDP group:

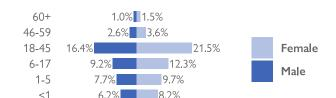
Warrap, Gogrial East



No. returnees: 195

Households: 39

Reason for displacement: Communal Clashes



Mobility (IDPs)

Date of arrival of first IDP group: 2016-08-10 Date of arrival of last IDP group: 2018-12-20

Have the IDPs been displaced previously?

Three main reasons preventing the majority of IDPs from returning:

Accessibility, Lack of food, No livelihood

Mobility (returnees)

Date of return of first returnee group: 2017-05-20 Date of return of last returnee group: 2019-09-10

Are there people displaced from this village / neighbourhood who have not returned yet? Yes

Special needs

No. pregnant women: 70 No. breastfeeding mothers: 150

Total number of individuals with special needs: 229

Special needs include pregnant and breastfeeding women, separated, orphaned and unaccompanied children, persons with mental or physical disabilities, persons with chronic diseases or serious medical conditions and old people without caregivers.

Protection

Main security provider in the village / neighbourhood: Police militia

Health

Most common concern: Malaria Main provider: NA

Education

Type of facility: NA

Availability of learning supplies: NA Availability of teachers: NA



Malual-Angui But (ssid_SS0801_0006) Warrap, Gogrial East



Distance from main water source

>20 min walking

Water fit for human drinking

No

People feel safe collecting water

Yes



% collapsed or in danger of shelters*

Unknown Not reported

Average occupants

Unknown Not reported

Market access (NFIs)

No



Conditions of most latrines

Unknown Not reported

Evidence of open defecation

Yes

Hygiene promotion campaign

No



Access to food

Yes offsite

Frequency of food assistance

Unknown

Not reported

Market access (food)

Yes



Separate male / female latrines

Unknown

Not reported
Toilets / bathrooms lock from inside

Unknown

Not reported

Lighting around all toilets / bathrooms

Unknown

Not reported



Access to health facility

No

Distance from health facility

Unknown

Not reported

Exclusion from health services

Unknown Not reported



Security provided at location

Yes

Conflict-related incidents

Yes

Areas avoided by women / girls

No



Access to primary education

No

Distance to nearest education facility

Unknown

Not reported

% children attending primary education

Unknown

Not reported

*The share of collapsed and in danger of collapse shelters in the figure above refers to IDP/returnee shelters only.

WASH

Connections to functioning pipelines: No

Main water purification method: Filtering

Main water source for cooking / washing: Unprotected well
Main water source for drinking: Unprotected well

No. functioning boreholes: 0 Non-functioning: 2

Complaints about drinking water quality: Yes

Main problem with water: Too far

Type of toilet: Open defecation No. garbage disposal points:

Main garbage disposal method: Burning Is solid waste a problem? Yes

Shelter / NFIs

Main shelter type: Community structure (school, church, public building)

Shelter materials available in nature: Poles, Rope, Grass Shelter mat. available from local market: Poles, Rope, Grass

Three most needed NFIs:

Emergency shelter kits, Kitchen sets, Bedding sets

Food

Groups struggling most with food access:

IDPs, Returnees, Host community

Main source of food: Cultivation/Sale of livestock



Panacier



2019-05-23

Location SSID: ssid_SS0801_0028

Postcode: SS080108

Accessibility: Accessible by car

Community Leader: Yes

Registration: Yes, paper-based

Who is being registered: IDPs, returnees and host community



Returnees (internal)

Returnees (abroad) 0.0%

Date of arrival of last IDP group:

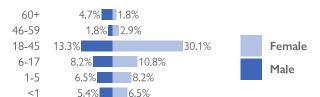
No. IDPs: 279 Households: 41

Reason for displacement: Conflict

Origin of largest IDP group: Warrap, Gogrial East

Origin of 2nd largest IDP group:

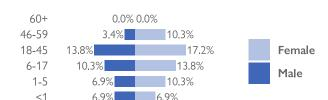
Warrap, Gogrial East



No. returnees: 29

Households: 5

Reason for displacement: Conflict



Mobility (IDPs)

Date of arrival of first IDP group: 2015-01-21

Have the IDPs been displaced previously?

Three main reasons preventing the majority of IDPs from returning:

Lack of food, House damaged/destroyed

Mobility (returnees)

Date of return of first returnee group: 2017-10-26

Date of return of last returnee group: 2019-04-10

Are there people displaced from this village / neighbourhood who have not returned yet? Yes

Special needs

No. pregnant women:

80

No. breastfeeding mothers:

84

Total number of individuals with special needs: 241

Special needs include pregnant and breastfeeding women, separated, orphaned and unaccompanied children, persons with mental or

physical disabilities, persons with chronic diseases or serious medical conditions and old people without caregivers.

Protection

Main security provider in the village / neighbourhood: Local Authorities

Health

Most common concern: Malaria Main provider: Government

Education

Temporary Learning Spaces Type of facility:

Availability of learning supplies: No Availability of teachers: Yes



Panacier (ssid_SS0801_0028) Warrap, Gogrial East



Distance from main water source

>20 min walking

Water fit for human drinking

No

People feel safe collecting water

Yes



% collapsed or in danger of shelters*

Unknown Not reported

Average occupants

Unknown Not reported

Market access (NFIs)

No



Conditions of most latrines

Unknown Not reported

Evidence of open defecation

Yes

Hygiene promotion campaign

Yes



Access to food

Yes offsite

Frequency of food assistance

Unknown

Not reported

Market access (food)

Yes



Separate male / female latrines

Unknown

Not reported
Toilets / bathrooms lock from inside

Unknown

Not reported

Lighting around all toilets / bathrooms

Unknown

Not reported



Access to health facility

Yes

Distance from health facility

Off-site (<3 km)

Exclusion from health services

None



Security provided at location

Yes

Conflict-related incidents

Yes

Areas avoided by women / girls

No



Access to primary education

Yes

Distance to nearest education facility

6-10 km

% children attending primary education

25-50%

*The share of collapsed and in danger of collapse shelters in the figure above refers to IDP/returnee shelters only.

WASH

Connections to functioning pipelines: No
Main water purification method: Filtering
Main water source for cooking / washing: Hand Pumps

Main water source for drinking: Hand Pumps

No. functioning boreholes: 2 Non-functioning: 4

Complaints about drinking water quality: Ye

Main problem with water: Insufficient amount

Type of toilet: Open defecation No. garbage disposal points:

Main garbage disposal method: Burning Is solid waste a problem? Yes

Shelter / NFIs

Main shelter type: Community structure (school, church, public building)

Shelter materials available in nature: Poles, Rope, Grass Shelter mat. available from local market: Poles, Rope, Grass

Three most needed NFIs:

Kitchen sets, Bedding sets, Hygiene kits

Food

Groups struggling most with food access:

IDPs, Returnees, Host community

Main source of food: Cultivation/Sale of livestock



Pinydit



2019-05-01

Location SSID: ssid SS0801 0011

Postcode: SS080108

Accessibility: Accessible by car

Community Leader: Yes

Registration: Yes, paper-based

Who is being registered: IDPs, returnees and host community

89.2% IDPs (not prev. abroad) 0.0% IDPs (prev. abroad) Returnees (internal)

1.8%

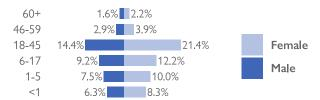
No. IDPs: 1765 Households: 342

Reason for displacement: Conflict

Origin of largest IDP group: Warrap, Gogrial East

Origin of 2nd largest IDP group:

Warrap, Gogrial East



No. returnees: 214 Households: 39

Reason for displacement: Conflict



Mobility (IDPs)

Date of arrival of first IDP group: 2016-07-02

Have the IDPs been displaced previously?

Three main reasons preventing the majority of IDPs from returning:

Accessibility, Lack of food, Lack of safety

Mobility (returnees)

Date of return of first returnee group: 2018-06-21

Date of return of last returnee group: 2019-02-21

Are there people displaced from this village / neighbourhood who have not returned yet? Yes

Special needs

No. pregnant women:

25

No. breastfeeding mothers:

Returnees (abroad)

Date of arrival of last IDP group:

30

Total number of individuals with special needs: 111

Special needs include pregnant and breastfeeding women, separated, orphaned and unaccompanied children, persons with mental or physical disabilities, persons with chronic diseases or serious medical conditions and old people without caregivers.

Protection

Main security provider in the village / neighbourhood: Community Leaders

Health

Most common concern: Respiratory infections Main provider: Local Clinic

Education

Type of facility: Formal Primary Education

Availability of learning supplies: No Availability of teachers: Yes



Pinydit (ssid_SS0801_0011) Warrap, Gogrial East



Distance from main water source

>20 min walking

Water fit for human drinking

No

People feel safe collecting water

Yes



% collapsed or in danger of shelters*

Unknown Not reported

Average occupants

Unknown Not reported

Market access (NFIs)

Yes



Conditions of most latrines

Unknown Not reported

Evidence of open defecation

Yes

Hygiene promotion campaign

Yes



Access to food

Yes onsite

Frequency of food assistance

Unknown

Not reported

Market access (food)

Yes

**

Separate male / female latrines

Unknown

Not reported
Toilets / bathrooms lock from inside

Unknown

Not reported

Lighting around all toilets / bathrooms

Unknown

Not reported



Access to health facility

Yes

Distance from health facility

On-site (>3 km)

Exclusion from health services

None



Security provided at location

Yes

Conflict-related incidents

Yes

Areas avoided by women / girls

Yes



Access to primary education

Yes

Distance to nearest education facility

1-2 km

% children attending primary education

<25%

*The share of collapsed and in danger of collapse shelters in the figure above refers to IDP/returnee shelters only.

WASH

Connections to functioning pipelines: No

Main water purification method: None

Main water source for cooking / washing: Hand Pumps
Main water source for drinking: Hand Pumps

No. functioning boreholes: 2 Non-functioning: 1

Complaints about drinking water quality: Ye

Main problem with water: Long queue

Type of toilet: Open defecation No. garbage disposal points:

Main garbage disposal method: No waste disposal Is solid waste a problem? Yes

Shelter / NFIs

Main shelter type: Tukul

Shelter materials available in nature: Poles, Rope, Grass Shelter mat. available from local market: Poles, Rope, Grass

Three most needed NFIs:

Emergency shelter kits, Kitchen sets, Bedding sets

Food

Groups struggling most with food access: IDPs, Returnees, Host community

Main source of food: Bought with cash from market

Warrap, Gogrial East, Toch West [GPS 8.416983, 28.344355]



Tarweng

Location SSID: ssid SS0801 0013

Postcode: SS080108

Accessibility: Accessible by car

Community Leader: Yes

Registration: No

Who is being registered: NA





Returnees (abroad) 1.4%

No. IDPs: 1294 Households: 259

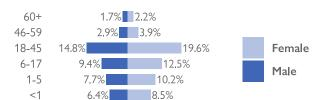
Reason for displacement: Communal Clashes

Origin of largest IDP group:

Warrap, Gogrial East

Origin of 2nd largest IDP group:

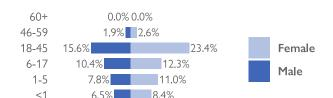
Warrap, Gogrial East



No. returnees: 154

Households: 31

Reason for displacement: Conflict



Mobility (IDPs)

Date of arrival of first IDP group: Date of arrival of last IDP group: 2014-01-08 2019-02-20

Have the IDPs been displaced previously?

Three main reasons preventing the majority of IDPs from returning:

Lack of food, House damaged/destroyed, Lack of safety

Mobility (returnees)

Date of return of first returnee group: 2016-09-08 Date of return of last returnee group: 2019-02-28

Are there people displaced from this village / neighbourhood who have not returned yet?

Special needs

No. pregnant women: 100 No. breastfeeding mothers: 150

Total number of individuals with special needs: 635

Special needs include pregnant and breastfeeding women, separated, orphaned and unaccompanied children, persons with mental or physical disabilities, persons with chronic diseases or serious medical conditions and old people without caregivers.

Protection

Main security provider in the village / neighbourhood: Local Authorities

Health

Most common concern: Malaria Main provider: NGO/INGO

Education

Type of facility: NA

Availability of learning supplies: NA Availability of teachers: NA



Tarweng (ssid_SS0801_0013) Warrap, Gogrial East



Distance from main water source

>20 min walking

Water fit for human drinking

No

People feel safe collecting water

Yes



% collapsed or in danger of shelters*

Unknown Not reported

Average occupants

Unknown Not reported

Market access (NFIs)

No



Conditions of most latrines

Unknown

Not reported

Evidence of open defecation

Yes

Hygiene promotion campaign

No



Access to food

Yes offsite

Frequency of food assistance

Unknown

Not reported

Market access (food)

No



Separate male / female latrines

Unknown

Not reported

Toilets / bathrooms lock from inside

Unknown

Not reported

Lighting around all toilets / bathrooms

Unknown

Not reported



Access to health facility

Yes

Distance from health facility

Off-site (<3 km)

Exclusion from health services

None



Security provided at location

Yes

Conflict-related incidents

No

Areas avoided by women / girls

No



Access to primary education

No

Distance to nearest education facility

Unknown

Not reported

% children attending primary education

Unknown

Not reported

*The share of collapsed and in danger of collapse shelters in the figure above refers to IDP/returnee shelters only.

WASH

Connections to functioning pipelines: No

Main water purification method: Boiling

Main water source for cooking / washing: Hand Pumps
Main water source for drinking: Hand Pumps

No. functioning boreholes: 3 Non-functioning: 1

Complaints about drinking water quality: Yes

Main problem with water: Too far

Type of toilet: Open defecation No. garbage disposal points:

Main garbage disposal method: Burning Is solid waste a problem? Yes

Shelter / NFIs

Main shelter type: Tukul

Shelter materials available in nature: Poles, Rope, Grass Shelter mat. available from local market: Poles, Rope, Grass

Three most needed NFIs:

Emergency shelter kits, Kitchen sets, Hygiene kits

Food

Groups struggling most with food access:

IDPs, Host community

Main source of food: Cultivation/Sale of livestock

Reason for lack of market access: Distance



Ariang

IOM DISPLACEMENT TRACKING MATRIX SOUTH SUDAN

2016-07-16

Location SSID: ssid_SS0802_0015

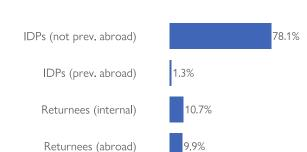
Postcode: SS080201

Accessibility: Accessible by car

Community Leader: Yes

Registration: Yes, paper-based

Who is being registered: IDPs, returnees and host community



No. IDPs: 1007 Households: 185

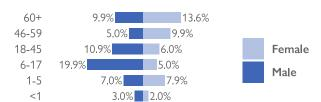
Reason for displacement: Communal Clashes

Origin of largest IDP group:

Unity, Rubkona

Origin of 2nd largest IDP group:

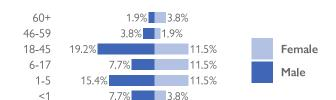
NA, NA



No. returnees: 260

Households: 50

Reason for displacement: Communal Clashes



Mobility (IDPs)

Date of arrival of first IDP group: 2014-03-07 Date of arrival of last IDP group:

Have the IDPs been displaced previously?

Yes

Three main reasons preventing the majority of IDPs from returning:

Accessibility, House damaged/destroyed, Lack of safety

Mobility (returnees)

Date of return of first returnee group: 2014-01-19

Date of return of last returnee group: 2017-04-20

Are there people displaced from this village / neighbourhood who have not returned yet? Yes

Special needs

No. pregnant women: 10 No. breastfeeding mothers: 12

Total number of individuals with special needs: 108

Special needs include pregnant and breastfeeding women, separated, orphaned and unaccompanied children, persons with mental or physical disabilities, persons with chronic diseases or serious medical conditions and old people without caregivers.

Protection

Main security provider in the village / neighbourhood: Community Leaders

Health

Most common concern: Malaria Main provider: NGO/INGO

Education

Type of facility: Formal Primary Education

Availability of learning supplies: Yes Availability of teachers: Yes



Ariang (ssid_SS0802_0015) Warrap, Gogrial West



Distance from main water source

<20 min walking

Water fit for human drinking

Yes

People feel safe collecting water

Yes



% collapsed or in danger of shelters*

0-10%

Average occupants

1-4

Market access (NFIs)

Yes



Conditions of most latrines

Unknown Not reported

Evidence of open defecation

Yes

Hygiene promotion campaign

No



Access to food

Yes offsite

Frequency of food assistance

Unknown

Not reported

Market access (food)

Yes



Separate male / female latrines

Unknown

Not reported Toilets / bathrooms lock from inside

Unknown

Not reported

Lighting around all toilets / bathrooms

Unknown

Not reported



Access to health facility

Yes

Distance from health facility

Off-site (>3 km)

Exclusion from health services

None



Security provided at location

Yes

Conflict-related incidents

Yes

Areas avoided by women / girls

Yes



Access to primary education

Yes

Distance to nearest education facility

3-5 km

% children attending primary education

51-75%

*The share of collapsed and in danger of collapse shelters in the figure above refers to IDP/returnee shelters only.

WASH

Connections to functioning pipelines: No

Main water purification method: Filtering

Main water source for cooking / washing: Hand Pumps Main water source for drinking: Hand Pumps

No. functioning boreholes: Non-functioning: 1

Complaints about drinking water quality: Main problem with water: NA

Type of toilet: Open defecation No. garbage disposal points:

Main garbage disposal method: Unknown

Is solid waste a problem? No

Shelter / NFIs

Main shelter type:

Shelter materials available in nature: Poles, Grass Poles, Grass Shelter mat. available from local market:

Tukul

Three most needed NFIs:

Emergency shelter kits, Hygiene kits

Food

Groups struggling most with food access:

IDPs, Returnees, Host community

Cultivation/Sale of livestock Main source of food:



Bulic



2018-02-12

Location SSID: ssid_SS0802_0041

Postcode: SS080201

Accessibility: Accessible by foot

Community Leader: Yes

Registration: No

Who is being registered: NA

IDPs (not prev. abroad) 53.4%

IDPs (prev. abroad) 1.5%

Returnees (internal) 45.1%

0.0%

Returnees (abroad)

No. IDPs: 462 Households: 80

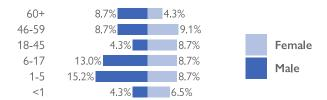
Reason for displacement: Communal Clashes

Origin of largest IDP group:

Abyei Administrative Area, Abyei Administrative Area Origin of 2nd largest IDP group:

Origin of 2" largest IDP grou

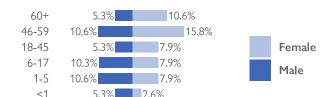
NA, NA



No. returnees: 379

Households: 70

Reason for displacement: Communal Clashes



Mobility (IDPs)

Date of arrival of first IDP group: 2016-05-15 Date of arrival of last IDP group:

Have the IDPs been displaced previously?

Three main reasons preventing the majority of IDPs from returning:

Accessibility, Lack of food, House damaged/destroyed

Mobility (returnees)

Date of return of first returnee group: NA Date of return of last returnee group: NA

Are there people displaced from this village / neighbourhood who have not returned yet?

Special needs

No. pregnant women: 5 No. breastfeeding mothers: 10

Total number of individuals with special needs: 25

Special needs include pregnant and breastfeeding women, separated, orphaned and unaccompanied children, persons with mental or physical disabilities, persons with chronic diseases or serious medical conditions and old people without caregivers.

Protection

Main security provider in the village / neighbourhood: Local Authorities

Health

Most common concern: Respiratory infections Main provider: Government

Education

Type of facility: Formal Primary Education

Availability of learning supplies: No Availability of teachers: Yes



Bulic (ssid_SS0802_0041) Warrap, Gogrial West



Distance from main water source

>20 min walking

Water fit for human drinking

No

People feel safe collecting water

Yes



% collapsed or in danger of shelters*

Unknown Not reported

Average occupants

Unknown Not reported

Market access (NFIs)

Yes



Conditions of most latrines

Unknown Not reported

Evidence of open defecation

Yes

Hygiene promotion campaign

No



Access to food

Yes onsite

Frequency of food assistance

Unknown

Not reported

Market access (food)

Yes



Separate male / female latrines

Unknown

Not reported Toilets / bathrooms lock from inside

Unknown

Not reported

Lighting around all toilets / bathrooms

Unknown

Not reported



Access to health facility

Yes

Distance from health facility

On-site (>3 km)

Exclusion from health services

None



Security provided at location

Yes

Conflict-related incidents

No

Areas avoided by women / girls

No



Access to primary education

Yes

Distance to nearest education facility

1-2 km

% children attending primary education

25-50%

*The share of collapsed and in danger of collapse shelters in the figure above refers to IDP/returnee shelters only.

WASH

Connections to functioning pipelines: No Main water purification method: Boiling Main water source for cooking / washing: Lake/river Main water source for drinking: Lake/river

No. functioning boreholes: Non-functioning: 0

Complaints about drinking water quality: Yes Main problem with water: Too far

Type of toilet: Open defecation No. garbage disposal points:

Main garbage disposal method: Burning

Is solid waste a problem? No

Shelter / NFIs

Main shelter type: Tukul

Shelter materials available in nature: Poles, Rope, Grass Shelter mat. available from local market: Poles, Rope, Grass

Three most needed NFIs:

Emergency shelter kits, Kitchen sets, Bedding sets

Food

Groups struggling most with food access: IDPs, Returnees, Host community

Cultivation/Sale of livestock Main source of food:



Hadhiak



2018-07-09

Location SSID: ssid SS0802 0042

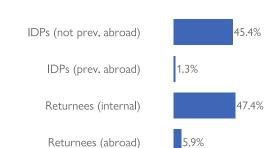
Postcode: SS080201

Accessibility: Accessible by car

Community Leader: Yes

Registration: No

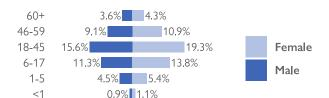
Who is being registered: NA



No. IDPs: 441 Households: 79

Reason for displacement: Communal Clashes

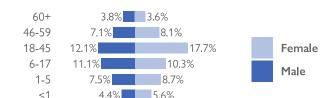
Origin of largest IDP group: Western Bahr El Ghazal, Wau Origin of 2nd largest IDP group: Central Equatoria, Juba



No. returnees: 504

Households: 90

Reason for displacement: Communal Clashes



Mobility (IDPs)

Date of arrival of first IDP group: 2014-02-11 Date of arrival of last IDP group:

Have the IDPs been displaced previously?

Three main reasons preventing the majority of IDPs from returning:

Accessibility, Lack of food, House damaged/destroyed

Mobility (returnees)

Date of return of first returnee group: 2014-01-21

Date of return of last returnee group: 2019-11-08

Are there people displaced from this village / neighbourhood who have not returned yet? Yes

Special needs

No. pregnant women:

No. breastfeeding mothers: 10

Total number of individuals with special needs: 36

Special needs include pregnant and breastfeeding women, separated, orphaned and unaccompanied children, persons with mental or physical disabilities, persons with chronic diseases or serious medical conditions and old people without caregivers.

Protection

Main security provider in the village / neighbourhood: Community Leaders

Health

Most common concern: Malaria Main provider: NGO/INGO

Education

Type of facility: Formal Primary Education

Availability of learning supplies: Yes Availability of teachers: Yes



Hadhiak (ssid SS0802 0042) Warrap, Gogrial West



Distance from main water source

<20 min walking

Water fit for human drinking

Yes

People feel safe collecting water

Yes



% collapsed or in danger of shelters*

Unknown Not reported

Average occupants

Unknown Not reported

Market access (NFIs)

Yes



Conditions of most latrines

Unknown Not reported

Evidence of open defecation

Yes

Hygiene promotion campaign

No



Access to food

Yes offsite

Frequency of food assistance

Unknown

Not reported

Market access (food)

Yes



Separate male / female latrines

Unknown Not reported

Toilets / bathrooms lock from inside

Unknown

Not reported

Lighting around all toilets / bathrooms

Unknown

Not reported



Access to health facility

Yes

Distance from health facility

Off-site (>3 km)

Exclusion from health services

IDPs



Security provided at location

Yes

Conflict-related incidents

Unknown

Not reported

Areas avoided by women / girls

No



Access to primary education

Yes

Distance to nearest education facility

1-2 km

% children attending primary education

51-75%

*The share of collapsed and in danger of collapse shelters in the figure above refers to IDP/returnee shelters only.

WASH

Connections to functioning pipelines: No

Main water purification method: Boiling

Main water source for cooking / washing: Hand Pumps Main water source for drinking: Hand Pumps

No. functioning boreholes: Non-functioning: 0

Complaints about drinking water quality: Main problem with water: NA

Type of toilet: Open defecation No. garbage disposal points:

Main garbage disposal method: Burning

Is solid waste a problem? No

Shelter / NFIs

Main shelter type: Tukul

Shelter materials available in nature: Poles, Grass

Shelter mat, available from local market: Grass

Three most needed NFIs:

Bedding sets, Hygiene kits, Mosquito nets

Food

Groups struggling most with food access:

Returnees, Host community

Cultivation/Sale of livestock Main source of food:

Warrap, Gogrial West, Akon [GPS 8.903653, 27.938114]



Kuro



2016-04-02

Location SSID: ssid SS0802 0043

Postcode: SS080201

Accessibility: Accessible by car

Community Leader: Yes

Registration: No

Who is being registered: NA

58.3% IDPs (not prev. abroad) IDPs (prev. abroad) 39.8% Returnees (internal)

0.0%

Returnees (abroad)

Date of arrival of last IDP group:

No. IDPs: 250 Households: 50

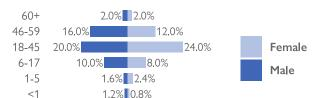
Reason for displacement: Communal Clashes

Origin of largest IDP group:

Lakes, Yirol East

Origin of 2nd largest IDP group:

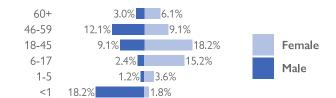
Unity, Leer



No. returnees: 165

Households: 30

Reason for displacement: Communal Clashes



Mobility (IDPs)

Date of arrival of first IDP group: 2014-02-16

Have the IDPs been displaced previously?

Three main reasons preventing the majority of IDPs from returning:

Accessibility, Lack of food, House damaged/destroyed

Mobility (returnees)

Date of return of first returnee group: 2014-01-16 Date of return of last returnee group: 2018-06-02

Are there people displaced from this village / neighbourhood who have not returned yet? Yes

Special needs

No. pregnant women:

No. breastfeeding mothers:

Total number of individuals with special needs: 38

Special needs include pregnant and breastfeeding women, separated, orphaned and unaccompanied children, persons with mental or physical disabilities, persons with chronic diseases or serious medical conditions and old people without caregivers.

Protection

Main security provider in the village / neighbourhood: Local Authorities

Health

Most common concern: Respiratory infections Main provider: Government

Education

Type of facility: Formal Primary Education

Availability of learning supplies: No Availability of teachers: Yes



Kuro (ssid_SS0802_0043) Warrap, Gogrial West



Distance from main water source

>20 min walking

Water fit for human drinking

Yes

People feel safe collecting water

Yes



% collapsed or in danger of shelters*

Unknown Not reported

Average occupants

Unknown Not reported

Market access (NFIs)

Yes



Conditions of most latrines

Unknown

Not reported

Evidence of open defecation

Yes

Hygiene promotion campaign

No



Access to food

Yes onsite

Frequency of food assistance

Unknown

Not reported

Market access (food)

Yes



Separate male / female latrines

Unknown

Not reported
Toilets / bathrooms lock from inside

Unknown

Not reported

Lighting around all toilets / bathrooms

Unknown

Not reported



Access to health facility

Yes

Distance from health facility

On-site (>3 km)

Exclusion from health services

None



Security provided at location

Yes

Conflict-related incidents

No

Areas avoided by women / girls

Yes



Access to primary education

Yes

Distance to nearest education facility

1-2 km

% children attending primary education

25-50%

*The share of collapsed and in danger of collapse shelters in the figure above refers to IDP/returnee shelters only.

WASH

Connections to functioning pipelines: No

Main water purification method: Boiling

Main water source for cooking / washing: Hand Pumps
Main water source for drinking: Hand Pumps

No. functioning boreholes: 2 Non-functioning: 1

Complaints about drinking water quality: Ye

Main problem with water: Long queue

Type of toilet: Open defecation No. garbage disposal points:

Main garbage disposal method: Burning Is solid waste a problem? Yes

Shelter / NFIs

Main shelter type: Tukul

Shelter materials available in nature: Poles, Rope, Grass Shelter mat. available from local market: Poles, Rope, Grass

Three most needed NFIs:

Emergency shelter kits, Kitchen sets, Bedding sets

Food

Groups struggling most with food access:

IDPs, Returnees, Host community

Main source of food: Bought with cash from market

Warrap, Gogrial West, Akon [GPS 8.95922, 28.030163]



Malek-Agal

2018-04-21

Location SSID: ssid SS0802 0024

Postcode: SS080201

Accessibility: Accessible by foot

Community Leader: Yes

Registration: No

Who is being registered: NA

67.4% IDPs (not prev. abroad) 0.0% IDPs (prev. abroad) Returnees (internal)

No. IDPs: 766 Households: 145

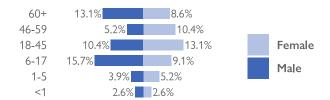
Reason for displacement: Communal Clashes

Origin of largest IDP group:

Abyei Administrative Area, Abyei Administrative Area

Origin of 2nd largest IDP group:

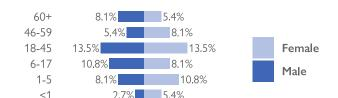
Northern Bahr El Ghazal, Aweil Centre



No. returnees: 370

Households: 74

Reason for displacement: Communal Clashes



Mobility (IDPs)

Date of arrival of first IDP group: 2015-01-02

Have the IDPs been displaced previously?

Three main reasons preventing the majority of IDPs from returning:

Accessibility, Lack of food, House damaged/destroyed

Mobility (returnees)

Date of return of first returnee group: 2016-02-15

Date of return of last returnee group: 2018-03-21

Are there people displaced from this village / neighbourhood who have not returned yet?

Special needs

No. pregnant women:

No. breastfeeding mothers:

Returnees (abroad)

Date of arrival of last IDP group:

Total number of individuals with special needs: 43

Special needs include pregnant and breastfeeding women, separated, orphaned and unaccompanied children, persons with mental or physical disabilities, persons with chronic diseases or serious medical conditions and old people without caregivers.

Protection

Main security provider in the village / neighbourhood: Local Authorities

Health

Most common concern: Malaria Main provider: Government

Education

Temporary Learning Spaces Type of facility:

Availability of learning supplies: No Availability of teachers: No



Malek-Agal (ssid_SS0802_0024) Warrap, Gogrial West



Distance from main water source

>20 min walking

Water fit for human drinking

No

People feel safe collecting water

No



% collapsed or in danger of shelters*

Unknown Not reported

Average occupants

Unknown Not reported

Market access (NFIs)

Yes



Conditions of most latrines

Unknown Not reported

Evidence of open defecation

Yes

Hygiene promotion campaign

No



Access to food

Yes onsite

Frequency of food assistance

Unknown

Not reported

Market access (food)

Yes



Separate male / female latrines

Unknown

Not reported
Toilets / bathrooms lock from inside

Unknown Not reported

Lighting around all toilets / bathrooms

Unknown Not reported



Access to health facility

Yes

Distance from health facility

On-site (>3 km)

Exclusion from health services

None



Security provided at location

Yes

Conflict-related incidents

Yes

Areas avoided by women / girls

No



Access to primary education

Yes

Distance to nearest education facility

1-2 km

% children attending primary education

<25%

*The share of collapsed and in danger of collapse shelters in the figure above refers to IDP/returnee shelters only.

WASH

Connections to functioning pipelines: No

Main water purification method: None

Main water source for cooking / washing: Hand Pumps
Main water source for drinking: Hand Pumps

No. functioning boreholes: 2 Non-functioning: 1

Complaints about drinking water quality: No Main problem with water: NA

Type of toilet: Open defecation No. garbage disposal points: C

Main garbage disposal method: No waste disposal Is solid waste a problem? No

Shelter / NFIs

Main shelter type: Tukul

Shelter materials available in nature: Poles, Rope, Grass Shelter mat. available from local market: Poles, Rope, Grass

Three most needed NFIs:

Emergency shelter kits, Bedding sets, Hygiene kits

Food

Groups struggling most with food access: IDPs, Returnees, Host community

Main source of food: Bought with cash from market



Milo Awan



2018-04-23

Location SSID: ssid_SS0802_0031

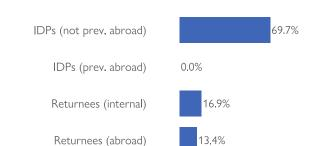
Postcode: SS080201

Accessibility: Accessible by car

Community Leader: Yes

Registration: No

Who is being registered: NA

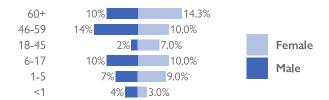


No. IDPs: 1003 Households: 215

Reason for displacement: Communal Clashes

Origin of largest IDP group: Western Bahr El Ghazal, Wau Origin of 2nd largest IDP group:

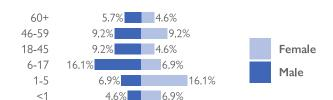
Abyei Administrative Area, Abyei Administrative Area



No. returnees: 435

Households: 90

Reason for displacement: Communal Clashes



Mobility (IDPs)

Date of arrival of first IDP group: 2014-02-11

Have the IDPs been displaced previously?

Three main reasons preventing the majority of IDPs from returning:

Accessibility, Lack of food, House damaged/destroyed

Mobility (returnees)

Date of return of first returnee group: 2016-04-23

Date of return of last returnee group: 2019-01-19

Are there people displaced from this village / neighbourhood who have not returned yet?

Special needs

No. pregnant women:

10

No. breastfeeding mothers:

Date of arrival of last IDP group:

15

Total number of individuals with special needs: 65

Special needs include pregnant and breastfeeding women, separated, orphaned and unaccompanied children, persons with mental or physical disabilities, persons with chronic diseases or serious medical conditions and old people without caregivers.

Protection

Main security provider in the village / neighbourhood: Community Leaders

Health

Most common concern: Malaria Main provider: Government

Education

Type of facility: Formal Primary Education

Availability of learning supplies: No Availability of teachers: Yes



Milo Awan (ssid_SS0802_0031) Warrap, Gogrial West



Distance from main water source

>20 min walking

Water fit for human drinking

Yes

People feel safe collecting water

Yes



% collapsed or in danger of shelters*

Unknown Not reported

Average occupants

Unknown Not reported

Market access (NFIs)

Yes



Conditions of most latrines

Unknown Not reported

Evidence of open defecation

Yes

Hygiene promotion campaign

Yes



Access to food

Yes onsite

Frequency of food assistance

Unknown

Not reported

Market access (food)

Yes



Separate male / female latrines

Unknown

Not reported
Toilets / bathrooms lock from inside

Unknown

Not reported

Lighting around all toilets / bathrooms

Unknown

Not reported



Access to health facility

Yes

Distance from health facility

Off-site (>3 km)

Exclusion from health services

None



Security provided at location

Yes

Conflict-related incidents

Yes

Areas avoided by women / girls

No



Access to primary education

Yes

Distance to nearest education facility

1-2 km

% children attending primary education

25-50%

*The share of collapsed and in danger of collapse shelters in the figure above refers to IDP/returnee shelters only.

WASH

Connections to functioning pipelines: No

Main water purification method: None

Main water source for cooking / washing: Hand Pumps
Main water source for drinking: Hand Pumps

No. functioning boreholes: 3 Non-functioning: 1

Complaints about drinking water quality: Ye

Main problem with water: Long queue

Type of toilet: Open defecation No. garbage disposal points:

Main garbage disposal method: No waste disposal Is solid waste a problem? No

Shelter / NFIs

Main shelter type: Tukul

Shelter materials available in nature: Poles, Rope, Grass Shelter mat. available from local market: Poles, Rope, Grass

Three most needed NFIs:

Emergency shelter kits, Hygiene kits, Mosquito nets

Food

Groups struggling most with food access:

IDPs, Returnees, Host community

Main source of food: Cultivation/Sale of livestock



Peth-Awan



2018-05-13

Location SSID: ssid_SS0802_0038

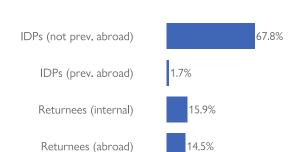
Postcode: SS080201

Accessibility: Accessible by foot

Community Leader: Yes

Registration: Yes, paper-based

Who is being registered: IDPs, returnees and host community



No. IDPs: 720 Households: 163

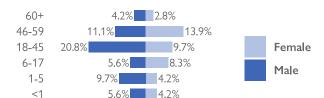
Reason for displacement: Communal Clashes

Origin of largest IDP group:

Warrap, Tonj North

Origin of 2nd largest IDP group:

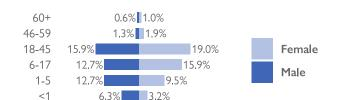
NA. NA



No. returnees: 315

Households: 63

Reason for displacement: Communal Clashes



Mobility (IDPs)

Date of arrival of first IDP group: 2014-01-22

Have the IDPs been displaced previously?

Three main reasons preventing the majority of IDPs from returning:

Accessibility, Lack of food, House damaged/destroyed

Mobility (returnees)

Date of return of first returnee group: 2016-04-12

Date of return of last returnee group: 2019-02-23

Are there people displaced from this village / neighbourhood who have not returned yet? Yes

Special needs

No. pregnant women:

No. breastfeeding mothers:

Date of arrival of last IDP group:

14

Total number of individuals with special needs: 49

Special needs include pregnant and breastfeeding women, separated, orphaned and unaccompanied children, persons with mental or physical disabilities, persons with chronic diseases or serious medical conditions and old people without caregivers.

Protection

Main security provider in the village / neighbourhood: Community Leaders

Health

Most common concern: Malaria Main provider: NGO/INGO

Education

Temporary Learning Spaces Type of facility:

Availability of learning supplies: Yes Availability of teachers: Yes



Peth-Awan (ssid SS0802 0038) Warrap, Gogrial West



Distance from main water source

>20 min walking

Water fit for human drinking

No

People feel safe collecting water

Yes



% collapsed or in danger of shelters*

0-10%

Average occupants

1-4

Market access (NFIs)

Yes



Conditions of most latrines

Unknown

Not reported

Evidence of open defecation

Yes

Hygiene promotion campaign

No



Access to food

Yes offsite

Frequency of food assistance

Unknown

Not reported

Market access (food)

Yes



Separate male / female latrines

Unknown

Not reported

Toilets / bathrooms lock from inside

Unknown

Not reported

Lighting around all toilets / bathrooms

Unknown

Not reported



Access to health facility

Yes

Distance from health facility

Off-site (>3 km)

Exclusion from health services

None

Shelter / NFIs

Main shelter type:

Three most needed NFIs:



Security provided at location

Yes

Conflict-related incidents

Yes

Areas avoided by women / girls

Yes



Access to primary education

Yes

Distance to nearest education facility

6-10 km

% children attending primary education

25-50%

Poles, Grass Poles, Grass

*The share of collapsed and in danger of collapse shelters in the figure above refers to IDP/returnee shelters only.

WASH

Connections to functioning pipelines: No

Main water purification method: Filtering Main water source for cooking / washing: Lake/river

Main water source for drinking: Lake/river

No. functioning boreholes:

Complaints about drinking water quality: Yes

Main problem with water: Too far

Type of toilet: Open defecation No. garbage disposal points:

Main garbage disposal method: No waste disposal Is solid waste a problem? No

Non-functioning: 0

Food

Groups struggling most with food access:

Shelter materials available in nature:

Shelter mat. available from local market:

IDPs, Returnees, Host community

Main source of food: Host Community Donation

Tukul

Emergency shelter kits, Bedding sets, Mosquito nets

Warrap, Gogrial West, Akon North [GPS 9.100628, 27.931688]



Ameth-wol

IOM DISPLACEMENT TRACKING MATRIX SOUTH SUDAN

36.1%

2018-04-22

Location SSID: ssid_SS0802_0014

Postcode: SS080202

Accessibility: Accessible by foot

Community Leader: Yes

Registration: No

Who is being registered: NA

IDPs (not prev. abroad)

IDPs (prev. abroad) 0.0%

Returnees (internal) 15.7

Returnees (abroad) 48.2%

No. IDPs: 600 Households: 120

Reason for displacement: Communal Clashes

Origin of largest IDP group:

Unity, Rubkona

Origin of 2nd largest IDP group:

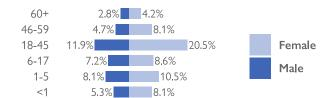
Warrap, Gogrial West



No. returnees: 1060

Households: 203

Reason for displacement: Communal Clashes



Mobility (IDPs)

Date of arrival of first IDP group: 2014-01-01 Date of arrival of last IDP group:

Have the IDPs been displaced previously?

Yes

Three main reasons preventing the majority of IDPs from returning:

Accessibility, Lack of food, Lack of safety

Mobility (returnees)

Date of return of first returnee group: 2016-04-18 Date of return of last returnee group: 2019-01-10

Are there people displaced from this village / neighbourhood who have not returned yet?

Yes

Special needs

No. pregnant women: 8 No. breastfeeding mothers:

Total number of individuals with special needs: 41

Special needs include pregnant and breastfeeding women, separated, orphaned and unaccompanied children, persons with mental or physical disabilities, persons with chronic diseases or serious medical conditions and old people without caregivers.

Protection

Main security provider in the village / neighbourhood: Community Leaders

Health

Most common concern: Malaria Main provider: NGO/INGO

Education

Type of facility: Formal Primary Education

Availability of learning supplies: No Availability of teachers: Yes



Ameth-wol (ssid_SS0802_0014) Warrap, Gogrial West



Distance from main water source

<20 min walking

Water fit for human drinking

Yes

People feel safe collecting water

Yes



% collapsed or in danger of shelters*

Unknown Not reported

Average occupants

Unknown Not reported

Market access (NFIs)

Yes



Conditions of most latrines

Unknown

Not reportedEvidence of open defecation

Yes

Hygiene promotion campaign

No



Access to food

Yes offsite

Frequency of food assistance

Unknown

Not reported

Market access (food)

Yes



Separate male / female latrines

Unknown

Not reported
Toilets / bathrooms lock from inside

Unknown

Not reported

Lighting around all toilets / bathrooms

Unknown

Not reported



Access to health facility

Yes

Distance from health facility

Off-site (>3 km)

Exclusion from health services

None



Security provided at location

Yes

Conflict-related incidents

Yes

Areas avoided by women / girls

Yes



Access to primary education

Yes

Distance to nearest education facility

1-2 km

% children attending primary education

25-50%

*The share of collapsed and in danger of collapse shelters in the figure above refers to IDP/returnee shelters only.

WASH

Connections to functioning pipelines: No

Main water purification method: None

Main water source for cooking / washing: Hand Pumps
Main water source for drinking: Hand Pumps

No. functioning boreholes: 2 Non-functioning: 2

Complaints about drinking water quality: No Main problem with water: NA

Type of toilet: Open defecation No. garbage disposal points: (

Main garbage disposal method: No waste disposal Is solid waste a problem? No

Shelter / NFIs

Main shelter type: Tukul

Shelter materials available in nature: Poles, Grass
Shelter mat. available from local market: Poles, Grass

Three most needed NFIs:

Emergency shelter kits, Bedding sets, Mosquito nets

Food

Groups struggling most with food access:

IDPs, Returnees, Host community

Main source of food: Cultivation/Sale of livestock

Warrap, Gogrial West, Akon North [GPS 9.026861, 27.940891]



Athiengdit

SOUTH SUDAN

Location SSID: ssid SS0802 0049

Postcode: SS080202

Accessibility: Accessible by foot

Community Leader: Yes

Registration: No

Who is being registered: NA

IDPs (not prev. abroad)

45.8%

IDPs (prev. abroad)

Returnees (internal)



Returnees (abroad)

0.0%

0.0%

No. IDPs: 250 Households: 40

Reason for displacement: Conflict

Origin of largest IDP group:

Abyei Administrative Area, Abyei Administrative Area

Origin of 2nd largest IDP group:

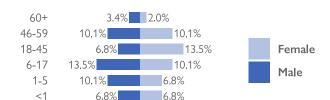
Northern Bahr El Ghazal. Aweil East



No. returnees: 296

Households: 53

Reason for displacement: Conflict



Mobility (IDPs)

Date of arrival of first IDP group: 2016-08-11

Date of arrival of last IDP group:

2018-08-28

Have the IDPs been displaced previously?

Three main reasons preventing the majority of IDPs from returning:

Accessibility, Lack of food

Mobility (returnees)

Date of return of first returnee group: 2014-01-27

Date of return of last returnee group: 2019-02-10

Are there people displaced from this village / neighbourhood who have not returned yet?

Special needs

No. pregnant women:

No. breastfeeding mothers:

Total number of individuals with special needs: 43

Special needs include pregnant and breastfeeding women, separated, orphaned and unaccompanied children, persons with mental or physical disabilities, persons with chronic diseases or serious medical conditions and old people without caregivers.

Protection

Main security provider in the village / neighbourhood: Community Leaders

Health

Most common concern: Malaria Main provider: NGO/INGO

Education

Temporary Learning Spaces Type of facility:

Availability of learning supplies: No Availability of teachers: Yes



Athiengdit (ssid SS0802 0049) Warrap, Gogrial West



Distance from main water source

>20 min walking

Water fit for human drinking

No

People feel safe collecting water

Yes



% collapsed or in danger of shelters*

Unknown Not reported

Average occupants

Unknown Not reported

Market access (NFIs)

Unknown

Not reported

Conditions of most latrines

Unknown Not reported

Evidence of open defecation

Yes

Hygiene promotion campaign

Yes



Access to food

Yes offsite

Frequency of food assistance

Unknown

Not reported

Market access (food)

Yes

Separate male / female latrines

Unknown

Not reported Toilets / bathrooms lock from inside

Unknown

Not reported

Lighting around all toilets / bathrooms

Unknown

Not reported



Access to health facility

Yes

Distance from health facility

On-site (>3 km)

Exclusion from health services

Host Community

Shelter / NFIs

Food

Main shelter type:

Three most needed NFIs:



Security provided at location

Yes

Conflict-related incidents

Yes

Areas avoided by women / girls

Yes



Access to primary education

Yes

Distance to nearest education facility

1-2 km

% children attending primary education

Poles, Bamboo, Rope

25-50%

Temporary shelter (Rakooba)

Shelter mat. available from local market: Poles, Bamboo, Rope

*The share of collapsed and in danger of collapse shelters in the figure above refers to IDP/returnee shelters only.

WASH

Connections to functioning pipelines: No

Main water purification method: Boiling

Main water source for cooking / washing: Hand Pumps Main water source for drinking: Hand Pumps

No. functioning boreholes:

Complaints about drinking water quality: Main problem with water: Too far

Type of toilet: Open defecation No. garbage disposal points:

Main garbage disposal method: Burning

Non-functioning: 0

Is solid waste a problem? No

Groups struggling most with food access:

Shelter materials available in nature:

IDPs, Returnees, Host community

Main source of food: Host Community Donation

Emergency shelter kits, Kitchen sets, Hygiene kits

Warrap, Gogrial West, Akon North [GPS 9.004735, 27.895872]



Lueth-Bany

Location SSID: ssid SS0802 0021

Postcode: SS080202

Accessibility: Accessible by foot

Community Leader: Yes

Registration: No

Who is being registered: NA

IDPs (not prev. abroad)



IDPs (prev. abroad)

0.0%

Returnees (internal)

Returnees (abroad)

53.1%

No. IDPs: 415 Households: 79

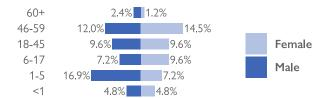
Reason for displacement: Communal Clashes

Origin of largest IDP group:

Lakes. Rumbek East

Origin of 2nd largest IDP group:

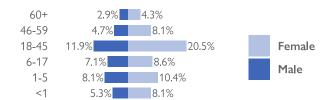
Unity, Rubkona



No. returnees: 929

Households: 189

Reason for displacement: Communal Clashes



Mobility (IDPs)

Date of arrival of first IDP group: 2015-01-07

Date of arrival of last IDP group:

2019-03-27

Have the IDPs been displaced previously?

Three main reasons preventing the majority of IDPs from returning:

Accessibility, Lack of food, House damaged/destroyed

Mobility (returnees)

Date of return of first returnee group: 2016-05-14

Date of return of last returnee group: 2019-02-19

Are there people displaced from this village / neighbourhood who have not returned yet?

Special needs

No. pregnant women:

No. breastfeeding mothers:

Total number of individuals with special needs: 42

Special needs include pregnant and breastfeeding women, separated, orphaned and unaccompanied children, persons with mental or physical disabilities, persons with chronic diseases or serious medical conditions and old people without caregivers.

Protection

Main security provider in the village / neighbourhood: Community Leaders

Health

Most common concern: Diarrhea Main provider: NGO/INGO

Education

Temporary Learning Spaces Type of facility:

Availability of learning supplies: Yes Availability of teachers: Yes



Lueth-Bany (ssid_SS0802_0021) Warrap, Gogrial West



Distance from main water source

<20 min walking

Water fit for human drinking

Yes

People feel safe collecting water

Yes



% collapsed or in danger of shelters*

Unknown Not reported

Average occupants

Unknown Not reported

Market access (NFIs)

Yes



Conditions of most latrines

Unknown Not reported

Evidence of open defecation

Yes

Hygiene promotion campaign

No



Access to food

Yes offsite

Frequency of food assistance

Unknown

Not reported

Market access (food)

Yes



Separate male / female latrines

Unknown

Not reported
Toilets / bathrooms lock from inside

Unknown

Not reported

Lighting around all toilets / bathrooms

Unknown

Not reported



Access to health facility

Yes

Distance from health facility

Off-site (>3 km)

Exclusion from health services

None



Security provided at location

Yes

Conflict-related incidents

No

Areas avoided by women / girls

Yes



Access to primary education

Yes

Distance to nearest education facility

3-5 km

% children attending primary education

51-75%

*The share of collapsed and in danger of collapse shelters in the figure above refers to IDP/returnee shelters only.

WASH

Connections to functioning pipelines: No

Main water purification method: None

Main water source for cooking / washing: Hand Pumps
Main water source for drinking: Hand Pumps

No. functioning boreholes: 2 Non-functioning: 1

Complaints about drinking water quality: Yes

Main problem with water: Too far

Type of toilet: Open defecation No. garbage disposal points:

Main garbage disposal method: No waste disposal Is solid waste a problem? No

Shelter / NFIs

Main shelter type: Tukul

Shelter materials available in nature: Poles, Grass
Shelter mat. available from local market: Poles, Grass

Three most needed NFIs:

Emergency shelter kits, Bedding sets, Mosquito nets

Food

Groups struggling most with food access:

IDPs, Returnees, Host community

Main source of food: Host Community Donation

Reason for lack of market access: NA

Warrap, Gogrial West, Akon North [GPS 9.016229, 27.931055]



Machar

2018-06-19

Location SSID: ssid_SS0802_0022

Postcode: SS080202

Accessibility: Accessible by foot

Community Leader: Yes

Registration: No

Who is being registered: NA

IDPs (not prev. abroad)



IDPs (prev. abroad) 0.0%

Returnees (internal)

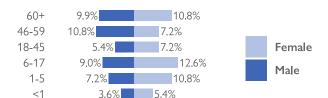
Date of arrival of last IDP group:

Returnees (abroad) 52.5%

No. IDPs: 555 Households: 110

Reason for displacement: Communal Clashes

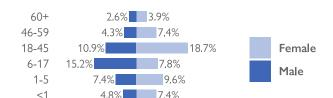
Origin of largest IDP group: Central Equatoria, Juba Origin of 2nd largest IDP group: Northern Bahr El Ghazal. Aweil East



No. returnees: 1153

Households: 207

Reason for displacement: Communal Clashes



Mobility (IDPs)

Date of arrival of first IDP group: 2014-02-17

Have the IDPs been displaced previously?

Three main reasons preventing the majority of IDPs from returning:

Accessibility, Lack of food, House damaged/destroyed

Mobility (returnees)

Date of return of first returnee group: 2015-01-11

Date of return of last returnee group: 2019-03-23

Are there people displaced from this village / neighbourhood who have not returned yet?

Special needs

No. pregnant women:

No. breastfeeding mothers:

Total number of individuals with special needs: 39

Special needs include pregnant and breastfeeding women, separated, orphaned and unaccompanied children, persons with mental or physical disabilities, persons with chronic diseases or serious medical conditions and old people without caregivers.

Protection

Main security provider in the village / neighbourhood: Community Leaders

Health

Most common concern: Malaria Main provider: NGO/INGO

Education

Temporary Learning Spaces Type of facility:

Availability of learning supplies: No Availability of teachers: Yes



Machar (ssid_SS0802_0022) Warrap, Gogrial West



Distance from main water source

<20 min walking

Water fit for human drinking

No

People feel safe collecting water

Yes



% collapsed or in danger of shelters*

Unknown Not reported

Average occupants

Unknown Not reported

Market access (NFIs)

Yes



Conditions of most latrines

Unknown Not reported

Evidence of open defecation

No

Hygiene promotion campaign

No



Access to food

Yes offsite

Frequency of food assistance

Unknown

Not reported

Market access (food)

Yes



Separate male / female latrines

Unknown

Not reported
Toilets / bathrooms lock from inside

Unknown

Not reported

Lighting around all toilets / bathrooms

Unknown

Not reported



Access to health facility

Yes

Distance from health facility

Off-site (<3 km)

Exclusion from health services

None



Security provided at location

Yes

Conflict-related incidents

Yes

Areas avoided by women / girls

Yes



Access to primary education

Yes

Distance to nearest education facility

3-5 km

% children attending primary education

51-75%

*The share of collapsed and in danger of collapse shelters in the figure above refers to IDP/returnee shelters only.

WASH

Connections to functioning pipelines: No

Main water purification method: None

Main water source for cooking / washing: Hand Pumps
Main water source for drinking: Hand Pumps

No. functioning boreholes: 2 Non-functioning: 0

Complaints about drinking water quality: Yes

Main problem with water: Long queue

Type of toilet: Open defecation No. garbage disposal points:

Main garbage disposal method: No waste disposal Is solid waste a problem? No

Shelter / NFIs

Main shelter type: Tukul

Shelter materials available in nature: Poles, Grass
Shelter mat. available from local market: Poles, Grass

Three most needed NFIs:

Emergency shelter kits, Bedding sets

Food

Groups struggling most with food access:

IDPs, Returnees, Host community

Main source of food: Cultivation/Sale of livestock

Reason for lack of market access: NA

Warrap, Gogrial West, Akon North [GPS 9.01192, 27.92462]



Mayen Pajok

IOM DISPLACEMENT TRACKING MATRIX SOUTH SUDAN

Location SSID: ssid_SS0802_0029

Postcode: SS080202

Accessibility: Accessible by car

Community Leader: Yes

Registration: No

Who is being registered: NA

IDPs (not prev. abroad) 40.0%

IDPs (prev. abroad) 0.0%

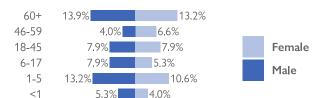
Returnees (internal) 14.2%

Returnees (abroad) 45.8%

No. IDPs: 755 Households: 150

Reason for displacement: Communal Clashes

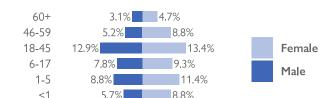
Origin of largest IDP group: Western Bahr El Ghazal, Raja Origin of 2nd largest IDP group: Northern Bahr El Ghazal, Aweil East



No. returnees: 1131

Households: 243

Reason for displacement: Communal Clashes



Mobility (IDPs)

Date of arrival of first IDP group: 2014-02-13 Date of arrival of last IDP group: 2017-04-20

Have the IDPs been displaced previously?

103

Three main reasons preventing the majority of IDPs from returning:

Accessibility, Lack of food, House damaged/destroyed

Mobility (returnees)

Date of return of first returnee group: 2014-02-24 Date of return of last returnee group: 2018-09-29

Are there people displaced from this village / neighbourhood who have not returned yet? Yes

Special needs

No. pregnant women: 7 No. breastfeeding mothers: 10

Total number of individuals with special needs: 48

Special needs include pregnant and breastfeeding women, separated, orphaned and unaccompanied children, persons with mental or physical disabilities, persons with chronic diseases or serious medical conditions and old people without caregivers.

Protection

Main security provider in the village / neighbourhood: Community Leaders

Health

Most common concern: Malaria Main provider: NGO/INGO

Education

Type of facility: Formal Primary Education

Availability of learning supplies: No Availability of teachers: Yes



Mayen Pajok (ssid_SS0802_0029) Warrap, Gogrial West



Distance from main water source

<20 min walking

Water fit for human drinking

Yes

People feel safe collecting water

Yes



% collapsed or in danger of shelters*

Unknown Not reported

Average occupants

Unknown Not reported

Market access (NFIs)

Yes



Conditions of most latrines

Unknown Not reported

Evidence of open defecation

Yes

Hygiene promotion campaign

Yes



Access to food

Yes offsite

Frequency of food assistance

Unknown

Not reported

Market access (food)

Yes



Separate male / female latrines

Unknown

Not reported Toilets / bathrooms lock from inside

Unknown

Not reported

Lighting around all toilets / bathrooms

Unknown

Not reported



Access to health facility

Yes

Distance from health facility

Off-site (<3 km)

Exclusion from health services

None

Shelter / NFIs

Main shelter type:

Three most needed NFIs:



Security provided at location

Yes

Conflict-related incidents

Yes

Areas avoided by women / girls

Yes



Access to primary education

Yes

Distance to nearest education facility

1-2 km

% children attending primary education

51-75%

Poles, Grass Poles, Grass

*The share of collapsed and in danger of collapse shelters in the figure above refers to IDP/returnee shelters only.

WASH

Connections to functioning pipelines: No

Main water purification method: None

Main water source for cooking / washing: Hand Pumps Main water source for drinking: Hand Pumps

No. functioning boreholes:

Complaints about drinking water quality:

Main problem with water: Long queue

Type of toilet: Open defecation No. garbage disposal points:

Main garbage disposal method: Burning

Non-functioning: 0

Is solid waste a problem? No

Food

Groups struggling most with food access: IDPs, Returnees, Host community

Cultivation/Sale of livestock Main source of food:

Emergency shelter kits, Bedding sets, Hygiene kits

Tukul

Reason for lack of market access:

Shelter materials available in nature:

Shelter mat. available from local market:

Warrap, Gogrial West, Alek North [GPS 8.732277, 28.295377]



Abuok Dit

Location SSID: ssid_SS0802_0059

Postcode: SS080203

Accessibility: Accessible by car

Community Leader: Yes

Registration: No

Who is being registered: NA

IDPs (not prev. abroad)

100%

2016-04-10

IDPs (prev. abroad)

Returnees (internal) 0%

Date of arrival of last IDP group:

Returnees (abroad)

0%

0%

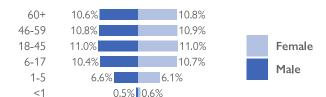
No. IDPs: 2635 Households: 527

Reason for displacement: Communal Clashes

Origin of largest IDP group: Warrap, Gogrial East

Origin of 2nd largest IDP group:

NA. NA



No. returnees: 0

Households: 0

Reason for displacement: NA

Mobility (IDPs)

Date of arrival of first IDP group: 2015-10-15

Three main reasons preventing the majority of IDPs from returning:

Lack of food, House damaged/destroyed, No livelihood

Mobility (returnees)

Date of return of first returnee group: NA

Have the IDPs been displaced previously?

Date of return of last returnee group: NA

Are there people displaced from this village / neighbourhood who have not returned yet?

Special needs

No. pregnant women:

20

No. breastfeeding mothers:

15

Total number of individuals with special needs: 43

Special needs include pregnant and breastfeeding women, separated, orphaned and unaccompanied children, persons with mental or physical disabilities, persons with chronic diseases or serious medical conditions and old people without caregivers.

Protection

Main security provider in the village / neighbourhood: Police militia

Health

Most common concern: Malaria Main provider: NGO/INGO

Education

Type of facility: Formal Primary Education

Availability of learning supplies: No Availability of teachers: Yes



Abuok Dit (ssid_SS0802_0059) Warrap, Gogrial West



Distance from main water source

>20 min walking

Water fit for human drinking

No

People feel safe collecting water

Yes



% collapsed or in danger of shelters*

0-10%

Average occupants

5-6

Market access (NFIs)

Yes



Conditions of most latrines

Unknown
Not reported

Evidence of open defecation

Yes

Hygiene promotion campaign

Yes



Access to food

Yes offsite

Frequency of food assistance

Irregular

Market access (food)

Yes



Separate male / female latrines

Unknown

Not reported
Toilets / bathrooms lock from inside

Unknown

Not reported

Lighting around all toilets / bathrooms

Unknown

Not reported



Access to health facility

Yes

Distance from health facility

Off-site (<3 km)

Exclusion from health services

None



Security provided at location

Yes

Conflict-related incidents

No

Areas avoided by women / girls

No



Access to primary education

Yes

Distance to nearest education facility

3-5 km

% children attending primary education

IDPs, Host community

51-75%

*The share of collapsed and in danger of collapse shelters in the figure above refers to IDP/returnee shelters only.

WASH

Connections to functioning pipelines: No

Main water purification method: None

Main water source for cooking / washing: Unprotected well
Main water source for drinking: Unprotected well

No. functioning boreholes: 10 Non-functioning: 3

Complaints about drinking water quality: Ye

Main problem with water: Long queue

Type of toilet: Open defecation No. garbage disposal points:

Main garbage disposal method: No waste disposal Is solid waste a problem? No

Shelter / NFIs

Main shelter type: Tukul

Shelter materials available in nature: Poles, Bamboo, Grass Shelter mat. available from local market: Poles, Bamboo, Grass

Three most needed NFIs:

Main source of food:

Emergency shelter kits, Hygiene kits, Mosquito nets

Food

Groups struggling most with food access:

Cash assistance

Reason for lack of market access:

78

Warrap, Gogrial West, Alek North [GPS 8.79425, 28.396383]



Makuach

IOM DISPLACEMENT TRACKING MATRIX SOUTH SUDAN

Location SSID: ssid_SS0802_0023

Postcode: SS080203

Accessibility: Accessible by car

Community Leader: Yes

Registration: No

Who is being registered: NA

IDPs (not prev. abroad)

IDPs (prev. abroad)

Returnees (internal)

0%

Returnees (abroad) 0%

No. IDPs: 821 Households: 163

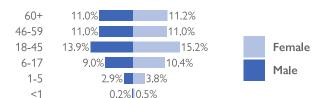
Reason for displacement: Communal Clashes

Origin of largest IDP group: Warrap, Gogrial East

Origin of 2nd largest IDP group:

Origin of 2" largest IDP g

NA, NA



No. returnees: 0

Households: 0

Reason for displacement: NA

Mobility (IDPs)

Date of arrival of first IDP group: 2015-10-03 Date of arrival of last IDP group: 2017-05-27

Have the IDPs been displaced previously?

Three main reasons preventing the majority of IDPs from returning:

House damaged/destroyed, Lack of safety

Mobility (returnees)

Date of return of first returnee group: NA Date of return of last returnee group: NA

Are there people displaced from this village / neighbourhood who have not returned yet?

Special needs

No. pregnant women: 10 No. breastfeeding mothers: 6

Total number of individuals with special needs: 24

Special needs include pregnant and breastfeeding women, separated, orphaned and unaccompanied children, persons with mental or physical disabilities, persons with chronic diseases or serious medical conditions and old people without caregivers.

Protection

Main security provider in the village / neighbourhood: Police militia

Health

Most common concern: Malaria Main provider: NA

Education

Type of facility: Formal Primary Education

Availability of learning supplies: Yes Availability of teachers: Yes



Makuach (ssid_SS0802_0023) Warrap, Gogrial West



Distance from main water source

>20 min walking

Water fit for human drinking

No

People feel safe collecting water

Yes



% collapsed or in danger of shelters*

0-10%

Average occupants

5-6

Market access (NFIs)

Yes



Conditions of most latrines

Unknown
Not reported

Evidence of open defecation

Yes

Hygiene promotion campaign

Yes



Access to food

Yes offsite

Frequency of food assistance

Irregular

Market access (food)

Yes



Separate male / female latrines

Unknown

Not reported

Toilets / bathrooms lock from inside

Unknown

Not reported

Lighting around all toilets / bathrooms

Unknown

Not reported



Access to health facility

No

Distance from health facility

Unknown

Not reported

Exclusion from health services

Unknown

Not reported



Security provided at location

Yes

Conflict-related incidents

No

Areas avoided by women / girls

No



Access to primary education

Yes

Distance to nearest education facility

6-10 km

% children attending primary education

51-75%

*The share of collapsed and in danger of collapse shelters in the figure above refers to IDP/returnee shelters only.

WASH

Connections to functioning pipelines: No

Main water purification method: None

Main water source for cooking / washing: Hand Pumps

Main water source for drinking: Unprotected well

No. functioning boreholes: 5 Non-functioning: 1

Complaints about drinking water quality: Ye

Main problem with water: Long queue

Type of toilet: Open defecation No. garbage disposal points:

Main garbage disposal method: No waste disposal Is solid waste a problem? No

Shelter / NFIs

Main shelter type: Tukul

Shelter materials available in nature: Poles, Bamboo, Rope Shelter mat. available from local market: Poles, Bamboo, Rope

Three most needed NFIs:

Emergency shelter kits, Mosquito nets, Adult Clothing

Food

Groups struggling most with food access:

IDPs, Returnees, Host community

Main source of food: Cash assistance Reason for lack of market access: NA

Warrap, Gogrial West, Alek North [GPS 8.695797, 28.227955]



Mankuach



100%

Location SSID: ssid_SS0802_0026

Postcode: SS080203

Accessibility: Accessible by car

Community Leader: Yes

Registration: No

Who is being registered: NA

IDPs (not prev. abroad)

0%

IDPs (prev. abroad)

Returnees (internal) 0%

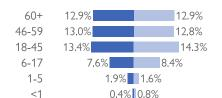
Returnees (abroad) 0%

No. IDPs: 790 Households: 158

Reason for displacement: Conflict

Origin of largest IDP group: Warrap, Gogrial West Origin of 2nd largest IDP group:

NA. NA





No. returnees: 0

Households: 0

Reason for displacement: NA

Mobility (IDPs)

Date of arrival of first IDP group: Date of arrival of last IDP group: 2015-09-22 2017-04-02

Have the IDPs been displaced previously?

Three main reasons preventing the majority of IDPs from returning:

Lack of food, Lack of safety, No livelihood

Mobility (returnees)

Date of return of first returnee group: NA Date of return of last returnee group: NA

Are there people displaced from this village / neighbourhood who have not returned yet?

Special needs

No. pregnant women: 17 No. breastfeeding mothers:

Total number of individuals with special needs: 27

Special needs include pregnant and breastfeeding women, separated, orphaned and unaccompanied children, persons with mental or physical disabilities, persons with chronic diseases or serious medical conditions and old people without caregivers.

Protection

Main security provider in the village / neighbourhood: Police militia

Health

Most common concern: Malaria Main provider: NGO/INGO

Education

Type of facility: Formal Primary Education

Availability of learning supplies: Yes Availability of teachers: Yes



Mankuach (ssid SS0802 0026) Warrap, Gogrial West



Distance from main water source

>20 min walking

Water fit for human drinking

No

People feel safe collecting water

Yes



% collapsed or in danger of shelters*

10-25%

Average occupants

5-6

Market access (NFIs)

Yes



Conditions of most latrines

Unknown Not reported

Evidence of open defecation

Yes

Hygiene promotion campaign

Yes



Access to food

Yes offsite

Frequency of food assistance

Once a month

Market access (food)

Yes



Separate male / female latrines

Unknown

Not reported Toilets / bathrooms lock from inside

Unknown

Not reported

Lighting around all toilets / bathrooms

Unknown

Not reported



Access to health facility

Yes

Distance from health facility

Off-site (>3 km)

Exclusion from health services

None



Security provided at location

Yes

Conflict-related incidents

No

Areas avoided by women / girls

No



Access to primary education

Yes

Distance to nearest education facility

6-10 km

% children attending primary education

51-75%

*The share of collapsed and in danger of collapse shelters in the figure above refers to IDP/returnee shelters only.

WASH

Connections to functioning pipelines: No

Main water purification method: None

Main water source for cooking / washing: Unprotected well Main water source for drinking: Unprotected well

No. functioning boreholes: Non-functioning: 2

Complaints about drinking water quality:

Main problem with water: Long queue

Type of toilet: Open defecation No. garbage disposal points:

Main garbage disposal method: Compost

Is solid waste a problem? No

Groups struggling most with food access:

Main source of food: Reason for lack of market access:

Shelter / NFIs

Main shelter type: Tukul

Shelter materials available in nature: Poles, Bamboo, Rope Shelter mat. available from local market: Poles, Bamboo, Rope

Three most needed NFIs:

Emergency shelter kits, Hygiene kits, Mosquito nets

Food

IDPs. Returnees

Food assistance

Warrap, Gogrial West, Alek North [GPS 8.735805, 28.194255]



Mayom



2017-05-21

100%

Location SSID: ssid SS0802 0030

Postcode: SS080203

Accessibility: Accessible by car

Community Leader: Yes

Registration: No

Who is being registered: NA

IDPs (not prev. abroad)

IDPs (prev. abroad)

0%

Returnees (internal)

0%

Returnees (abroad)

Date of arrival of last IDP group:

0%

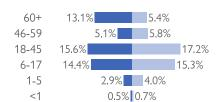
No. IDPs: 1039 Households: 187

Reason for displacement: Conflict

Origin of largest IDP group: Warrap, Gogrial East

Origin of 2nd largest IDP group:

NA, NA





No. returnees: 0 Households: 0

Reason for displacement: NA

Mobility (IDPs)

Date of arrival of first IDP group: 2015-01-11

Have the IDPs been displaced previously?

Three main reasons preventing the majority of IDPs from returning:

Accessibility, Lack of food

Mobility (returnees)

Date of return of first returnee group: NA

Date of return of last returnee group: NA

Are there people displaced from this village / neighbourhood who have not returned yet?

Special needs

No. pregnant women:

13

No. breastfeeding mothers:

11

Total number of individuals with special needs: 33

Special needs include pregnant and breastfeeding women, separated, orphaned and unaccompanied children, persons with mental or physical disabilities, persons with chronic diseases or serious medical conditions and old people without caregivers.

Protection

Main security provider in the village / neighbourhood:

Police militia

Health

Most common concern:

Malaria

Main provider: NGO/INGO

Education

Type of facility:

Formal Primary Education

Availability of learning supplies:

Yes

Availability of teachers:

Yes



Mayom (ssid_SS0802_0030) Warrap, Gogrial West



Distance from main water source

>20 min walking

Water fit for human drinking

No

People feel safe collecting water

Yes



% collapsed or in danger of shelters*

Unknown Not reported

Average occupants

Unknown Not reported

Market access (NFIs)

Yes



Conditions of most latrines

Unknown Not reported

Evidence of open defecation

Yes

Hygiene promotion campaign

Yes



Access to food

Yes onsite

Frequency of food assistance

Once a month

Market access (food)

Yes

Is solid waste a problem? No



Separate male / female latrines

Unknown Not reported

Toilets / bathrooms lock from inside

Unknown

Not reported Lighting around all toilets / bathrooms

> Unknown Not reported



Access to health facility

Yes

Distance from health facility

Off-site (>3 km)

Exclusion from health services

None

Shelter / NFIs

Food

Main shelter type:

Three most needed NFIs:



Security provided at location

Yes

Conflict-related incidents

No

Areas avoided by women / girls

No



Access to primary education

Yes

Distance to nearest education facility

3-5 km

% children attending primary education

Poles, Bamboo, Rope

Poles, Bamboo, Rope

51-75%

*The share of collapsed and in danger of collapse shelters in the figure above refers to IDP/returnee shelters only.

WASH

Connections to functioning pipelines: No

Main water purification method: None

Main water source for cooking / washing: Hand Pumps Main water source for drinking: Hand Pumps

No. functioning boreholes: Non-functioning: 2

Complaints about drinking water quality:

Main problem with water: Long queue

Type of toilet: Open defecation No. garbage disposal points:

Main garbage disposal method: Burning

Groups struggling most with food access:

Shelter materials available in nature:

Shelter mat. available from local market:

Food assistance

Reason for lack of market access:

Returnees, Host community

Main source of food:

Emergency shelter kits, Kitchen sets, Hygiene kits

Tukul



Ngok Kuac



Location SSID: ssid SS0802 0033

Postcode: SS080203

Accessibility: Accessible by other means of transport

Community Leader: Yes

Registration: No

Who is being registered: NA

IDPs (not prev. abroad)

100%

2017-04-15

IDPs (prev. abroad)

Returnees (internal) 0%

Returnees (abroad)

0%

No. IDPs: 986 Households: 197

Reason for displacement: Conflict

Origin of largest IDP group: Warrap, Gogrial East

Origin of 2nd largest IDP group:

NA. NA





No. returnees: 0

Households: 0

Reason for displacement: NA

Mobility (IDPs)

Date of arrival of first IDP group: Date of arrival of last IDP group: 2015-04-11

Have the IDPs been displaced previously?

Three main reasons preventing the majority of IDPs from returning:

Lack of food, Lack of safety

Mobility (returnees)

Date of return of first returnee group: NA Date of return of last returnee group: NA

Are there people displaced from this village / neighbourhood who have not returned yet?

Special needs

No. pregnant women: 13 No. breastfeeding mothers: 10

Total number of individuals with special needs: 31

Special needs include pregnant and breastfeeding women, separated, orphaned and unaccompanied children, persons with mental or physical disabilities, persons with chronic diseases or serious medical conditions and old people without caregivers.

Protection

Main security provider in the village / neighbourhood: Police militia

Health

Most common concern: Malaria Main provider: NGO/INGO

Education

Type of facility: Formal Primary Education

Availability of learning supplies: Yes Availability of teachers: Yes



Ngok Kuac (ssid_SS0802_0033) Warrap, Gogrial West



Distance from main water source

>20 min walking

Water fit for human drinking

No

People feel safe collecting water

Yes



% collapsed or in danger of shelters*

10-25%

Average occupants

5-6

Market access (NFIs)

Yes



Conditions of most latrines

Unknown Not reported

Evidence of open defecation

Yes

Hygiene promotion campaign

Yes



Access to food

Yes offsite

Frequency of food assistance

Irregular

Market access (food)

Yes



Separate male / female latrines

Unknown

Not reported
Toilets / bathrooms lock from inside

Unknown

Not reported

Lighting around all toilets / bathrooms

Unknown

Not reported



Access to health facility

Yes

Distance from health facility

Off-site (>3 km)

Exclusion from health services

None



Security provided at location

Yes

Conflict-related incidents

No

Areas avoided by women / girls

No



Access to primary education

Yes

Distance to nearest education facility

3-5 km

% children attending primary education

51-75%

*The share of collapsed and in danger of collapse shelters in the figure above refers to IDP/returnee shelters only.

WASH

Connections to functioning pipelines: No

Main water purification method: None

Main water source for cooking / washing: Hand Pumps

Main water source for drinking: Unprotected well

No. functioning boreholes: 5 Non-functioning: 1

Complaints about drinking water quality: Ye

Main problem with water: Long queue

Type of toilet: Open defecation No. garbage disposal points:

Main garbage disposal method: No waste disposal Is solid waste a problem? Yes

Shelter / NFIs

Main shelter type: Tukul

Shelter materials available in nature: Poles, Bamboo, Rope, Grass Shelter mat. available from local market: Poles, Bamboo, Rope, Grass

Three most needed NFIs:

Emergency shelter kits, Hygiene kits, Mosquito nets

Food

Groups struggling most with food access:

IDPs, Returnees

Main source of food: Food assistance Reason for lack of market access: NA

86

Warrap, Gogrial West, Alek North [GPS 8.732277, 28.295377]



Tol Anook

2017-05-20

Location SSID: ssid_SS0802_0060

Postcode: SS080203

Accessibility: Accessible by car

Community Leader: Yes

Registration: Yes, paper-based

Who is being registered: IDPs only

100% IDPs (not prev. abroad) IDPs (prev. abroad) 0% Returnees (internal) 0%

0%

Returnees (abroad)

No. IDPs: 1900 Households: 380

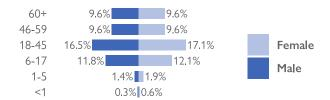
Reason for displacement: Communal Clashes

Origin of largest IDP group:

Warrap, Gogrial East

Origin of 2nd largest IDP group:

NA. NA



No. returnees: 0

Households: 0

Reason for displacement: NA

Mobility (IDPs)

Date of arrival of first IDP group: Date of arrival of last IDP group: 2014-11-12

Have the IDPs been displaced previously?

Three main reasons preventing the majority of IDPs from returning:

Lack of food, House damaged/destroyed, No livelihood

Mobility (returnees)

Date of return of first returnee group: NA Date of return of last returnee group: NA

Are there people displaced from this village / neighbourhood who have not returned yet?

Special needs

No. pregnant women: 15 No. breastfeeding mothers: 11

Total number of individuals with special needs: 35

Special needs include pregnant and breastfeeding women, separated, orphaned and unaccompanied children, persons with mental or physical disabilities, persons with chronic diseases or serious medical conditions and old people without caregivers.

Protection

Main security provider in the village / neighbourhood: Police militia

Health

Most common concern: Malaria Main provider: NGO/INGO

Education

Type of facility: Formal Primary Education

Availability of learning supplies: Yes Availability of teachers: Yes



Tol Anook (ssid_SS0802_0060) Warrap, Gogrial West



Distance from main water source

>20 min walking

Water fit for human drinking

No

People feel safe collecting water

Yes



% collapsed or in danger of shelters*

0-10%

Average occupants

5-6

Market access (NFIs)

Yes



Conditions of most latrines

Unknown

Not reported

Evidence of open defecation

Yes

Hygiene promotion campaign

Yes



Access to food

Yes offsite

Frequency of food assistance

Irregular

Market access (food)

Yes



Separate male / female latrines

Unknown

Not reported

Toilets / bathrooms lock from inside

Unknown

Not reported

Lighting around all toilets / bathrooms

Unknown

Not reported



Access to health facility

Yes

Distance from health facility

Off-site (<3 km)

Exclusion from health services

None



Security provided at location

Yes

Conflict-related incidents

No

Areas avoided by women / girls

No



Access to primary education

Yes

Distance to nearest education facility

3-5 km

% children attending primary education

51-75%

IDPs

*The share of collapsed and in danger of collapse shelters in the figure above refers to IDP/returnee shelters only.

WASH

Connections to functioning pipelines: No

Main water purification method: None

Main water source for cooking / washing: Unprotected well
Main water source for drinking: Unprotected well

No. functioning boreholes: 7 Non-functioning: 3

Complaints about drinking water quality: Ye

Main problem with water: Long queue

Type of toilet: Open defecation No. garbage disposal points:

Main garbage disposal method: No waste disposal Is solid waste a problem? No

Shelter / NFIs

Main shelter type: Tukul

Shelter materials available in nature: Poles, Bamboo, Rope, Grass Shelter mat. available from local market: Poles, Bamboo, Rope, Grass

Three most needed NFIs:

Emergency shelter kits, Hygiene kits, Mosquito nets

Food

Groups struggling most with food access:

Main source of food: Cash assistance Reason for lack of market access: NA



Alekaguok

2017-01-01

Location SSID: ssid SS0802 0044

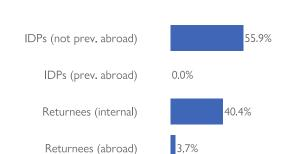
Postcode: SS080204

Accessibility: Accessible by car

Community Leader: Yes

Registration: Yes, paper-based

Who is being registered: IDPs, returnees and host community



No. IDPs: 858 Households: 165

Reason for displacement: Conflict

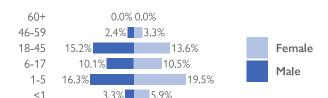
Origin of largest IDP group: Warrap, Gogrial West Origin of 2nd largest IDP group:

NA. NA



No. returnees: 676 Households: 97

Reason for displacement: Conflict



Mobility (IDPs)

Date of arrival of first IDP group: 2016-01-01

Have the IDPs been displaced previously?

Three main reasons preventing the majority of IDPs from returning:

Lack of food, House damaged/destroyed, Lack of safety

Mobility (returnees)

Date of return of first returnee group: 2018-01-01 Date of return of last returnee group: 2019-01-01

Are there people displaced from this village / neighbourhood who have not returned yet?

Special needs

No. pregnant women: 52

No. breastfeeding mothers:

Date of arrival of last IDP group:

Total number of individuals with special needs: 166

Special needs include pregnant and breastfeeding women, separated, orphaned and unaccompanied children, persons with mental or physical disabilities, persons with chronic diseases or serious medical conditions and old people without caregivers.

Protection

Main security provider in the village / neighbourhood: Local Authorities

Health

Most common concern: Malaria Main provider: NGO/INGO

Education

Type of facility: Formal Primary Education

Availability of learning supplies: Yes Availability of teachers: Yes



Alekaguok (ssid_SS0802_0044) Warrap, Gogrial West



Distance from main water source

<20 min walking

Water fit for human drinking

Yes

People feel safe collecting water

No



% collapsed or in danger of shelters*

Unknown Not reported

Average occupants

Unknown Not reported

Market access (NFIs)

Yes



Conditions of most latrines

Unknown Not reported

Evidence of open defecation

Yes

Hygiene promotion campaign

Yes



Access to food

Yes offsite

Frequency of food assistance

Once a month

Market access (food)

Yes



Separate male / female latrines

Unknown

Not reported Toilets / bathrooms lock from inside

Unknown

Not reported

Lighting around all toilets / bathrooms

Unknown

Not reported



Access to health facility

Yes

Distance from health facility

Off-site (>3 km)

Exclusion from health services

None

Shelter / NFIs

Main shelter type:

Three most needed NFIs:



Security provided at location

Yes

Conflict-related incidents

No

Areas avoided by women / girls

No



Access to primary education

Yes

Distance to nearest education facility

3-5 km

% children attending primary education

51-75%

Poles, Rope, Grass

*The share of collapsed and in danger of collapse shelters in the figure above refers to IDP/returnee shelters only.

WASH

Connections to functioning pipelines: No Main water purification method: Filtering

Main water source for cooking / washing: Hand Pumps Protected well Main water source for drinking:

No. functioning boreholes: Non-functioning: 3

Complaints about drinking water quality: Yes

Main problem with water: Insufficient amount

Type of toilet: Open defecation No. garbage disposal points: 10

Main garbage disposal method: Burning

Is solid waste a problem? No

Food

Groups struggling most with food access:

Shelter materials available in nature:

Shelter mat. available from local market:

IDPs, Returnees, Host community

Poles, Bamboo, Rope, Grass

Main source of food: Food assistance

Reason for lack of market access:

Tukul

Emergency shelter kits, Kitchen sets, Hygiene kits

90

Warrap, Gogrial West, Alek South [GPS 8.55135, 28.3129]



Ameeth



2017-01-01

Location SSID: ssid_SS0802_0013

Postcode: SS080204

Accessibility: Accessible by car

Community Leader: Yes

Registration: Yes, paper-based

Who is being registered: IDPs only

IDPs (not prev. abroad)

IDPs (prev. abroad)

Returnees (internal)

0%

0%

Returnees (abroad)

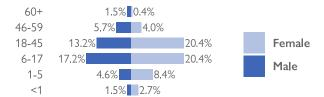
No. IDPs: 476 Households: 90

Reason for displacement: Communal Clashes

Origin of largest IDP group: Warrap, Gogrial West

Origin of 2^{nd} largest IDP group:

Warrap, Gogrial West



No. returnees: 0

Households: 0

Reason for displacement: NA

Mobility (IDPs)

Date of arrival of first IDP group: 2016-01-01 Date of arrival of last IDP group:

Have the IDPs been displaced previously?

Three main reasons preventing the majority of IDPs from returning:

Lack of food, House damaged/destroyed, Lack of safety

Mobility (returnees)

Date of return of first returnee group: NA Date of return of last returnee group: NA

Are there people displaced from this village / neighbourhood who have not returned yet?

Special needs

No. pregnant women: 16 No. breastfeeding mothers: 8

Total number of individuals with special needs: 24

Special needs include pregnant and breastfeeding women, separated, orphaned and unaccompanied children, persons with mental or physical disabilities, persons with chronic diseases or serious medical conditions and old people without caregivers.

Protection

Main security provider in the village / neighbourhood: Local Authorities

Health

Most common concern: Malaria Main provider: NA

Education

Type of facility: NA

Availability of learning supplies: NA Availability of teachers: NA



Ameeth (ssid_SS0802_0013) Warrap, Gogrial West



Distance from main water source

>20 min walking

Water fit for human drinking

No

People feel safe collecting water

No



% collapsed or in danger of shelters*

25-50%

Average occupants

5-6

Market access (NFIs)

No



Conditions of most latrines

Unknown Not reported

Evidence of open defecation

Yes

Hygiene promotion campaign

Yes



Access to food

Yes offsite

Frequency of food assistance

Once a month

Market access (food)

No



Separate male / female latrines

Unknown
Not reported

Toilets / bathrooms lock from inside

Unknown

Not reported

Lighting around all toilets / bathrooms

Unknown

Not reported



Access to health facility

No

Distance from health facility

Unknown

Not reported

Exclusion from health services

Unknown

Not reported



Security provided at location

Yes

Conflict-related incidents

Unknown

Not reported

Areas avoided by women / girls

No



Access to primary education

No

Distance to nearest education facility

Unknown

Not reported

% children attending primary education

Unknown

Not reported

*The share of collapsed and in danger of collapse shelters in the figure above refers to IDP/returnee shelters only.

WASH

Connections to functioning pipelines: No

Main water purification method: Filtering

Main water source for cooking / washing: Hand Pumps
Main water source for drinking: Hand Pumps

No. functioning boreholes: 1 Non-functioning: 1

Complaints about drinking water quality: Yes

Main problem with water: Insufficient amount

Type of toilet: Open defecation No. garbage disposal points:

Main garbage disposal method: No waste disposal Is solid waste a problem? No

Shelter / NFIs

Main shelter type: Tukul

Shelter materials available in nature: Poles, Bamboo, Rope, Grass

Shelter mat. available from local market: Poles, Rope, Grass

Three most needed NFIs:

Emergency shelter kits, Kitchen sets, Hygiene kits

Food

Groups struggling most with food access:

IDPs, Host community

Main source of food: Food assistance

Reason for lack of market access: Distance



Malual-Awien



Location SSID: ssid_SS0802_0025

Postcode: SS080204

Accessibility: Accessible by other means of transport

Community Leader: Yes

Registration: Yes, paper-based

Who is being registered: IDPs, returnees and host community



IDPs (not prev. abroad)

IDPs (prev. abroad)

0.0%

Returnees (internal)

82.8%

2017-01-01

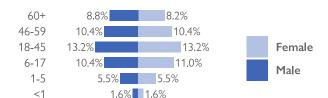
Returnees (abroad) 0.0%

No. IDPs: 182 Households: 35

Reason for displacement: Communal Clashes

Origin of largest IDP group: Warrap, Gogrial West Origin of 2nd largest IDP group:

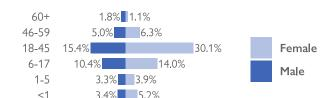
NA. NA



No. returnees: 877

Households: 175

Reason for displacement: Communal Clashes



Mobility (IDPs)

Date of arrival of first IDP group: Date of arrival of last IDP group: 2016-01-01

Have the IDPs been displaced previously?

Three main reasons preventing the majority of IDPs from returning:

Lack of food, House damaged/destroyed, Lack of safety

Mobility (returnees)

Date of return of first returnee group: 2018-01-01 Date of return of last returnee group: 2019-01-01

Are there people displaced from this village / neighbourhood who have not returned yet?

Special needs

No. pregnant women: 21 No. breastfeeding mothers: 24

Total number of individuals with special needs: 68

Special needs include pregnant and breastfeeding women, separated, orphaned and unaccompanied children, persons with mental or physical disabilities, persons with chronic diseases or serious medical conditions and old people without caregivers.

Protection

Main security provider in the village / neighbourhood: Local Authorities

Health

Most common concern: Malaria Main provider: NA

Education

Type of facility: NA

Availability of learning supplies: NA Availability of teachers: NA



Malual-Awien (ssid SS0802 0025) Warrap, Gogrial West



Distance from main water source

>20 min walking

Water fit for human drinking

No

People feel safe collecting water

No



% collapsed or in danger of shelters*

Unknown Not reported

Average occupants

Unknown Not reported

Market access (NFIs)

No



Conditions of most latrines

Unknown

Not reported Evidence of open defecation

Yes

Hygiene promotion campaign

No



Access to food

Yes offsite

Frequency of food assistance

Once a month

Market access (food)

No



Separate male / female latrines

Unknown

Not reported Toilets / bathrooms lock from inside

Unknown

Not reported

Lighting around all toilets / bathrooms

Unknown

Not reported



Access to health facility

No

Distance from health facility

Unknown

Not reported

Exclusion from health services

Shelter / NFIs

Main shelter type:

Three most needed NFIs:

Unknown Not reported

Security provided at location

Yes

Conflict-related incidents

Unknown

Not reported

Areas avoided by women / girls

No



Access to primary education

No

Distance to nearest education facility

Unknown

Not reported

% children attending primary education

Poles, Bamboo, Rope, Grass

Unknown

Not reported

Poles, Rope, Grass

*The share of collapsed and in danger of collapse shelters in the figure above refers to IDP/returnee shelters only.

WASH

Connections to functioning pipelines: No

Main water purification method: Filtering

Main water source for cooking / washing: Hand Pumps Main water source for drinking: Hand Pumps

No. functioning boreholes:

Complaints about drinking water quality:

Main problem with water: Insufficient amount

Type of toilet: Open defecation No. garbage disposal points:

Main garbage disposal method: Burning

Non-functioning: 2

Is solid waste a problem? No

Food

Groups struggling most with food access:

Shelter materials available in nature:

Shelter mat. available from local market:

IDPs. Returnees

Main source of food: Food assistance

Tukul

Emergency shelter kits, Kitchen sets, Mosquito nets

Reason for lack of market access: Distance

Warrap, Gogrial West, Alek South [GPS 8.624015, 28.120766]



Nyandior

Location SSID: ssid SS0802 0034

Postcode: SS080204

Accessibility: Accessible by other means of transport

Community Leader: Yes

Registration: Yes, paper-based

Who is being registered: IDPs, returnees and host community

IDPs (not prev. abroad)



IDPs (prev. abroad)

0.0%

Returnees (internal)

79.4%

Returnees (abroad)

0.0%

No. IDPs: 141 Households: 30

Reason for displacement: Communal Clashes

Origin of largest IDP group: Warrap, Gogrial West

Origin of 2nd largest IDP group:

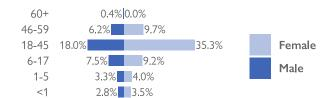
NA. NA



No. returnees: 544

Households: 97

Reason for displacement: Communal Clashes



Mobility (IDPs)

Date of arrival of first IDP group:

2016-01-01

Date of arrival of last IDP group:

2017-01-01

Have the IDPs been displaced previously?

Three main reasons preventing the majority of IDPs from returning:

Lack of food, House damaged/destroyed, Lack of safety

Mobility (returnees)

Date of return of first returnee group: 2018-01-01

Date of return of last returnee group: 2019-01-01

Are there people displaced from this village / neighbourhood who have not returned yet?

Special needs

No. pregnant women:

20

No. breastfeeding mothers:

20

Total number of individuals with special needs: 67

Special needs include pregnant and breastfeeding women, separated, orphaned and unaccompanied children, persons with mental or physical disabilities, persons with chronic diseases or serious medical conditions and old people without caregivers.

Protection

Main security provider in the village / neighbourhood: Local Authorities

Health

Most common concern: Malaria Main provider: NA

Education

Type of facility: NA

Availability of learning supplies: NA Availability of teachers:

NA



Nyandior (ssid_SS0802_0034) Warrap, Gogrial West



Distance from main water source

Unknown

Not reported
Water fit for human drinking

No

People feel safe collecting water

No



% collapsed or in danger of shelters*

Unknown Not reported

Average occupants

Unknown Not reported

Market access (NFIs)

No



Conditions of most latrines

Unknown

Not reported

Evidence of open defecation

Yes

Hygiene promotion campaign

No



Access to food

Yes offsite

Frequency of food assistance

Once a month

Market access (food)

No



Separate male / female latrines

Unknown

Not reported

Toilets / bathrooms lock from inside

Unknown

Not reported

Lighting around all toilets / bathrooms

Unknown

Not reported



Access to health facility

No

Distance from health facility

Unknown

Not reported

Exclusion from health services

Unknown Not reported



Security provided at location

Yes

Conflict-related incidents

Unknown

Not reported

Areas avoided by women / girls

No



Access to primary education

No

Distance to nearest education facility

Unknown

Not reported

% children attending primary education

Unknown

Not reported

*The share of collapsed and in danger of collapse shelters in the figure above refers to IDP/returnee shelters only.

WASH

Connections to functioning pipelines: No

Main water purification method: Filtering

Main water source for cooking / washing: Hand Pumps
Main water source for drinking: Hand Pumps

No. functioning boreholes: 1 Non-functioning: 0

Complaints about drinking water quality: Yes

Main problem with water: Insufficient amount

Type of toilet: Open defecation No. garbage disposal points:

Main garbage disposal method: Burning Is solid waste a problem? No

Shelter / NFIs

Main shelter type: Tukul

Shelter materials available in nature: Poles, Bamboo, Rope, Grass

Shelter mat. available from local market:

Poles, Bamboo, Rope, Grass

Three most needed NFIs:

Emergency shelter kits, Kitchen sets, Mosquito nets

Food

Groups struggling most with food access:

IDPs, Returnees

Main source of food: Food assistance

Reason for lack of market access: Distance

Warrap, Gogrial West, Alek South [GPS 8.615765, 28.187474]



Pajookbeek

IOM DISPLACEMENT TRACKING MATRIX SOUTH SUDAN

Location SSID: ssid_SS0802_0037

Postcode: SS080204

Accessibility: Accessible by car

Community Leader: Yes

Registration: Yes, paper-based

Who is being registered: IDPs and returnees

IDPs (not prev. abroad)

IDPs (prev. abroad)

Returnees (internal)

0%

0%

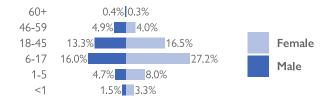
Returnees (abroad)

No. IDPs: 729 Households: 121

Reason for displacement: Communal Clashes

Origin of largest IDP group: Warrap, Gogrial West Origin of 2nd largest IDP group:

NA. NA



No. returnees: 0

Households: 0

Reason for displacement: NA

Mobility (IDPs)

Date of arrival of first IDP group: 2016-01-01 Date of arrival of last IDP group: 2017-01-01

Have the IDPs been displaced previously?

Yes

Three main reasons preventing the majority of IDPs from returning:

Accessibility, Lack of food, Lack of safety

Mobility (returnees)

Date of return of first returnee group: 2018-01-01 Date of return of last returnee group: 2019-01-01

Are there people displaced from this village / neighbourhood who have not returned yet? Yes

Special needs

No. pregnant women: 30 No. breastfeeding mothers: 28

Total number of individuals with special needs: 58

Special needs include pregnant and breastfeeding women, separated, orphaned and unaccompanied children, persons with mental or physical disabilities, persons with chronic diseases or serious medical conditions and old people without caregivers.

Protection

Main security provider in the village / neighbourhood: Local Authorities

Health

Most common concern: Malaria Main provider: Government

Education

Type of facility: Formal Primary Education

Availability of learning supplies: No Availability of teachers: Yes



Pajookbeek (ssid_SS0802_0037) Warrap, Gogrial West



Distance from main water source

>20 min walking

Water fit for human drinking

No

People feel safe collecting water

No



% collapsed or in danger of shelters*

Unknown Not reported

Average occupants

Unknown
Not reported

Market access (NFIs)

No



Conditions of most latrines

Unknown Not reported

Evidence of open defecation

Yes

Hygiene promotion campaign

No



Access to food

Yes offsite

Frequency of food assistance

Once a month

Market access (food)

No



Separate male / female latrines

Unknown
Not reported

Toilets / bathrooms lock from inside

Unknown

Not reported

Lighting around all toilets / bathrooms

Unknown

Not reported



Access to health facility

Yes

Distance from health facility

Mobile clinic / HEW

Exclusion from health services

None



Security provided at location

Yes

Conflict-related incidents

Yes

Areas avoided by women / girls

No



Access to primary education

Yes

Distance to nearest education facility

6-10 km

% children attending primary education

25-50%

*The share of collapsed and in danger of collapse shelters in the figure above refers to IDP/returnee shelters only.

WASH

Connections to functioning pipelines: No

Main water purification method: Tablets

Main water source for cooking / washing: Hand Pumps
Main water source for drinking: Hand Pumps

No. functioning boreholes: 1 Non-functioning: 0

Complaints about drinking water quality: Yes

Main problem with water: Insufficient amount

Type of toilet: Open defecation No. garbage disposal points:

Main garbage disposal method: No waste disposal Is solid waste a problem? Yes

Shelter / NFIs

Main shelter type: Tukul

Shelter materials available in nature: Poles, Bamboo, Rope, Grass Shelter mat. available from local market: Poles, Bamboo, Rope, Grass

Three most needed NFIs:

Emergency shelter kits, Bedding sets, Mosquito nets

Food

Groups struggling most with food access:

IDPs, Host community

Main source of food: Food assistance

Reason for lack of market access: Distance



Alueth



49.1%

2018-02-20

Location SSID: ssid SS0802 0050

Postcode: SS080205

Accessibility: Accessible by foot

Community Leader: Yes

Registration: No

Who is being registered: NA

IDPs (not prev. abroad) 0.0%

IDPs (prev. abroad)

50.9% Returnees (internal)

Returnees (abroad)

0.0%

No. IDPs: 414 Households: 74

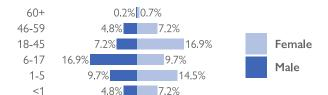
Reason for displacement: Conflict

Origin of largest IDP group:

Unity, Leer

Origin of 2nd largest IDP group:

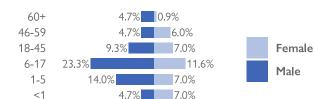
Lakes. Rumbek Centre



No. returnees: 430

Households: 80

Reason for displacement: Conflict



Mobility (IDPs)

Date of arrival of first IDP group: Date of arrival of last IDP group: 2016-03-14

Have the IDPs been displaced previously?

Three main reasons preventing the majority of IDPs from returning:

Accessibility, Lack of food, Lack of safety

Mobility (returnees)

Date of return of first returnee group: 2016-01-20

Date of return of last returnee group: 2019-02-17

Are there people displaced from this village / neighbourhood who have not returned yet? Yes

Special needs

No. pregnant women:

No. breastfeeding mothers:

Total number of individuals with special needs: 35

Special needs include pregnant and breastfeeding women, separated, orphaned and unaccompanied children, persons with mental or physical disabilities, persons with chronic diseases or serious medical conditions and old people without caregivers.

Protection

Main security provider in the village / neighbourhood: Community Leaders

Health

Most common concern: Diarrhea Main provider: NGO/INGO

Education

Temporary Learning Spaces Type of facility:

Availability of learning supplies: No Availability of teachers: Yes



Alueth (ssid_SS0802_0050) Warrap, Gogrial West



Distance from main water source

<20 min walking

Water fit for human drinking

Yes

People feel safe collecting water

Yes



% collapsed or in danger of shelters*

Unknown Not reported

Average occupants

Unknown Not reported

Market access (NFIs)

Yes



Conditions of most latrines

Unknown Not reported

Evidence of open defecation

Yes

Hygiene promotion campaign

Yes



Access to food

Yes offsite

Frequency of food assistance

Unknown

Not reported

Market access (food)

Yes



Separate male / female latrines

Unknown

Not reported
Toilets / bathrooms lock from inside

Unknown

Not reported

Lighting around all toilets / bathrooms

Unknown

Not reported



Access to health facility

Yes

Distance from health facility

Off-site (>3 km)

Exclusion from health services

None



Security provided at location

Yes

Conflict-related incidents

Unknown

Not reported

Areas avoided by women / girls

Yes



Access to primary education

Yes

Distance to nearest education facility

1-2 km

% children attending primary education

<25%

*The share of collapsed and in danger of collapse shelters in the figure above refers to IDP/returnee shelters only.

WASH

Connections to functioning pipelines: No

Main water purification method: None

Main water source for cooking / washing: Hand Pumps
Main water source for drinking: Hand Pumps

No. functioning boreholes: 2 Non-functioning: 0

Complaints about drinking water quality: No Main problem with water: NA

Type of toilet: Open defecation No. garbage disposal points: C

Main garbage disposal method: No waste disposal Is solid waste a problem? No

Shelter / NFIs

Main shelter type: Tukul

Shelter materials available in nature: Poles, Grass
Shelter mat. available from local market: Poles, Grass

Three most needed NFIs:

Emergency shelter kits, Bedding sets

Food

Groups struggling most with food access:

IDPs, Returnees, Host community

Main source of food: Host Community Donation

Reason for lack of market access: NA

Warrap, Gogrial West, Alek West [GPS 8.81481, 28.068433]



Keet

SOUTH SUDAN

Location SSID: ssid SS0802 0019

Postcode: SS080205

Accessibility: Accessible by car

Community Leader: Yes

Registration: No

Who is being registered: NA

IDPs (not prev. abroad)



IDPs (prev. abroad)

1.9%

Returnees (internal)

0.0%

Returnees (abroad)



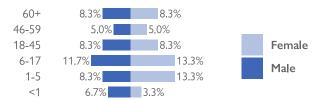
No. IDPs: 600 Households: 135

Reason for displacement: Communal Clashes

Origin of largest IDP group: Lakes. Rumbek Centre

Origin of 2nd largest IDP group:

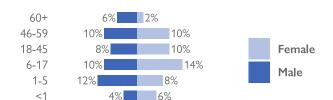
NA. NA



No. returnees: 500

Households: 100

Reason for displacement: Communal Clashes



Mobility (IDPs)

Date of arrival of first IDP group: 2016-01-01 Date of arrival of last IDP group:

2018-02-11

Have the IDPs been displaced previously?

Three main reasons preventing the majority of IDPs from returning:

Accessibility, Lack of food, House damaged/destroyed

Mobility (returnees)

Date of return of first returnee group: 2014-04-13

Date of return of last returnee group: 2018-01-20

Are there people displaced from this village / neighbourhood who have not returned yet?

96

Special needs

No. pregnant women:

13

No. breastfeeding mothers:

Total number of individuals with special needs:

Special needs include pregnant and breastfeeding women, separated, orphaned and unaccompanied children, persons with mental or physical disabilities, persons with chronic diseases or serious medical conditions and old people without caregivers.

Protection

Main security provider in the village / neighbourhood: Community Leaders

Health

Most common concern: Diarrhea Main provider: NGO/INGO

Education

Type of facility: Formal Primary Education

Availability of learning supplies: Yes Availability of teachers: Yes



Keet (ssid SS0802 0019) Warrap, Gogrial West



Distance from main water source

>20 min walking

Water fit for human drinking

Yes

People feel safe collecting water

Yes



% collapsed or in danger of shelters*

Unknown Not reported

Average occupants

Unknown Not reported

Market access (NFIs)

Yes



Conditions of most latrines

Unknown Not reported

Evidence of open defecation

Yes

Hygiene promotion campaign

No



Access to food

Yes offsite

Frequency of food assistance

Unknown

Not reported

Market access (food)

Yes



Separate male / female latrines

Unknown

Not reported

Toilets / bathrooms lock from inside

Unknown

Not reported

Lighting around all toilets / bathrooms

Unknown

Not reported



Access to health facility

Yes

Distance from health facility

Off-site (<3 km)

Exclusion from health services

None



Security provided at location

Yes

Conflict-related incidents

Unknown

Not reported

Areas avoided by women / girls

Yes



Access to primary education

Yes

Distance to nearest education facility

3-5 km

% children attending primary education

51-75%

*The share of collapsed and in danger of collapse shelters in the figure above refers to IDP/returnee shelters only.

WASH

Connections to functioning pipelines: No

Main water purification method: Boiling

Main water source for cooking / washing: Hand Pumps Main water source for drinking: Hand Pumps

No. functioning boreholes: Non-functioning: 0

Complaints about drinking water quality: Main problem with water: NA

Type of toilet: Open defecation No. garbage disposal points:

Main garbage disposal method: Burning

Is solid waste a problem? No

Shelter / NFIs

Main shelter type: Tukul

Shelter materials available in nature: Poles, Grass Poles, Grass Shelter mat. available from local market:

Three most needed NFIs:

Emergency shelter kits, Bedding sets, Mosquito nets

Food

Groups struggling most with food access:

IDPs, Returnees, Host community

Main source of food: Host Community Donation

Reason for lack of market access: NA



Madhan



52.5%

Location SSID: ssid_SS0802_0053

Postcode: SS080205

Accessibility: Accessible by car IDPs (prev. abroad) 0.0%

Community Leader: Yes

Registration: Yes, paper-based

Who is being registered: IDPs, returnees and host community

Returnees (internal) 47.5%

Returnees (abroad) 0.0%

IDPs (not prev. abroad)

No. IDPs: 784 Households: 140

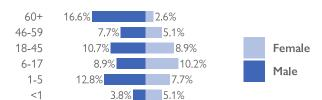
Reason for displacement: Conflict

Origin of largest IDP group:

Lakes, Yirol West

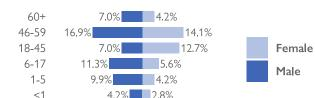
Origin of 2nd largest IDP group:

NA, NA



No. returnees: 710 Households: 120

Reason for displacement: Conflict



Mobility (IDPs)

Date of arrival of first IDP group: 2015-01-11 Date of arrival of last IDP group: 2018-08-19

Have the IDPs been displaced previously?

Three main reasons preventing the majority of IDPs from returning:

Accessibility, Lack of food, Lack of safety

Mobility (returnees)

Date of return of first returnee group: 2014-03-23 Date of return of last returnee group: 2018-01-12

Are there people displaced from this village / neighbourhood who have not returned yet?

Special needs

No. pregnant women: 4 No. breastfeeding mothers: 8

Total number of individuals with special needs: 43

Special needs include pregnant and breastfeeding women, separated, orphaned and unaccompanied children, persons with mental or physical disabilities, persons with chronic diseases or serious medical conditions and old people without caregivers.

Protection

Main security provider in the village / neighbourhood: Local Authorities

Health

Most common concern: Malaria Main provider: NGO/INGO

Education

Type of facility: Temporary Learning Spaces

Availability of learning supplies: No Availability of teachers: Yes



Madhan (ssid SS0802 0053) Warrap, Gogrial West



Distance from main water source

<20 min walking

Water fit for human drinking

No

People feel safe collecting water

Yes



% collapsed or in danger of shelters*

Unknown Not reported

Average occupants

Unknown Not reported

Market access (NFIs)

No



Conditions of most latrines

Unknown Not reported

Evidence of open defecation

Yes

Hygiene promotion campaign

Yes



Access to food

Yes onsite

Frequency of food assistance

Unknown

Not reported

Market access (food)

Yes



Separate male / female latrines

Unknown

Not reported Toilets / bathrooms lock from inside

Unknown

Not reported

Lighting around all toilets / bathrooms

Unknown

Not reported



Access to health facility

Yes

Distance from health facility

On-site (>3 km)

Exclusion from health services

None



Security provided at location

Yes

Conflict-related incidents

No

Areas avoided by women / girls

No



Access to primary education

Yes

Distance to nearest education facility

3-5 km

% children attending primary education

25-50%

*The share of collapsed and in danger of collapse shelters in the figure above refers to IDP/returnee shelters only.

WASH

Connections to functioning pipelines: No

Main water purification method: Filtering

Main water source for cooking / washing: Hand Pumps Main water source for drinking: Hand Pumps

No. functioning boreholes: Non-functioning: 0

Complaints about drinking water quality:

Main problem with water: Long queue

Type of toilet: Open defecation No. garbage disposal points:

Main garbage disposal method: Garbage pit Is solid waste a problem? No

Shelter / NFIs

Main shelter type: Tukul

Shelter materials available in nature: Poles, Grass Poles, Grass Shelter mat. available from local market:

Three most needed NFIs:

Emergency shelter kits, Kitchen sets, Bedding sets

Food

Groups struggling most with food access:

IDPs, Returnees, Host community

Cultivation/Sale of livestock Main source of food:

Reason for lack of market access: NA

Warrap, Gogrial West, Alek West [GPS 8.963543, 28.084788]



Maper

Location SSID: ssid SS0802 0027

Postcode: SS080205

Accessibility: Accessible by foot

Community Leader: Yes

Registration: No

Who is being registered: NA



IDPs (not prev. abroad)



IDPs (prev. abroad)

Returnees (internal)

Returnees (abroad)

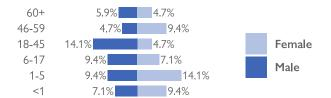


0%

No. IDPs: 425 Households: 86

Reason for displacement: Communal Clashes

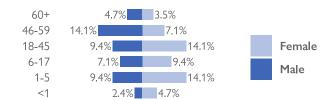
Origin of largest IDP group: Western Bahr El Ghazal, Wau Origin of 2nd largest IDP group: Northern Bahr El Ghazal, Aweil Centre



No. returnees: 425

Households: 85

Reason for displacement: Communal Clashes



Mobility (IDPs)

Date of arrival of first IDP group: 2016-01-11

Date of arrival of last IDP group:

2018-02-10

Have the IDPs been displaced previously?

Three main reasons preventing the majority of IDPs from returning:

Lack of food, House damaged/destroyed, Lack of safety

Mobility (returnees)

Date of return of first returnee group: 2014-04-11

Date of return of last returnee group: 2019-02-22

Are there people displaced from this village / neighbourhood who have not returned yet?

Yes

Special needs

No. pregnant women:

12

No. breastfeeding mothers:

15

Total number of individuals with special needs: 101

Special needs include pregnant and breastfeeding women, separated, orphaned and unaccompanied children, persons with mental or physical disabilities, persons with chronic diseases or serious medical conditions and old people without caregivers.

Protection

Main security provider in the village / neighbourhood: Community Leaders

Health

Most common concern: Malaria Main provider: NGO/INGO

Education

Temporary Learning Spaces Type of facility:

Availability of learning supplies: Unknown Availability of teachers: No



Maper (ssid_SS0802_0027) Warrap, Gogrial West



Distance from main water source

>20 min walking

Water fit for human drinking

No

People feel safe collecting water

Yes



% collapsed or in danger of shelters*

Unknown Not reported

Average occupants

Unknown Not reported

Market access (NFIs)

No



Conditions of most latrines

Unknown

Not reported

Evidence of open defecation

Yes

Hygiene promotion campaign

No



Access to food

Yes offsite

Frequency of food assistance

Unknown

Not reported

Market access (food)

Yes



Separate male / female latrines

Unknown

Not reported Toilets / bathrooms lock from inside

Unknown

Not reported

Lighting around all toilets / bathrooms

Unknown

Not reported



Access to health facility

Yes

Distance from health facility

Off-site (>3 km)

Exclusion from health services

None

Shelter / NFIs

Food

Main shelter type:

Three most needed NFIs:



Security provided at location

Yes

Conflict-related incidents

Unknown

Not reported

Areas avoided by women / girls

Yes



Access to primary education

Yes

Distance to nearest education facility

3-5 km

% children attending primary education

51-75%

Poles, Rope, Grass

Poles, Rope, Grass

*The share of collapsed and in danger of collapse shelters in the figure above refers to IDP/returnee shelters only.

WASH

Connections to functioning pipelines: No

Main water purification method: **Tablets**

Main water source for cooking / washing: Hand Pumps Main water source for drinking: Lake/river

No. functioning boreholes: Non-functioning: 0

Complaints about drinking water quality: Yes Main problem with water: Too far

Type of toilet: Open defecation No. garbage disposal points:

Main garbage disposal method: Burning

Is solid waste a problem? No

Groups struggling most with food access:

Shelter materials available in nature:

Shelter mat. available from local market:

IDPs, Returnees, Host community

Cultivation/Sale of livestock Main source of food:

Tukul

Emergency shelter kits, Bedding sets, Mosquito nets

Reason for lack of market access: NA

Warrap, Gogrial West, Alek West [GPS 8.717696, 28.020857]



Nyok-thiang

Location SSID: ssid SS0802 0035

Postcode: SS080205

Accessibility: Accessible by car

Community Leader: Yes

Registration: No

Who is being registered: NA



IDPs (not prev. abroad)



IDPs (prev. abroad)

Returnees (internal)



Returnees (abroad)



0.0%

No. IDPs: 550 Households: 110

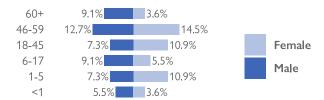
Reason for displacement: Communal Clashes

Origin of largest IDP group:

Unity, Leer

Origin of 2nd largest IDP group:

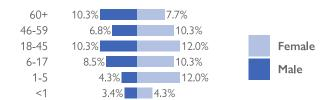
NA. NA



No. returnees: 585

Households: 165

Reason for displacement: Communal Clashes



Mobility (IDPs)

Date of arrival of first IDP group: 2016-05-24

Date of arrival of last IDP group:

2018-03-11

Have the IDPs been displaced previously?

Three main reasons preventing the majority of IDPs from returning:

Accessibility, Lack of food, House damaged/destroyed

Mobility (returnees)

Date of return of first returnee group: 2016-02-11

Date of return of last returnee group: 2019-02-20

Are there people displaced from this village / neighbourhood who have not returned yet?

Special needs

No. pregnant women:

No. breastfeeding mothers:

Total number of individuals with special needs: 34

Special needs include pregnant and breastfeeding women, separated, orphaned and unaccompanied children, persons with mental or physical disabilities, persons with chronic diseases or serious medical conditions and old people without caregivers.

Protection

Main security provider in the village / neighbourhood: Community Leaders

Health

Most common concern: Diarrhea Main provider: NGO/INGO

Education

Type of facility: Formal Primary Education

Availability of learning supplies: Yes Availability of teachers: Yes



Nyok-thiang (ssid_SS0802_0035) Warrap, Gogrial West



Distance from main water source

<20 min walking

Water fit for human drinking

Yes

People feel safe collecting water

Yes



% collapsed or in danger of shelters*

0-10%

Average occupants

1-4

Market access (NFIs)

Yes



Conditions of most latrines

Unknown

Not reportedEvidence of open defecation

Yes

Hygiene promotion campaign

No



Access to food

Yes offsite

Frequency of food assistance

Once a month

Market access (food)

Yes



Separate male / female latrines

Unknown

Not reported
Toilets / bathrooms lock from inside

Unknown

Not reported

Lighting around all toilets / bathrooms

Unknown

Not reported



Access to health facility

Yes

Distance from health facility

On-site (>3 km)

Exclusion from health services

None



Security provided at location

Yes

Conflict-related incidents

Yes

Areas avoided by women / girls

Yes



Access to primary education

Yes

Distance to nearest education facility

3-5 km

% children attending primary education

51-75%

*The share of collapsed and in danger of collapse shelters in the figure above refers to IDP/returnee shelters only.

WASH

Connections to functioning pipelines: No

Main water purification method: Unknown

Main water source for cooking / washing: Hand Pumps
Main water source for drinking: Hand Pumps

No. functioning boreholes: 4 Non-functioning: 2

Complaints about drinking water quality: Ye

Main problem with water: Long queue

Type of toilet: Open defecation No. garbage disposal points:

Main garbage disposal method: No waste disposal Is solid waste a problem? Yes

Shelter / NFIs

Main shelter type: Tukul

Shelter materials available in nature: Poles, Rope, Grass Shelter mat. available from local market: Poles, Rope, Grass

Three most needed NFIs:

Emergency shelter kits, Kitchen sets, Mosquito nets

Food

Groups struggling most with food access:

IDPs, Returnees, Host community

Main source of food: Food assistance

Reason for lack of market access: N



Paduol



Location SSID: ssid SS0802 0036

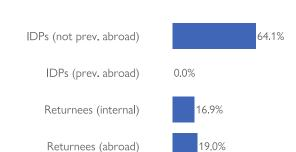
Postcode: SS080205

Accessibility: Accessible by car

Community Leader: Yes

Registration: Yes, paper-based

Who is being registered: IDPs, returnees and host community



No. IDPs: 500 Households: 100

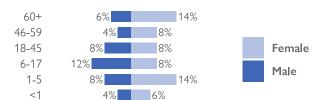
Reason for displacement: Communal Clashes

Origin of largest IDP group:

Unity, Rubkona

Origin of 2nd largest IDP group:

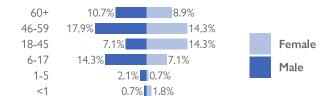
Unity, Leer



No. returnees: 280

Households: 70

Reason for displacement: Communal Clashes



Mobility (IDPs)

Date of arrival of first IDP group: 2016-04-14

Date of arrival of last IDP group:

2018-02-07

Have the IDPs been displaced previously?

Three main reasons preventing the majority of IDPs from returning:

Accessibility, Lack of food, House damaged/destroyed

Mobility (returnees)

Date of return of first returnee group: 2014-05-04

Date of return of last returnee group: 2018-04-20

Are there people displaced from this village / neighbourhood who have not returned yet?

Special needs

No. pregnant women:

No. breastfeeding mothers:

Total number of individuals with special needs: 46

Special needs include pregnant and breastfeeding women, separated, orphaned and unaccompanied children, persons with mental or physical disabilities, persons with chronic diseases or serious medical conditions and old people without caregivers.

Protection

Main security provider in the village / neighbourhood: Community Leaders

Health

Most common concern: Diarrhea Main provider: NGO/INGO

Education

Temporary Learning Spaces Type of facility:

Availability of learning supplies: No Availability of teachers: No



Paduol (ssid_SS0802_0036) Warrap, Gogrial West



Distance from main water source

<20 min walking

Water fit for human drinking

Yes

People feel safe collecting water

Yes



% collapsed or in danger of shelters*

0-10%

Average occupants

1-4

Market access (NFIs)

No



Conditions of most latrines

Unknown Not reported

Evidence of open defecation

Yes

Hygiene promotion campaign

No



Access to food

Yes offsite

Frequency of food assistance

Unknown

Not reported

Market access (food)

Yes



Separate male / female latrines

Unknown

Not reported
Toilets / bathrooms lock from inside

Unknown

Not reported

Lighting around all toilets / bathrooms

Unknown

Not reported



Access to health facility

Yes

Distance from health facility

Off-site (<3 km)

Exclusion from health services

None



Security provided at location

Yes

Conflict-related incidents

Yes

Areas avoided by women / girls

Yes



Access to primary education

Yes

Distance to nearest education facility

3-5 km

% children attending primary education

25-50%

*The share of collapsed and in danger of collapse shelters in the figure above refers to IDP/returnee shelters only.

WASH

Connections to functioning pipelines: No

Main water purification method: Boiling

Main water source for cooking / washing: Hand Pumps
Main water source for drinking: Hand Pumps

No. functioning boreholes: 4 Non-functioning: 2

Complaints about drinking water quality: Ye

Main problem with water: Long queue

Type of toilet: Open defecation No. garbage disposal points:

Main garbage disposal method: No waste disposal Is solid waste a problem? No

Shelter / NFIs

Main shelter type: Tukul

Shelter materials available in nature: Poles, Grass
Shelter mat. available from local market: Poles, Grass

Three most needed NFIs:

Emergency shelter kits, Bedding sets, Mosquito nets

Food

Groups struggling most with food access:

IDPs, Returnees, Host community

Main source of food: Host Community Donation

Reason for lack of market access: NA

Warrap, Gogrial West, Alek West [GPS 8.783869, 28.017813]



Wundong

Location SSID: ssid SS0802 0051

Postcode: SS080205

Accessibility: Accessible by car

Community Leader: Yes

Registration: No

Who is being registered: NA



IDPs (not prev. abroad)



IDPs (prev. abroad)

Returnees (internal)



Returnees (abroad)

0.0%

0.0%

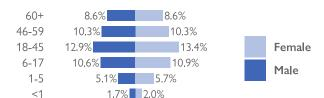
No. IDPs: 350 Households: 70

Reason for displacement: Communal Clashes

Origin of largest IDP group: Warrap, Gogrial West

Origin of 2nd largest IDP group:

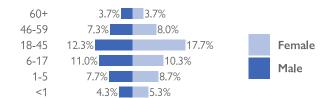
NA. NA



No. returnees: 300

Households: 60

Reason for displacement: Communal Clashes



Mobility (IDPs)

Date of arrival of first IDP group: 2016-04-03

Date of arrival of last IDP group:

2018-01-20

Have the IDPs been displaced previously?

Three main reasons preventing the majority of IDPs from returning:

Accessibility, Lack of food, House damaged/destroyed

Mobility (returnees)

Date of return of first returnee group: 2014-05-21

Date of return of last returnee group: 2018-01-17

24

Are there people displaced from this village / neighbourhood who have not returned yet? Yes

Special needs

No. pregnant women:

18

No. breastfeeding mothers:

Total number of individuals with special needs:

168

Special needs include pregnant and breastfeeding women, separated, orphaned and unaccompanied children, persons with mental or physical disabilities, persons with chronic diseases or serious medical conditions and old people without caregivers.

Protection

Main security provider in the village / neighbourhood: Community Leaders

Health

Most common concern: Malaria Main provider: NGO/INGO

Education

Temporary Learning Spaces Type of facility:

Availability of learning supplies: Unknown Availability of teachers: Yes



Wundong (ssid_SS0802_0051) Warrap, Gogrial West



Distance from main water source

>20 min walking

Water fit for human drinking

No

People feel safe collecting water

Yes



% collapsed or in danger of shelters*

Unknown Not reported

Average occupants

Unknown Not reported

Market access (NFIs)

Yes



Conditions of most latrines

Unknown Not reported

Evidence of open defecation

Yes

Hygiene promotion campaign

No



Access to food

Yes offsite

Frequency of food assistance

Unknown

Not reported

Market access (food)

Yes



Separate male / female latrines

Unknown

Not reported
Toilets / bathrooms lock from inside

Unknown

Not reported

Lighting around all toilets / bathrooms

Unknown

Not reported



Access to health facility

Yes

Distance from health facility

Off-site (>3 km)

Exclusion from health services

None



Security provided at location

Yes

Conflict-related incidents

Yes

Areas avoided by women / girls

Yes



Access to primary education

Yes

Distance to nearest education facility

6-10 km

% children attending primary education

51-75%

*The share of collapsed and in danger of collapse shelters in the figure above refers to IDP/returnee shelters only.

WASH

Connections to functioning pipelines: No
Main water purification method: Boiling
Main water source for cooking / washing: Lake/river
Main water source for drinking: Hand Pumps

No. functioning boreholes: 2 Non-functioning: 0

Complaints about drinking water quality: Yes

Main problem with water: Too far

Type of toilet: Open defecation No. garbage disposal points: (

Main garbage disposal method: No waste disposal Is solid waste a problem? No

Shelter / NFIs

Main shelter type: Tukul

Shelter materials available in nature: Poles, Grass
Shelter mat. available from local market: Poles, Grass

Three most needed NFIs:

Emergency shelter kits, Bedding sets, Hygiene kits

Food

Groups struggling most with food access: IDPs, Returnees, Host community

Main source of food: Host Community Donation

Reason for lack of market access: NA

Warrap, Gogrial West, Alek West [GPS 8.783869, 28.017813]



Wunlet



Location SSID: ssid SS0802 0052

Postcode: SS080205

Accessibility: Accessible by foot

Community Leader: Yes

Registration: Yes, paper-based

Who is being registered: IDPs and returnees

IDPs (not prev. abroad) 60%

IDPs (prev. abroad) 0%

Returnees (internal) 40%

0%

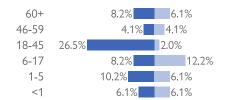
Returnees (abroad)

No. IDPs: 490 Households: 75

Reason for displacement: Conflict

Origin of largest IDP group: Northern Bahr El Ghazal, Aweil North

Origin of 2nd largest IDP group: Western Bahr El Ghazal, Raja

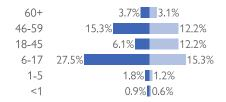


Female

No. returnees: 327

Households: 80

Reason for displacement: Conflict





Mobility (IDPs)

Date of arrival of first IDP group: 2016-05-11 Date of arrival of last IDP group: 2018-02-17

Have the IDPs been displaced previously?

Three main reasons preventing the majority of IDPs from returning:

Accessibility, Lack of food

Mobility (returnees)

Date of return of first returnee group: 2016-01-01 Date of return of last returnee group: 2019-03-07

Are there people displaced from this village / neighbourhood who have not returned yet? Yes

Special needs

No. pregnant women: 4 No. breastfeeding mothers: 8

Total number of individuals with special needs: 38

Special needs include pregnant and breastfeeding women, separated, orphaned and unaccompanied children, persons with mental or physical disabilities, persons with chronic diseases or serious medical conditions and old people without caregivers.

Protection

Main security provider in the village / neighbourhood: Local Authorities

Health

Most common concern: Diarrhea Main provider: NGO/INGO

Education

Type of facility: Temporary Learning Spaces

Availability of learning supplies: No Availability of teachers: Yes



Wunlet (ssid SS0802 0052) Warrap, Gogrial West



Distance from main water source

>20 min walking

Water fit for human drinking

No

People feel safe collecting water

Yes



% collapsed or in danger of shelters*

Unknown Not reported

Average occupants

Unknown Not reported

Market access (NFIs)

No



Conditions of most latrines

Unknown Not reported

Evidence of open defecation

No

Hygiene promotion campaign

Yes



Access to food

Yes offsite

Frequency of food assistance

Every 2 weeks

Market access (food)

Yes



Separate male / female latrines

Unknown Not reported

Toilets / bathrooms lock from inside

Unknown Not reported

Lighting around all toilets / bathrooms

Unknown Not reported



Access to health facility

Yes

Distance from health facility

On-site (<3 km)

Exclusion from health services

None

Shelter / NFIs

Food

Main shelter type:

Three most needed NFIs:



Security provided at location

Yes

Conflict-related incidents

Unknown

Not reported

Areas avoided by women / girls

No



Access to primary education

Yes

Distance to nearest education facility

3-5 km

% children attending primary education

25-50%

Poles, Rope, Grass

Temporary shelter (Rakooba)

Shelter mat. available from local market: Poles, Rope, Grass

Emergency shelter kits, Kitchen sets, Hygiene kits

*The share of collapsed and in danger of collapse shelters in the figure above refers to IDP/returnee shelters only.

WASH

Connections to functioning pipelines: No

Main water purification method: **Tablets**

Main water source for cooking / washing: Hand Pumps Main water source for drinking: Hand Pumps

No. functioning boreholes: Non-functioning: 0

Complaints about drinking water quality: Yes

Main problem with water: Too far

Type of toilet: Open defecation No. garbage disposal points:

Main garbage disposal method: Burning

Is solid waste a problem? No

Groups struggling most with food access:

Shelter materials available in nature:

IDPs, Returnees, Host community

Main source of food: Food assistance Reason for lack of market access:

114

Warrap, Gogrial West, Gogrial [GPS 8.59354, 28.089684]



Achot



2017-01-02

Location SSID: ssid_SS0802_0002

Postcode: SS080206

Female

Male

Accessibility: Accessible by foot

Community Leader: Yes

Registration: Yes, paper-based

Who is being registered: IDPs only

IDPs (not prev. abroad)

IDPs (prev. abroad)

Returnees (internal)

0%

0%

Returnees (abroad)

No. IDPs: 186 Households: 37

Reason for displacement: Conflict

Origin of largest IDP group: Warrap, Gogrial West

Origin of 2nd largest IDP group:

NA. NA



No. returnees: 0

Households: 0

Reason for displacement: NA

Mobility (IDPs)

Date of arrival of first IDP group: 2016-01-02 Date of arrival of last IDP group:

Have the IDPs been displaced previously?

Yes

Three main reasons preventing the majority of IDPs from returning: Lack of food, Lack of safety, Basic infrastructures damaged/flooded

Mobility (returnees)

Date of return of first returnee group: NA Date of return of last returnee group: NA

Are there people displaced from this village / neighbourhood who have not returned yet?

Special needs

No. pregnant women: 20 No. breastfeeding mothers: 21

Total number of individuals with special needs: 47

Special needs include pregnant and breastfeeding women, separated, orphaned and unaccompanied children, persons with mental or physical disabilities, persons with chronic diseases or serious medical conditions and old people without caregivers.

Protection

Main security provider in the village / neighbourhood: Local Authorities

Health

Most common concern: Respiratory infections Main provider: Government

Education

Type of facility: Temporary Learning Spaces

Availability of learning supplies: No Availability of teachers: Yes



Achot (ssid SS0802 0002) Warrap, Gogrial West



Distance from main water source

>20 min walking

Water fit for human drinking

Yes

People feel safe collecting water

No



% collapsed or in danger of shelters*

Unknown Not reported

Average occupants

Unknown Not reported

Market access (NFIs)

Yes



Conditions of most latrines

Unknown Not reported

Evidence of open defecation

Yes

Hygiene promotion campaign

No



Access to food

Yes offsite

Frequency of food assistance

Unknown

Not reported

Market access (food)

Yes



Separate male / female latrines

Unknown

Not reported Toilets / bathrooms lock from inside

Unknown

Not reported

Lighting around all toilets / bathrooms

Unknown

Not reported



Access to health facility

Yes

Distance from health facility

On-site (>3 km)

Exclusion from health services

None

Shelter / NFIs

Main shelter type:

Three most needed NFIs:



Security provided at location

Yes

Conflict-related incidents

No

Areas avoided by women / girls

Yes



Access to primary education

Yes

Distance to nearest education facility

1-2 km

% children attending primary education

25-50%

Poles, Rope, Grass

Poles, Rope

*The share of collapsed and in danger of collapse shelters in the figure above refers to IDP/returnee shelters only.

WASH

Connections to functioning pipelines: No

Main water purification method: Filtering

Main water source for cooking / washing: Lake/river

Main water source for drinking: Lake/river

No. functioning boreholes:

Complaints about drinking water quality: Yes

Main problem with water: Too far

Type of toilet: Open defecation No. garbage disposal points:

Main garbage disposal method: No waste disposal

Non-functioning: 0

Is solid waste a problem? No

Food

Groups struggling most with food access:

Shelter materials available in nature:

Shelter mat. available from local market:

IDPs, Host community

Bought with cash from market Main source of food:

Emergency shelter kits, Kitchen sets, Mosquito nets

Tukul

Reason for lack of market access: NA

Warrap, Gogrial West, Gogrial [GPS 8.457382, 28.065865]



Atap

IOM DISPLACEMENT TRACKING MATRIX SOUTH SUDAN

2017-01-01

Location SSID: ssid_SS0802_0005

Postcode: SS080206

Accessibility: Accessible by foot

Community Leader: Yes

Registration: Yes, paper-based

Who is being registered: IDPs only

IDPs (not prev. abroad)

IDPs (prev. abroad)

Returnees (internal)

0%

0%

Returnees (abroad)

No. IDPs: 132 Households: 26

Reason for displacement: Communal Clashes

Origin of largest IDP group: Warrap, Gogrial West

Origin of 2nd largest IDP group:

NA, NA



No. returnees: 0

Households: 0

Reason for displacement: NA

Mobility (IDPs)

Date of arrival of first IDP group: 2016-01-01 Date of arrival of last IDP group:

Have the IDPs been displaced previously?

Three main reasons preventing the majority of IDPs from returning:

Lack of food, House damaged/destroyed, Lack of safety

Mobility (returnees)

Date of return of first returnee group: NA Date of return of last returnee group: NA

Are there people displaced from this village / neighbourhood who have not returned yet?

Special needs

No. pregnant women: 30 No. breastfeeding mothers: 28

Total number of individuals with special needs: 58

Special needs include pregnant and breastfeeding women, separated, orphaned and unaccompanied children, persons with mental or physical disabilities, persons with chronic diseases or serious medical conditions and old people without caregivers.

Protection

Main security provider in the village / neighbourhood: Local Authorities

Health

Most common concern: Malaria Main provider: NA

Education

Type of facility: Formal Primary Education

Availability of learning supplies: Yes Availability of teachers: Yes



Atap (ssid_SS0802_0005) Warrap, Gogrial West



Distance from main water source

>20 min walking

Water fit for human drinking

No

People feel safe collecting water

No



% collapsed or in danger of shelters*

Unknown Not reported

Average occupants

Unknown
Not reported

Market access (NFIs)

No



Conditions of most latrines

Unknown Not reported

Evidence of open defecation

Yes

Hygiene promotion campaign

No



Access to food

Yes offsite

Frequency of food assistance

Once a month

Market access (food)

No



Separate male / female latrines

Unknown
Not reported

Toilets / bathrooms lock from inside

Unknown
Not reported

Lighting around all toilets / bathrooms

Unknown Not reported



Access to health facility

No

Distance from health facility

Unknown

Not reported

Exclusion from health services

Unknown Not reported

4

Security provided at location

Yes

Conflict-related incidents

Unknown

Not reported

Areas avoided by women / girls

Yes



Access to primary education

Yes

Distance to nearest education facility

>10 km

% children attending primary education

25-50%

IDPs

*The share of collapsed and in danger of collapse shelters in the figure above refers to IDP/returnee shelters only.

WASH

Connections to functioning pipelines: No

Main water purification method: Filtering

Main water source for cooking / washing: Hand Pumps
Main water source for drinking: Hand Pumps

No. functioning boreholes: 1 Non-functioning: 0

Complaints about drinking water quality: Yes

Main problem with water: Long queue

Type of toilet: Open defecation No. garbage disposal points:

Main garbage disposal method: No waste disposal Is solid waste a problem? No

Shelter / NFIs

Main shelter type: Tukul

Shelter materials available in nature: Poles, Bamboo, Rope, Grass Shelter mat. available from local market: Poles, Bamboo, Rope, Grass

Three most needed NFIs:

Emergency shelter kits, Kitchen sets, Mosquito nets

Food

Groups struggling most with food access:

Main source of food: Food assistance
Reason for lack of market access: Distance

Warrap, Gogrial West, Gogrial [GPS 8.580378, 27.988564]



Ayuang

54.4%

2017-12-01

Location SSID: ssid SS0802 0016

Postcode: SS080206

Accessibility: Accessible by foot

Community Leader: Yes

Registration: Yes, paper-based

Who is being registered: IDPs and returnees

IDPs (not prev. abroad)

IDPs (prev. abroad) 0.0%

Returnees (internal)

45.6%

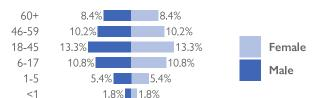
Returnees (abroad) 0.0%

No. IDPs: 166 Households: 32

Reason for displacement: Communal Clashes

Origin of largest IDP group: Warrap, Gogrial West Origin of 2nd largest IDP group:

NA. NA



No. returnees: 139

Households: 27

Reason for displacement: Communal Clashes



Mobility (IDPs)

Date of arrival of first IDP group: Date of arrival of last IDP group: 2016-12-01

Have the IDPs been displaced previously?

Three main reasons preventing the majority of IDPs from returning:

Lack of food, House damaged/destroyed, Lack of safety

Mobility (returnees)

Date of return of first returnee group: 2018-01-01 Date of return of last returnee group: 2019-01-01

Are there people displaced from this village / neighbourhood who have not returned yet? Yes

Special needs

No. pregnant women: 18 No. breastfeeding mothers: 22

Total number of individuals with special needs: 58

Special needs include pregnant and breastfeeding women, separated, orphaned and unaccompanied children, persons with mental or physical disabilities, persons with chronic diseases or serious medical conditions and old people without caregivers.

Protection

Main security provider in the village / neighbourhood: Local Authorities

Health

Most common concern: Malaria Main provider: NA

Education

Type of facility: Formal Primary Education

Availability of learning supplies: Yes Availability of teachers: Yes



Ayuang (ssid_SS0802_0016) Warrap, Gogrial West



Distance from main water source

>20 min walking

Water fit for human drinking

No

People feel safe collecting water

Yes



% collapsed or in danger of shelters*

25-50%

Average occupants

5-6

Market access (NFIs)

Yes



Conditions of most latrines

Unknown

Not reportedEvidence of open defecation

Yes

Hygiene promotion campaign

No



Access to food

Yes offsite

Frequency of food assistance

Once a month

Market access (food)

Yes



Separate male / female latrines

Unknown

Not reported
Toilets / bathrooms lock from inside

Unknown

Not reported

Lighting around all toilets / bathrooms

Unknown

Not reported



Access to health facility

No

Distance from health facility

Unknown

Not reported

Exclusion from health services

Unknown

Not reported



Security provided at location

Yes

Conflict-related incidents

Unknown

Not reported

Areas avoided by women / girls

No



Access to primary education

Yes

Distance to nearest education facility

>10 km

% children attending primary education

<25%

*The share of collapsed and in danger of collapse shelters in the figure above refers to IDP/returnee shelters only.

WASH

Connections to functioning pipelines: No

Main water purification method: Boiling

Main water source for cooking / washing: Protected well
Main water source for drinking: Surface water

No. functioning boreholes: 0 Non-functioning: 0

Complaints about drinking water quality: Ye

Main problem with water: Long queue

Type of toilet: Open defecation No. garbage disposal points:

Main garbage disposal method: Burning Is solid waste a problem? Yes

Shelter / NFIs

Main shelter type: Tukul

Shelter materials available in nature: Poles, Bamboo, Rope, Grass Shelter mat. available from local market: Poles, Bamboo, Rope, Grass

Three most needed NFIs:

Emergency shelter kits, Kitchen sets, Hygiene kits

Food

Groups struggling most with food access:

IDPs, Returnees

Main source of food: Food assistance

Reason for lack of market access:

Warrap, Gogrial West, Gogrial [GPS 8.530695, 28.060853]



Garialwut



Location SSID: ssid_SS0802_0006

Postcode: SS080206

Accessibility: Accessible by car

Community Leader: Yes

Registration: Yes, paper-based

Who is being registered: IDPs only

IDPs (not prev. abroad)

IDPs (prev. abroad)

Returnees (internal)

0%

0%

Returnees (abroad)

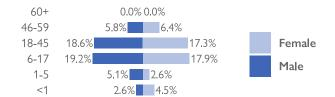
No. IDPs: 156 Households: 31

Reason for displacement: Communal Clashes

Origin of largest IDP group: Warrap, Gogrial West

Origin of 2nd largest IDP group:

NA, NA



No. returnees: 0

Households: 0

Reason for displacement: NA

Mobility (IDPs)

Date of arrival of first IDP group: 2016-01-01 Date of arrival of last IDP group: 2017-01-01

Have the IDPs been displaced previously?

Yes

Three main reasons preventing the majority of IDPs from returning: Lack of food, Lack of safety, Basic infrastructures damaged/flooded

Mobility (returnees)

Date of return of first returnee group: NA Date of return of last returnee group: NA

Are there people displaced from this village / neighbourhood who have not returned yet?

Special needs

No. pregnant women: 3 No. breastfeeding mothers: 7

Total number of individuals with special needs: 10

Special needs include pregnant and breastfeeding women, separated, orphaned and unaccompanied children, persons with mental or physical disabilities, persons with chronic diseases or serious medical conditions and old people without caregivers.

Protection

Main security provider in the village / neighbourhood: Local Authorities

Health

Most common concern: Malaria Main provider: Local Clinic

Education

Type of facility: Formal Primary Education

Availability of learning supplies: Yes Availability of teachers: Yes



Garialwut (ssid_SS0802_0006) Warrap, Gogrial West



Distance from main water source

>20 min walking

Water fit for human drinking

Yes

People feel safe collecting water

Yes



% collapsed or in danger of shelters*

Unknown Not reported

Average occupants

Unknown Not reported

Market access (NFIs)

No



Conditions of most latrines

Unknown Not reported

Evidence of open defecation

Yes

Hygiene promotion campaign

Yes



Access to food

Yes offsite

Frequency of food assistance

Once a month

Market access (food)

Yes



Separate male / female latrines

Unknown

Not reported
Toilets / bathrooms lock from inside

Unknown

Not reported

Lighting around all toilets / bathrooms

Unknown

Not reported



Access to health facility

Yes

Distance from health facility

Off-site (<3 km)

Exclusion from health services

None



Security provided at location

Yes

Conflict-related incidents

Unknown

Not reported

Areas avoided by women / girls

No



Access to primary education

Yes

Distance to nearest education facility

3-5 km

% children attending primary education

25-50%

IDPs

*The share of collapsed and in danger of collapse shelters in the figure above refers to IDP/returnee shelters only.

WASH

Connections to functioning pipelines: No

Main water purification method: Filtering

Main water source for cooking / washing: Hand Pumps
Main water source for drinking: Hand Pumps

No. functioning boreholes: 2 Non-functioning: 0

Complaints about drinking water quality: No Main problem with water: NA

Type of toilet: Open defecation No. garbage disposal points: 0

Main garbage disposal method: No waste disposal Is solid waste a problem? No

Shelter / NFIs

Main shelter type: Temporary shelter (Rakooba)

Shelter materials available in nature: Poles, Bamboo, Rope, Grass Shelter mat. available from local market: Poles, Bamboo, Rope, Grass

Three most needed NFIs:

Emergency shelter kits, Kitchen sets, Mosquito nets

Food

Groups struggling most with food access:

Main source of food: Food assistance
Reason for lack of market access: NA



Gogerial

Location SSID: ssid SS0802 0007

Postcode: SS080206

Accessibility: Accessible by other means of transport

Community Leader: Yes

Registration: Yes, paper-based

Who is being registered: IDPs, returnees and host community

IDPs (prev. abroad)

IDPs (not prev. abroad)

Returnees (internal)

73.6%

26.4%

Returnees (abroad)

0.0%

0.0%

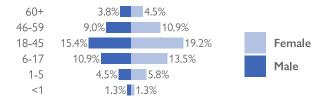
No. IDPs: 156 Households: 31

Reason for displacement: Communal Clashes

Origin of largest IDP group: Warrap, Gogrial West

Origin of 2nd largest IDP group:

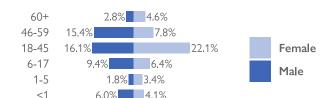
NA. NA



No. returnees: 435

Households: 87

Reason for displacement: Communal Clashes



Mobility (IDPs)

Date of arrival of first IDP group: Date of arrival of last IDP group: 2015-01-01 2016-01-01

Have the IDPs been displaced previously?

Three main reasons preventing the majority of IDPs from returning: Lack of food, Lack of safety, Basic infrastructures damaged/flooded

Mobility (returnees)

Date of return of first returnee group: 2019-04-28 Date of return of last returnee group: 2019-05-02

Are there people displaced from this village / neighbourhood who have not returned yet? Yes

Special needs

No. pregnant women: 30 No. breastfeeding mothers: 30

Total number of individuals with special needs: 157

Special needs include pregnant and breastfeeding women, separated, orphaned and unaccompanied children, persons with mental or physical disabilities, persons with chronic diseases or serious medical conditions and old people without caregivers.

Protection

Main security provider in the village / neighbourhood: Police militia

Health

Most common concern: Malaria Main provider: Government

Education

Type of facility: Formal Primary Education

Availability of learning supplies: Yes Availability of teachers: Yes



Gogerial (ssid_SS0802_0007) Warrap, Gogrial West



Distance from main water source

>20 min walking

Water fit for human drinking

Yes

People feel safe collecting water

No



% collapsed or in danger of shelters*

Unknown Not reported

Average occupants

Unknown Not reported

Market access (NFIs)

Yes



Conditions of most latrines

Good / Hygienic

Evidence of open defecation

Yes

Hygiene promotion campaign

Yes



Access to food

Yes offsite

Frequency of food assistance

Once a month

Market access (food)

Yes



Separate male / female latrines

No

Toilets / bathrooms lock from inside

Yes

Lighting around all toilets / bathrooms

No



Access to health facility

Yes

Distance from health facility

Off-site (<3 km)

Exclusion from health services

None



Security provided at location

Yes

Conflict-related incidents

No

Areas avoided by women / girls

No



Access to primary education

Yes

Distance to nearest education facility

3-5 km

% children attending primary education

IDPs. Returnees

>75%

*The share of collapsed and in danger of collapse shelters in the figure above refers to IDP/returnee shelters only.

WASH

Connections to functioning pipelines: No

Main water purification method: Filtering

Main water source for cooking / washing: Hand Pumps Main water source for drinking: Hand Pumps

No. functioning boreholes: Non-functioning: 4

Complaints about drinking water quality: Yes

Main problem with water: Long queue

Type of toilet: Latrines No. garbage disposal points:

Main garbage disposal method: Burning Is solid waste a problem? Yes Shelter / NFIs

Main shelter type: Temporary shelter (Rakooba)

Shelter materials available in nature: Poles, Bamboo, Rope, Grass

Shelter mat. available from local market: Poles, Bamboo, Rope, Grass

Three most needed NFIs:

Emergency shelter kits, Kitchen sets, Mosquito nets

Food

Reason for lack of market access:

124

Groups struggling most with food access:

Main source of food: Food assistance

Warrap, Gogrial West, Gogrial [GPS 8.416437, 28.017695]



Kurnyuk



100%

Location SSID: ssid SS0802 0008

Postcode: SS080206

IDPs (not prev. abroad)

Accessibility: Accessible by other means of transport

IDPs (prev. abroad)

Community Leader: Yes

Returnees (internal)

0%

Registration: Yes, paper-based

Who is being registered: IDPs only

Returnees (abroad)

0%

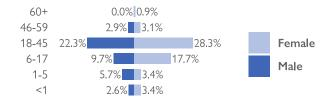
No. IDPs: 350 Households: 70

Reason for displacement: Communal Clashes

Origin of largest IDP group: Warrap, Gogrial West

Origin of 2nd largest IDP group:

NA. NA



No. returnees: 0

Households: 0

Reason for displacement: NA

Mobility (IDPs)

Date of arrival of first IDP group: 2016-01-01

Date of arrival of last IDP group:

2017-01-01

Have the IDPs been displaced previously?

Three main reasons preventing the majority of IDPs from returning:

Lack of food, House damaged/destroyed, Basic infrastructures damaged/flooded

Mobility (returnees)

Date of return of first returnee group: NA

Date of return of last returnee group: NA

Are there people displaced from this village / neighbourhood who have not returned yet?

Special needs

No. pregnant women:

No. breastfeeding mothers:

10

Total number of individuals with special needs: 21

Special needs include pregnant and breastfeeding women, separated, orphaned and unaccompanied children, persons with mental or physical disabilities, persons with chronic diseases or serious medical conditions and old people without caregivers.

Protection

Main security provider in the village / neighbourhood:

Local Authorities

Health

Most common concern:

Diarrhea

Main provider: NA

Education

Type of facility: NA

Availability of learning supplies: NA Availability of teachers:

NA



Kurnyuk (ssid SS0802 0008) Warrap, Gogrial West



Distance from main water source

>20 min walking

Water fit for human drinking

Yes

People feel safe collecting water

Yes



% collapsed or in danger of shelters*

Unknown Not reported

Average occupants

Unknown Not reported

Market access (NFIs)

No



Conditions of most latrines

Unknown Not reported

Evidence of open defecation

Yes

Hygiene promotion campaign

No



Access to food

Yes offsite

Frequency of food assistance

Unknown

Not reported

Market access (food)

No



Separate male / female latrines

Unknown

Not reported

Toilets / bathrooms lock from inside

Unknown

Not reported

Lighting around all toilets / bathrooms

Unknown

Not reported



Access to health facility

No

Distance from health facility

Unknown

Not reported

Exclusion from health services

Unknown

Not reported



Security provided at location

Yes

Conflict-related incidents

Unknown

Not reported

Areas avoided by women / girls

No



Access to primary education

No

Distance to nearest education facility

Unknown

Not reported

% children attending primary education

Unknown

Not reported

IDPs

*The share of collapsed and in danger of collapse shelters in the figure above refers to IDP/returnee shelters only.

WASH

Connections to functioning pipelines: No

Main water purification method: Filtering

Main water source for cooking / washing: Surface water

Main water source for drinking: Lake/river

No. functioning boreholes: Non-functioning: 0

Complaints about drinking water quality: Main problem with water: Too far

Type of toilet: Open defecation No. garbage disposal points:

Main garbage disposal method: No waste disposal Is solid waste a problem? No

Shelter / NFIs

Main shelter type: Tukul

Shelter materials available in nature: Poles, Bamboo, Rope, Grass

Shelter mat. available from local market:

Poles, Bamboo, Rope, Grass

Three most needed NFIs:

Emergency shelter kits, Kitchen sets, Hygiene kits

Food

Groups struggling most with food access: Cultivation/Sale of livestock Main source of food:

Reason for lack of market access: Distance

126

Warrap, Gogrial West, Gogrial [GPS 8.563807, 27.995308]



Lang Agothdit

Location SSID: ssid SS0802 0020

Postcode: SS080206

Accessibility: Accessible by car

Community Leader: Yes

Registration: Yes, paper-based

Who is being registered: IDPs only

IDPs (not prev. abroad)

90.1%

IDPs (prev. abroad)

Returnees (internal)

0.0%

Returnees (abroad)

0.0%

No. IDPs: 152 Households: 28

Reason for displacement: Communal Clashes

Origin of largest IDP group: Warrap, Gogrial West

Origin of 2nd largest IDP group:

NA. NA



No. returnees: 0

Households: 0

Reason for displacement: NA

Mobility (IDPs)

Date of arrival of first IDP group: 2016-01-01

Date of arrival of last IDP group:

2017-01-01

Have the IDPs been displaced previously?

Three main reasons preventing the majority of IDPs from returning:

Lack of food, House damaged/destroyed, Basic infrastructures damaged/flooded

Mobility (returnees)

Date of return of first returnee group: NA

Date of return of last returnee group: NA

Are there people displaced from this village / neighbourhood who have not returned yet?

Special needs

No. pregnant women:

15

No. breastfeeding mothers:

30

Total number of individuals with special needs: 49

Special needs include pregnant and breastfeeding women, separated, orphaned and unaccompanied children, persons with mental or physical disabilities, persons with chronic diseases or serious medical conditions and old people without caregivers.

Protection

Main security provider in the village / neighbourhood: Community Leaders

Health

Most common concern: Malaria Main provider: NA

Education

Temporary Learning Spaces Type of facility:

Availability of learning supplies: Yes Availability of teachers: Yes



Lang Agothdit (ssid_SS0802_0020) Warrap, Gogrial West



Distance from main water source

>20 min walking

Water fit for human drinking

Yes

People feel safe collecting water

No



% collapsed or in danger of shelters*

>75%

Average occupants

5-6

Market access (NFIs)

No



Conditions of most latrines

Unknown

Not reported Evidence of open defecation

Yes

Hygiene promotion campaign

No



Access to food

Yes offsite

Frequency of food assistance

Once a month

Market access (food)

Yes



Separate male / female latrines

Unknown

Not reported

Toilets / bathrooms lock from inside

Unknown

Not reported

Lighting around all toilets / bathrooms

Unknown

Not reported



Access to health facility

No

Distance from health facility

Unknown

Not reported

Exclusion from health services

Unknown

Not reported



Security provided at location

Yes

Conflict-related incidents

No

Areas avoided by women / girls

No



Access to primary education

Yes

Distance to nearest education facility

6-10 km

% children attending primary education

<25%

IDPs

*The share of collapsed and in danger of collapse shelters in the figure above refers to IDP/returnee shelters only.

WASH

Connections to functioning pipelines: No Main water purification method: Filtering Main water source for cooking / washing: Hand Pumps

Main water source for drinking: Surface water No. functioning boreholes:

Complaints about drinking water quality: Yes

Main problem with water: Insufficient amount

Type of toilet: Open defecation No. garbage disposal points:

Main garbage disposal method: Burning

Non-functioning: 1

Is solid waste a problem? Unknown

Shelter / NFIs

Main shelter type: Temporary shelter (Rakooba)

Shelter materials available in nature: Poles, Bamboo, Rope, Grass Shelter mat. available from local market: Poles, Bamboo, Rope, Grass

Three most needed NFIs:

Emergency shelter kits, Kitchen sets, Mosquito nets

Food

Groups struggling most with food access:

Main source of food: Food assistance Reason for lack of market access:

Warrap, Gogrial West, Gogrial [GPS 8.515021, 28.121112]



Mading



100%

Location SSID: ssid SS0802 0009

Postcode: SS080206

IDPs (not prev. abroad)

Accessibility: Accessible by other means of transport

IDPs (prev. abroad)

Community Leader: Yes

Returnees (internal)

0%

0%

Registration: Yes, paper-based

Returnees (abroad)

Who is being registered: IDPs only

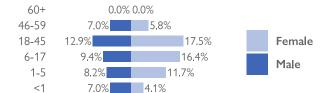
No. IDPs: 171 Households: 34

Reason for displacement: Communal Clashes

Origin of largest IDP group: Warrap, Gogrial West

Origin of 2nd largest IDP group:

NA. NA



No. returnees: 0

Households: 0

Reason for displacement: NA

Mobility (IDPs)

Date of arrival of first IDP group: 2016-04-08 Date of arrival of last IDP group:

2017-01-10

Have the IDPs been displaced previously?

Three main reasons preventing the majority of IDPs from returning:

Lack of food, Lack of safety, Basic infrastructures damaged/flooded

Mobility (returnees)

Date of return of first returnee group: NA

Date of return of last returnee group: NA

Are there people displaced from this village / neighbourhood who have not returned yet?

Special needs

No. pregnant women:

11

No. breastfeeding mothers:

21

Total number of individuals with special needs:

35

Special needs include pregnant and breastfeeding women, separated, orphaned and unaccompanied children, persons with mental or physical disabilities, persons with chronic diseases or serious medical conditions and old people without caregivers.

Protection

Main security provider in the village / neighbourhood:

Community Leaders

Health

Most common concern:

Malaria

Main provider: NA

Education

Type of facility:

Temporary Learning Spaces

Availability of learning supplies:

Yes

Availability of teachers:

Yes



Mading (ssid_SS0802_0009) Warrap, Gogrial West



Distance from main water source

>20 min walking

Water fit for human drinking

Yes

People feel safe collecting water

No



% collapsed or in danger of shelters*

25-50%

Average occupants

1-4

Market access (NFIs)

No



Conditions of most latrines

Unknown

Not reportedEvidence of open defecation

Yes

Hygiene promotion campaign

No



Access to food

Yes onsite

Frequency of food assistance

Once a month

Market access (food)

No



Separate male / female latrines

Unknown

Not reported

Toilets / bathrooms lock from inside

Unknown

Not reported

Lighting around all toilets / bathrooms

Unknown

Not reported



Access to health facility

No

Distance from health facility

Unknown

Not reported

Exclusion from health services

Unknown

Not reported



Security provided at location

Yes

Conflict-related incidents

Unknown

Not reported

Areas avoided by women / girls

No



Access to primary education

Yes

Distance to nearest education facility

3-5 km

% children attending primary education

<25%

*The share of collapsed and in danger of collapse shelters in the figure above refers to IDP/returnee shelters only.

WASH

Connections to functioning pipelines: No

Main water purification method: Filtering

Main water source for cooking / washing: Hand Pumps

Main water source for drinking: Surface water

No. functioning boreholes: 1 Non-functioning: 0

Complaints about drinking water quality: Yes

Main problem with water: Odor/smell

Type of toilet: Open defecation No. garbage disposal points:

Main garbage disposal method: No waste disposal Is solid waste a problem? No

Shelter / NFIs

Main shelter type: Temporary shelter (Rakooba)

Shelter materials available in nature: Poles, Bamboo, Rope, Grass Shelter mat. available from local market: Poles, Bamboo, Rope, Grass

Three most needed NFIs:

Emergency shelter kits, Kitchen sets, Mosquito nets

Food

Groups struggling most with food access:

IDPs, Host community

Main source of food: Food assistance

Reason for lack of market access: Distance

Warrap, Gogrial West, Gogrial [GPS 8.54873, 28.026888]



Thurmogok

2016-04-15

Location SSID: ssid SS0802 0039

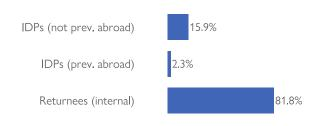
Postcode: SS080206

Accessibility: Accessible by foot

Community Leader: Yes

Registration: Yes, paper-based

Who is being registered: IDPs and returnees



Returnees (abroad)

0.0%

No. IDPs: 126 Households: 25

Reason for displacement: Communal Clashes

Origin of largest IDP group: Warrap, Gogrial West

Origin of 2nd largest IDP group:

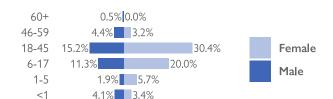
NA. NA



No. returnees: 566

Households: 113

Reason for displacement: Communal Clashes



Mobility (IDPs)

Date of arrival of first IDP group: Date of arrival of last IDP group: 2016-03-02

Have the IDPs been displaced previously?

Three main reasons preventing the majority of IDPs from returning:

Lack of food, House damaged/destroyed, Lack of safety

Mobility (returnees)

Date of return of first returnee group: 2017-01-01 Date of return of last returnee group: 2019-01-01

Are there people displaced from this village / neighbourhood who have not returned yet?

Special needs

No. pregnant women: No. breastfeeding mothers: 16

Total number of individuals with special needs: 20

Special needs include pregnant and breastfeeding women, separated, orphaned and unaccompanied children, persons with mental or physical disabilities, persons with chronic diseases or serious medical conditions and old people without caregivers.

Protection

Main security provider in the village / neighbourhood: Local Authorities

Health

Most common concern: Malaria Main provider: NA

Education

Type of facility: NA

Availability of learning supplies: NA Availability of teachers: NA



Thurmogok (ssid_SS0802_0039) Warrap, Gogrial West



Distance from main water source

>20 min walking

Water fit for human drinking

Yes

People feel safe collecting water

Yes



% collapsed or in danger of shelters*

25-50%

Average occupants

5-6

Market access (NFIs)

No



Conditions of most latrines

Unknown

Not reported

Evidence of open defecation

Yes

Hygiene promotion campaign

Yes



Access to food

Yes offsite

Frequency of food assistance

Unknown

Not reported

Market access (food)

Yes



Separate male / female latrines

Unknown

Not reported

Toilets / bathrooms lock from inside

Unknown

Not reported

Lighting around all toilets / bathrooms

Unknown

Not reported



Access to health facility

No

Distance from health facility

Unknown

Not reported

Exclusion from health services

Unknown

Not reported

Shelter / NFIs

Main shelter type:

Three most needed NFIs:



Security provided at location

Yes

Conflict-related incidents

Unknown

Not reported

Areas avoided by women / girls

No



Access to primary education

No

Distance to nearest education facility

Unknown

Not reported

% children attending primary education

Poles, Bamboo, Rope, Grass

Poles, Bamboo, Rope, Grass

Unknown

Not reported

*The share of collapsed and in danger of collapse shelters in the figure above refers to IDP/returnee shelters only.

WASH

Connections to functioning pipelines: No

Main water purification method: Filtering

Main water source for cooking / washing: Hand Pumps Main water source for drinking: Hand Pumps

No. functioning boreholes:

Complaints about drinking water quality:

Main problem with water: Long queue

Type of toilet: Open defecation No. garbage disposal points:

Main garbage disposal method: Burning Non-functioning: 0

Is solid waste a problem? No

Food

Groups struggling most with food access:

Shelter materials available in nature:

Shelter mat. available from local market:

IDPs, Returnees, Host community

Cultivation/Sale of livestock Main source of food:

Tukul

Emergency shelter kits, Kitchen sets, Mosquito nets

Reason for lack of market access: NA

Warrap, Gogrial West, Kuac North-Kuajok [GPS 8.26626, 27.957033]



Agei

Location SSID: ssid SS0802 0003

Postcode: SS080207

Accessibility: Accessible by car

Community Leader: Yes

Registration: No

Who is being registered: NA



IDPs (not prev. abroad)



IDPs (prev. abroad)

Returnees (internal)

Returnees (abroad)

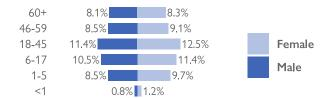
0.0%

No. IDPs: 990 Households: 198

Reason for displacement: Communal Clashes

Origin of largest IDP group: Warrap, Gogrial West

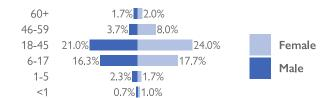
Origin of 2nd largest IDP group: Western Bahr El Ghazal, Jur River



No. returnees: 300

Households: 113

Reason for displacement: Communal Clashes



Mobility (IDPs)

Date of arrival of first IDP group: 2017-04-30

Date of arrival of last IDP group:

2019-05-28

Have the IDPs been displaced previously?

Three main reasons preventing the majority of IDPs from returning:

Lack of food, House damaged/destroyed, No livelihood

Mobility (returnees)

Date of return of first returnee group: 2017-07-13

Date of return of last returnee group: 2019-02-23

Are there people displaced from this village / neighbourhood who have not returned yet?

Special needs

No. pregnant women:

23

No. breastfeeding mothers:

29

Total number of individuals with special needs: 73

Special needs include pregnant and breastfeeding women, separated, orphaned and unaccompanied children, persons with mental or physical disabilities, persons with chronic diseases or serious medical conditions and old people without caregivers.

Protection

Main security provider in the village / neighbourhood: Local Authorities

Health

Main provider: NGO/INGO Most common concern: Malaria

Education

Type of facility: Formal Primary Education

Availability of learning supplies: Yes Availability of teachers: Yes



Agei (ssid_SS0802_0003) Warrap, Gogrial West



Distance from main water source

>20 min walking

Water fit for human drinking

No

People feel safe collecting water

Yes



% collapsed or in danger of shelters*

10-25%

Average occupants

5-6

Market access (NFIs)

Yes



Conditions of most latrines

Unknown Not reported

Evidence of open defecation

Yes

Hygiene promotion campaign

Yes



Access to food

Yes onsite

Frequency of food assistance

Unknown

Not reported

Market access (food)

Yes



Separate male / female latrines

Unknown

Not reported

Toilets / bathrooms lock from inside

Unknown

Not reported

Lighting around all toilets / bathrooms

Unknown

Not reported



Access to health facility

Yes

Distance from health facility

Off-site (>3 km)

Exclusion from health services

None



Security provided at location

Yes

Conflict-related incidents

Yes

Areas avoided by women / girls

No



Access to primary education

Yes

Distance to nearest education facility

3-5 km

% children attending primary education

51-75%

*The share of collapsed and in danger of collapse shelters in the figure above refers to IDP/returnee shelters only.

WASH

Connections to functioning pipelines: No

Main water purification method: None

Main water source for cooking / washing: Unprotected well
Main water source for drinking: Unprotected well

No. functioning boreholes: 5 Non-functioning: 3

Complaints about drinking water quality: Ye

Main problem with water: Long queue

Type of toilet: Open defecation No. garbage disposal points:

Main garbage disposal method: No waste disposal Is solid waste a problem? No

Shelter / NFIs

Main shelter type: Tukul

Shelter materials available in nature: Poles, Rope, Grass Shelter mat. available from local market: Poles, Rope, Grass

Three most needed NFIs:

Emergency shelter kits, Hygiene kits, Mosquito nets

Food

Groups struggling most with food access:

IDPs, Returnees, Host community

Main source of food: Bought with cash from market

Reason for lack of market access: NA

Warrap, Gogrial West, Kuac North-Kuajok [GPS 8.272486611, 28.11196445]



Ajiep



100%

Location SSID: ssid_SS0802_0047

Postcode: SS080207

Accessibility: Accessible by other means of transport

Community Leader: Yes

Registration: Yes, paper-based

Who is being registered: IDPs only

IDPs (prev. abroad)

O%

Returnees (internal) 0%

Returnees (abroad) 0%

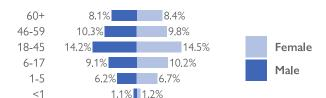
No. IDPs: 1425 Households: 285

Reason for displacement: Communal Clashes

Origin of largest IDP group: Warrap, Gogrial East

Origin of 2nd largest IDP group:

NA, NA



No. returnees: 0

Households: 0

Reason for displacement: NA

Mobility (IDPs)

Date of arrival of first IDP group: 2017-06-14 Date of arrival of last IDP group: 2017-09-23

Have the IDPs been displaced previously?

Three main reasons preventing the majority of IDPs from returning:

Lack of food, House damaged/destroyed, No livelihood

Mobility (returnees)

Date of return of first returnee group: NA Date of return of last returnee group: NA

Are there people displaced from this village / neighbourhood who have not returned yet?

Special needs

No. pregnant women: 0 No. breastfeeding mothers: 0

Total number of individuals with special needs:

Special needs include pregnant and breastfeeding women, separated, orphaned and unaccompanied children, persons with mental or physical disabilities, persons with chronic diseases or serious medical conditions and old people without caregivers.

Protection

Main security provider in the village / neighbourhood: Police militia

Health

Most common concern: Malaria Main provider: NGO/INGO

Education

Type of facility: Formal Primary Education

Availability of learning supplies: Yes Availability of teachers: Yes



Ajiep (ssid_SS0802_0047) Warrap, Gogrial West



Distance from main water source

>20 min walking

Water fit for human drinking

No

People feel safe collecting water

Yes



% collapsed or in danger of shelters*

10-25%

Average occupants

5-6

Market access (NFIs)

Yes



Conditions of most latrines

Unknown

Not reportedEvidence of open defecation

Yes

Hygiene promotion campaign

No



Access to food

Yes offsite

Frequency of food assistance

Unknown

Not reported

Market access (food)

Yes



Separate male / female latrines

Unknown

Not reported

Toilets / bathrooms lock from inside

Unknown

Not reported

Lighting around all toilets / bathrooms

Unknown

Not reported



Access to health facility

Yes

Distance from health facility

Off-site (<3 km)

Exclusion from health services

None



Security provided at location

Yes

Conflict-related incidents

No

Areas avoided by women / girls

No



Access to primary education

Yes

Distance to nearest education facility

3-5 km

% children attending primary education

51-75%

*The share of collapsed and in danger of collapse shelters in the figure above refers to IDP/returnee shelters only.

WASH

Connections to functioning pipelines: No

Main water purification method: None

Main water source for cooking / washing: Unprotected well
Main water source for drinking: Unprotected well

No. functioning boreholes: 4 Non-functioning: 2

Complaints about drinking water quality: Ye

Main problem with water: Long queue

Type of toilet: Open defecation No. garbage disposal points:

Main garbage disposal method: No waste disposal Is solid waste a problem? No

Shelter / NFIs

Main shelter type: Tukul

Shelter materials available in nature: Poles, Bamboo, Grass
Shelter mat. available from local market: Poles, Rope, Grass

Three most needed NFIs:

Emergency shelter kits, Hygiene kits, Mosquito nets

Food

Groups struggling most with food access:

IDPs, Host community

Main source of food: Cultivation/Sale of livestock

Reason for lack of market access: NA

Warrap, Gogrial West, Kuac North-Kuajok [GPS 8.25093, 27.980717]



Angui

2019-06-19

100%

Location SSID: ssid SS0802 0004

Postcode: SS080207

Accessibility: Accessible by car

Community Leader: Yes

Registration: No

Who is being registered: NA

IDPs (not prev. abroad)

0%

IDPs (prev. abroad)

Returnees (internal) 0%

Returnees (abroad)

Date of arrival of last IDP group:

0%

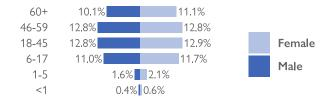
No. IDPs: 1100 Households: 220

Reason for displacement: Communal Clashes

Origin of largest IDP group: Warrap, Gogrial West

Origin of 2nd largest IDP group:

Warrap, Gogrial West



No. returnees: 0

Households: 0

Reason for displacement: NA

Mobility (IDPs)

Date of arrival of first IDP group: 2017-06-11

Have the IDPs been displaced previously?

Three main reasons preventing the majority of IDPs from returning:

Lack of food, House damaged/destroyed, No livelihood

Mobility (returnees)

Date of return of first returnee group: NA

Date of return of last returnee group: NA

Are there people displaced from this village / neighbourhood who have not returned yet?

Special needs

No. pregnant women:

11

30

No. breastfeeding mothers:

12

Total number of individuals with special needs:

Special needs include pregnant and breastfeeding women, separated, orphaned and unaccompanied children, persons with mental or physical disabilities, persons with chronic diseases or serious medical conditions and old people without caregivers.

Protection

Main security provider in the village / neighbourhood: Police militia

Health

Most common concern: Malaria Main provider: NGO/INGO

Education

Type of facility: Formal Primary Education

Availability of learning supplies: Yes Availability of teachers: Yes



Angui (ssid_SS0802_0004) Warrap, Gogrial West



Distance from main water source

>20 min walking

Water fit for human drinking

No

People feel safe collecting water

Yes



% collapsed or in danger of shelters*

Unknown Not reported

Average occupants

Unknown Not reported

Market access (NFIs)

Yes



Conditions of most latrines

Unknown Not reported

Evidence of open defecation

Yes

Hygiene promotion campaign

Yes



Access to food

Yes offsite

Frequency of food assistance

Irregular

Market access (food)

Yes



Separate male / female latrines

Unknown Not reported

Toilets / bathrooms lock from inside

Unknown

Not reported
Lighting around all toilets / bathrooms

Unknown Not reported

Access to health facility

Yes

Distance from health facility

Off-site (<3 km)

Exclusion from health services

None



Security provided at location

Yes

Conflict-related incidents

No

Areas avoided by women / girls

No



Access to primary education

Yes

Distance to nearest education facility

3-5 km

% children attending primary education

51-75%

*The share of collapsed and in danger of collapse shelters in the figure above refers to IDP/returnee shelters only.

WASH

Connections to functioning pipelines: No Main water purification method: None

Main water source for cooking / washing: Unprotected well
Main water source for drinking: Unprotected well

No. functioning boreholes: 5 Non-functioning: 1

Complaints about drinking water quality: Ye

Main problem with water: Long queue

Type of toilet: Open defecation No. garbage disposal points:

Main garbage disposal method: No waste disposal Is solid waste a problem? No

Shelter / NFIs

Main shelter type: Tukul

Shelter materials available in nature: Poles, Bamboo, Rope, Grass

Shelter mat. available from local market: Pole

Poles, Bamboo, Rope

Three most needed NFIs:

Emergency shelter kits, Hygiene kits, Mosquito nets

Food

Groups struggling most with food access:

IDPs, Returnees, Host community

Main source of food: Food assistance

Reason for lack of market access: NA

Warrap, Gogrial West, Kuac North-Kuajok [GPS 8.334768, 28.087812]



Anyuot



Location SSID: ssid_SS0802_0048

Postcode: SS080207

Accessibility: Accessible by other means of transport IDPs (prev. abroad)

Community Leader: Yes

Registration: Yes, paper-based

Who is being registered: IDPs only

IDPs (not prev. abroad)

100%

2017-10-10

Returnees (internal) 0%

Returnees (abroad) 0%

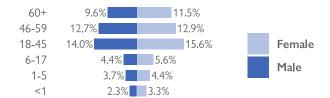
No. IDPs: 520 Households: 104

Reason for displacement: Communal Clashes

Origin of largest IDP group: Warrap, Gogrial East

Origin of 2nd largest IDP group:

NA, NA



No. returnees: 0

Households: 0

Reason for displacement: NA

Mobility (IDPs)

Date of arrival of first IDP group: 2017-03-16 Date of arrival of last IDP group:

Have the IDPs been displaced previously?

Three main reasons preventing the majority of IDPs from returning:

Lack of food, House damaged/destroyed, No livelihood

Mobility (returnees)

Date of return of first returnee group: NA Date of return of last returnee group: NA

Are there people displaced from this village / neighbourhood who have not returned yet?

Special needs

No. pregnant women: 20 No. breastfeeding mothers: 27

Total number of individuals with special needs: 60

Special needs include pregnant and breastfeeding women, separated, orphaned and unaccompanied children, persons with mental or physical disabilities, persons with chronic diseases or serious medical conditions and old people without caregivers.

Protection

Main security provider in the village / neighbourhood: Police militia

Health

Most common concern: Malaria Main provider: NGO/INGO

Education

Type of facility: Formal Primary Education

Availability of learning supplies: Yes Availability of teachers: Yes



Anyuot (ssid_SS0802_0048) Warrap, Gogrial West



Distance from main water source

>20 min walking

Water fit for human drinking

Yes

People feel safe collecting water

Yes



% collapsed or in danger of shelters*

25-50%

Average occupants

5-6

Market access (NFIs)

No



Conditions of most latrines

Unknown Not reported

Evidence of open defecation

Yes

Hygiene promotion campaign

Yes



Access to food

Yes offsite

Frequency of food assistance

Unknown

Not reported

Market access (food)

Yes



Separate male / female latrines

Unknown

Not reported
Toilets / bathrooms lock from inside

Unknown

Not reported

Lighting around all toilets / bathrooms

Unknown

Not reported



Access to health facility

Yes

Distance from health facility

Off-site (<3 km)

Exclusion from health services

None



Security provided at location

Yes

Conflict-related incidents

No

Areas avoided by women / girls

No



Access to primary education

Yes

Distance to nearest education facility

6-10 km

% children attending primary education

51-75%

*The share of collapsed and in danger of collapse shelters in the figure above refers to IDP/returnee shelters only.

WASH

Connections to functioning pipelines: No Main water purification method: None

Main water source for cooking / washing: Unprotected well
Main water source for drinking: Unprotected well

No. functioning boreholes: 5 Non-functioning: NA

Complaints about drinking water quality: Ye

Main problem with water: Long queue

Type of toilet: Open defecation No. garbage disposal points:

Main garbage disposal method: No waste disposal Is solid waste a problem? No

Shelter / NFIs

Main shelter type: Tukul

Shelter materials available in nature: Poles, Bamboo, Grass Shelter mat. available from local market: Poles, Bamboo, Grass

Three most needed NFIs:

Emergency shelter kits, Hygiene kits, Mosquito nets

Food

Groups struggling most with food access: IDPs

Main source of food: Cultivation/Sale of livestock

Reason for lack of market access: NA

Warrap, Gogrial West, Kuac North-Kuajok [GPS 8.18641, 27.9964]



LukLuk

IOM DISPLACEMENT TRACKING MATRIX SOUTH SUDAN

2019-05-20

100%

Location SSID: ssid_SS0802_0001

Postcode: SS080207

Accessibility: Accessible by car

Community Leader: Yes

Registration: No

Who is being registered: NA

IDPs (not prev. abroad)

IDPs (prev. abroad) 0%

Returnees (internal) 0%

Returnees (abroad) 0%

Date of arrival of last IDP group:

No. IDPs: 1710 Households: 342

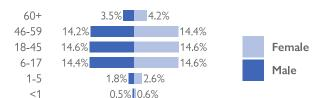
Reason for displacement: Communal Clashes

Origin of largest IDP group:

Warrap, Gogrial East

Origin of 2nd largest IDP group:

Warrap, Gogrial East



No. returnees: 0

Households: 0

Reason for displacement: NA

Mobility (IDPs)

Date of arrival of first IDP group: 2017-07-12

Have the IDPs been displaced previously?

Three main reasons preventing the majority of IDPs from returning:

Lack of food, House damaged/destroyed, No livelihood

Mobility (returnees)

Date of return of first returnee group: NA Date of return of last returnee group: NA

Are there people displaced from this village / neighbourhood who have not returned yet?

Special needs

No. pregnant women: 40 No. breastfeeding mothers: 43

Total number of individuals with special needs: 96

Special needs include pregnant and breastfeeding women, separated, orphaned and unaccompanied children, persons with mental or physical disabilities, persons with chronic diseases or serious medical conditions and old people without caregivers.

Protection

Main security provider in the village / neighbourhood: Police militia

Health

Most common concern: Malaria Main provider: NGO/INGO

Education

Type of facility: Formal Primary Education

Availability of learning supplies: Yes Availability of teachers: Yes



LukLuk (ssid_SS0802_0001) Warrap, Gogrial West



Distance from main water source

>20 min walking

Water fit for human drinking

No

People feel safe collecting water

Yes



% collapsed or in danger of shelters*

10-25%

Average occupants

5-6

Market access (NFIs)

Yes



Conditions of most latrines

Unknown Not reported

Evidence of open defecation

Yes

Hygiene promotion campaign

Yes



Access to food

Yes offsite

Frequency of food assistance

Unknown

Not reported

Market access (food)

Yes



Separate male / female latrines

Unknown

Not reported
Toilets / bathrooms lock from inside

Unknown

Not reported

Lighting around all toilets / bathrooms

Unknown

Not reported



Access to health facility

Yes

Distance from health facility

Off-site (<3 km)

Exclusion from health services

None



Security provided at location

Yes

Conflict-related incidents

No

Areas avoided by women / girls

No



Access to primary education

Yes

Distance to nearest education facility

3-5 km

% children attending primary education

51-75%

*The share of collapsed and in danger of collapse shelters in the figure above refers to IDP/returnee shelters only.

WASH

Connections to functioning pipelines: No

Main water purification method: None

Main water source for cooking / washing: Unprotected well
Main water source for drinking: Unprotected well

No. functioning boreholes: 7 Non-functioning: 2

Complaints about drinking water quality: Yes

Main problem with water: Long queue

Type of toilet: Open defecation No. garbage disposal points:

Main garbage disposal method: No waste disposal Is solid waste a problem? No

Shelter / NFIs

Main shelter type: Tukul

Shelter materials available in nature: Poles, Bamboo, Rope, Grass

Shelter mat. available from local market: Poles, Rope, Grass

Three most needed NFIs:

Emergency shelter kits, Hygiene kits, Mosquito nets

Food

Groups struggling most with food access:

IDPs, Host community

Main source of food: Cultivation/Sale of livestock

Reason for lack of market access: NA

Warrap, Gogrial West, Kuac North-Kuajok [GPS 8.34363, 27.950825]



Mathiang

IOM DISPLACEMENT TRACKING MATRIX SOUTH SUDAN

Location SSID: ssid_SS0802_0028

Postcode: SS080207

Accessibility: Accessible by car

Community Leader: Yes

Registration: No

Who is being registered: NA

IDPs (not prev. abroad)

IDPs (prev. abroad)

Returnees (internal)

0%

0%

Returnees (abroad)

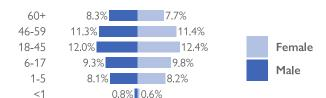
No. IDPs: 2105 Households: 421

Reason for displacement: Communal Clashes

Origin of largest IDP group: Warrap, Gogrial East

Origin of 2nd largest IDP group:

NA, NA



No. returnees: 0

Households: 0

Reason for displacement: NA

Mobility (IDPs)

Date of arrival of first IDP group: 2015-12-10 Date of arrival of last IDP group: 2019-04-03

Have the IDPs been displaced previously?

Yes

Three main reasons preventing the majority of IDPs from returning:

Lack of food, House damaged/destroyed, No livelihood

Mobility (returnees)

Date of return of first returnee group: NA Date of return of last returnee group: NA

Are there people displaced from this village / neighbourhood who have not returned yet?

Special needs

No. pregnant women: 30 No. breastfeeding mothers: 39

Total number of individuals with special needs: 78

Special needs include pregnant and breastfeeding women, separated, orphaned and unaccompanied children, persons with mental or physical disabilities, persons with chronic diseases or serious medical conditions and old people without caregivers.

Protection

Main security provider in the village / neighbourhood: Police militia

Health

Most common concern: Malaria Main provider: NGO/INGO

Education

Type of facility: Formal Primary Education

Availability of learning supplies: Yes Availability of teachers: Yes



Mathiang (ssid_SS0802_0028) Warrap, Gogrial West



Distance from main water source

>20 min walking

Water fit for human drinking

No

People feel safe collecting water

Yes



% collapsed or in danger of shelters*

10-25%

Average occupants

5-6

Market access (NFIs)

Yes



Conditions of most latrines

Unknown Not reported

Evidence of open defecation

Yes

Hygiene promotion campaign

Yes



Access to food

Yes offsite

Frequency of food assistance

Irregular

Market access (food)

Yes



Separate male / female latrines

Unknown

Not reported
Toilets / bathrooms lock from inside

Unknown

Not reported

Lighting around all toilets / bathrooms

Unknown

Not reported



Access to health facility

Yes

Distance from health facility

Off-site (<3 km)

Exclusion from health services

None



Security provided at location

Yes

Conflict-related incidents

No

Areas avoided by women / girls

No



Access to primary education

Yes

Distance to nearest education facility

3-5 km

% children attending primary education

51-75%

*The share of collapsed and in danger of collapse shelters in the figure above refers to IDP/returnee shelters only.

WASH

Connections to functioning pipelines: Yes

Main water purification method: None

Main water source for cooking / washing: Hand Pumps
Main water source for drinking: Hand Pumps

No. functioning boreholes: 5 Non-functioning: 1

Complaints about drinking water quality: Ye

Main problem with water: Long queue

Type of toilet: Open defecation No. garbage disposal points:

Main garbage disposal method: No waste disposal Is solid waste a problem? No

Shelter / NFIs

Main shelter type: Tukul

Shelter materials available in nature: Poles, Bamboo, Grass
Shelter mat. available from local market: Poles, Rope, Grass

Three most needed NFIs:

Emergency shelter kits, Hygiene kits, Mosquito nets

Food

Groups struggling most with food access:

IDPs, Returnees

Main source of food: Cash assistance Reason for lack of market access: NA

144

Warrap, Gogrial West, Kuac North-Kuajok [GPS 8.3558, 27.932948]



Monyjoch

IOM DISPLACEMENT TRACKING MATRIX SOUTH SUDAN

Location SSID: ssid_SS0802_0032

Postcode: SS080207

Accessibility: Accessible by car

Community Leader: Yes

Registration: No

Who is being registered: NA

IDPs (not prev. abroad)

IDPs (prev. abroad)

Returnees (internal)

0%

0%

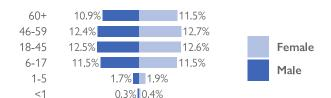
Returnees (abroad)

No. IDPs: 1650 Households: 332

Reason for displacement: Communal Clashes

Origin of largest IDP group: Warrap, Gogrial West Origin of 2nd largest IDP group:

NA. NA



No. returnees: 0

Households: 0

Reason for displacement: NA

Mobility (IDPs)

Date of arrival of first IDP group: 2017-05-13 Date of arrival of last IDP group: 2019-05-18

Have the IDPs been displaced previously?

Yes

Three main reasons preventing the majority of IDPs from returning:

Lack of food, House damaged/destroyed, No livelihood

Mobility (returnees)

Date of return of first returnee group: NA Date of return of last returnee group: NA

Are there people displaced from this village / neighbourhood who have not returned yet?

Special needs

No. pregnant women: 86 No. breastfeeding mothers: 37

Total number of individuals with special needs: 149

Special needs include pregnant and breastfeeding women, separated, orphaned and unaccompanied children, persons with mental or physical disabilities, persons with chronic diseases or serious medical conditions and old people without caregivers.

Protection

Main security provider in the village / neighbourhood: Police militia

Health

Most common concern: Malaria Main provider: NGO/INGO

Education

Type of facility: Formal Primary Education

Availability of learning supplies: Yes Availability of teachers: Yes



Monyjoch (ssid_SS0802_0032) Warrap, Gogrial West



Distance from main water source

>20 min walking

Water fit for human drinking

No

People feel safe collecting water

Yes



% collapsed or in danger of shelters*

Unknown Not reported

Average occupants

Unknown Not reported

Market access (NFIs)

Yes



Conditions of most latrines

Unknown Not reported

Evidence of open defecation

Yes

Hygiene promotion campaign

Yes



Access to food

Yes offsite

Frequency of food assistance

Irregular

Market access (food)

Yes



Separate male / female latrines

Unknown Not reported

Toilets / bathrooms lock from inside

Unknown

Not reported

Lighting around all toilets / bathrooms

Unknown Not reported



Access to health facility

Yes

Distance from health facility

Off-site (<3 km)

Exclusion from health services

None



Security provided at location

Yes

Conflict-related incidents

No

Areas avoided by women / girls

No



Access to primary education

Yes

Distance to nearest education facility

3-5 km

% children attending primary education

51-75%

*The share of collapsed and in danger of collapse shelters in the figure above refers to IDP/returnee shelters only.

WASH

Connections to functioning pipelines: No

Main water purification method: None

Main water source for cooking / washing: Hand Pumps
Main water source for drinking: Hand Pumps

No. functioning boreholes: 6 Non-functioning: 2

Complaints about drinking water quality: Yes

Main problem with water: Long queue

Type of toilet: Open defecation No. garbage disposal points:

Main garbage disposal method: No waste disposal Is solid waste a problem? No

Shelter / NFIs

Main shelter type: Tukul

Shelter materials available in nature: Poles, Bamboo, Rope Shelter mat. available from local market: Poles, Bamboo, Rope

Three most needed NFIs:

Emergency shelter kits, Hygiene kits, Mosquito nets

Food

Groups struggling most with food access:

IDPs, Returnees, Host community

Main source of food: Cash assistance

Reason for lack of market access:

Warrap, Gogrial West, Kuac North-Kuajok [GPS 8.334768, 28.087812]



Panthoi



Location SSID: ssid_SS0802_0011

Postcode: SS080207

Accessibility: Accessible by car

Community Leader: Yes

Registration: No

Who is being registered: NA

IDPs (not prev. abroad)

IDPs (prev. abroad)

Returnees (internal)

0%

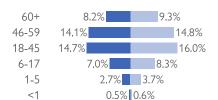
0%

Returnees (abroad)

No. IDPs: 815 Households: 163

Reason for displacement: Conflict

Origin of largest IDP group: Warrap, Gogrial West Origin of 2nd largest IDP group: Western Bahr El Ghazal, Jur River





No. returnees: 0 Households: 0

Reason for displacement: NA

Mobility (IDPs)

Date of arrival of first IDP group: 2017-05-20 Date of arrival of last IDP group: 2019-06-03

Have the IDPs been displaced previously?

140

Three main reasons preventing the majority of IDPs from returning: Lack of food, House damaged/destroyed, Lack of safety

Mobility (returnees)

Date of return of first returnee group: NA Date of return of last returnee group: NA

Are there people displaced from this village / neighbourhood who have not returned yet?

Special needs

No. pregnant women: 6 No. breastfeeding mothers: 8

Total number of individuals with special needs: 20

Special needs include pregnant and breastfeeding women, separated, orphaned and unaccompanied children, persons with mental or physical disabilities, persons with chronic diseases or serious medical conditions and old people without caregivers.

Protection

Main security provider in the village / neighbourhood: Local Authorities

Health

Most common concern: Malaria Main provider: Government

Education

Type of facility: Temporary Learning Spaces

Availability of learning supplies: No Availability of teachers: Yes



Panthoi (ssid_SS0802_0011) Warrap, Gogrial West



Distance from main water source

>20 min walking

Water fit for human drinking

No

People feel safe collecting water

No



% collapsed or in danger of shelters*

50-75%

Average occupants

5-6

Market access (NFIs)

Yes



Conditions of most latrines

Unknown
Not reported

Evidence of open defecation

Yes

Hygiene promotion campaign

Yes



Access to food

Yes offsite

Frequency of food assistance

Unknown

Not reported

Market access (food)

Yes



Separate male / female latrines

Unknown

Not reported
Toilets / bathrooms lock from inside

Unknown

Not reported

Lighting around all toilets / bathrooms

Unknown

Not reported



Access to health facility

Yes

Distance from health facility

On-site (>3 km)

Exclusion from health services

None



Security provided at location

Yes

Conflict-related incidents

No

Areas avoided by women / girls

No



Access to primary education

Yes

Distance to nearest education facility

3-5 km

% children attending primary education

25-50%

*The share of collapsed and in danger of collapse shelters in the figure above refers to IDP/returnee shelters only.

WASH

Connections to functioning pipelines: No

Main water purification method: Tablets

Main water source for cooking / washing: Hand Pumps
Main water source for drinking: Hand Pumps

No. functioning boreholes: 4 Non-functioning: 2

Complaints about drinking water quality: No Main problem with water: NA

Type of toilet: Open defecation No. garbage disposal points: 0

Main garbage disposal method: No waste disposal Is solid waste a problem? Yes

Shelter / NFIs

Main shelter type: Temporary shelter (Rakooba)

Shelter materials available in nature: Poles, Rope, Grass Shelter mat. available from local market: Poles, Rope, Grass

Three most needed NFIs:

Emergency shelter kits, Kitchen sets, Bedding sets

Food

Groups struggling most with food access:

IDPs, Host community

Main source of food: Bought w

Bought with cash from market

Reason for lack of market access: NA



Adeet



Location SSID: ssid SS0802 0045

Postcode: SS080208

Accessibility: Accessible by other means of transport

Community Leader: Yes

Registration: No

Who is being registered: NA

85.7% IDPs (not prev. abroad) IDPs (prev. abroad) 0.0% Returnees (internal)

Returnees (abroad)

1.7%

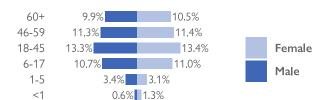
No. IDPs: 1770 Households: 354

Reason for displacement: Communal Clashes

Origin of largest IDP group: Warrap, Gogrial East

Origin of 2nd largest IDP group:

NA. NA



No. returnees: 295

Households: 59

Reason for displacement: Communal Clashes



Mobility (IDPs)

Date of arrival of first IDP group: Date of arrival of last IDP group: 2017-03-26 2017-07-17

Have the IDPs been displaced previously?

Three main reasons preventing the majority of IDPs from returning:

Lack of food, House damaged/destroyed, Lack of safety

Mobility (returnees)

Date of return of first returnee group: 2017-04-05 Date of return of last returnee group: 2017-08-14

Are there people displaced from this village / neighbourhood who have not returned yet?

Special needs

No. pregnant women: 15 No. breastfeeding mothers: 20

Total number of individuals with special needs: 43

Special needs include pregnant and breastfeeding women, separated, orphaned and unaccompanied children, persons with mental or physical disabilities, persons with chronic diseases or serious medical conditions and old people without caregivers.

Protection

Main security provider in the village / neighbourhood: Local Authorities

Health

Main provider: NGO/INGO Most common concern: Malaria

Education

Type of facility: Formal Primary Education

Availability of learning supplies: No Availability of teachers: Yes



Adeet (ssid_SS0802_0045) Warrap, Gogrial West



Distance from main water source

<20 min walking

Water fit for human drinking

Yes

People feel safe collecting water

Yes



% collapsed or in danger of shelters*

0-10%

Average occupants

5-6

Market access (NFIs)

No



Conditions of most latrines

Unknown

Not reported

Evidence of open defecation

Yes

Hygiene promotion campaign

No



Access to food

Yes offsite

Frequency of food assistance

Unknown

Not reported

Market access (food)

Yes



Separate male / female latrines

Unknown

Not reported

Toilets / bathrooms lock from inside

Unknown

Not reported

Lighting around all toilets / bathrooms

Unknown

Not reported



Access to health facility

Yes

Distance from health facility

On-site (>3 km)

Exclusion from health services

None



Security provided at location

Yes

Conflict-related incidents

Yes

Areas avoided by women / girls

Yes



Access to primary education

Yes

Distance to nearest education facility

1-2 km

% children attending primary education

25-50%

*The share of collapsed and in danger of collapse shelters in the figure above refers to IDP/returnee shelters only.

WASH

Connections to functioning pipelines: No

Main water purification method: Boiling

Main water source for cooking / washing: Hand Pumps
Main water source for drinking: Hand Pumps

No. functioning boreholes: 3 Non-functioning: 1

Complaints about drinking water quality: Ye

Main problem with water: Long queue

Type of toilet: Open defecation No. garbage disposal points:

Main garbage disposal method: No waste disposal Is solid waste a problem? Yes

Shelter / NFIs

Main shelter type: Tukul

Shelter materials available in nature: Poles, Rope, Grass Shelter mat. available from local market: Poles, Rope, Grass

Three most needed NFIs:

Kitchen sets, Bedding sets, Hygiene kits

Food

Groups struggling most with food access:

IDPs, Returnees, Host community

Main source of food: Cultivation/Sale of livestock

Reason for lack of market access: NA

Warrap, Gogrial West, Kuac South [GPS 8.115191, 27.924058]



Agukic

Location SSID: ssid_SS0802_0012

Postcode: SS080208

Accessibility: Accessible by car

Community Leader: Yes

Registration: No

Who is being registered: NA

IOM DISPLACEMENT TRACKING MATRIX SOUTH SUDAN

2019-05-05

100%

IDPs (not prev. abroad)

0%

Returnees (internal) 0%

IDPs (prev. abroad)

Returnees (abroad) 0%

No. IDPs: 1710 Households: 342

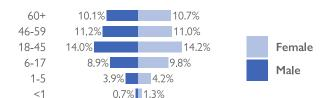
Reason for displacement: Communal Clashes

Origin of largest IDP group:

Warrap, Gogrial East

Origin of 2nd largest IDP group:

Warrap, Gogrial East



No. returnees: 0

Households: 0

Reason for displacement: NA

Mobility (IDPs)

Date of arrival of first IDP group: 2017-05-10 Date of arrival of last IDP group:

Have the IDPs been displaced previously?

Yes

Three main reasons preventing the majority of IDPs from returning:

House damaged/destroyed, Lack of safety, No livelihood

Mobility (returnees)

Date of return of first returnee group: NA Date of return of last returnee group: NA

Are there people displaced from this village / neighbourhood who have not returned yet?

Special needs

No. pregnant women: 15 No. breastfeeding mothers: 14

Total number of individuals with special needs: 35

Special needs include pregnant and breastfeeding women, separated, orphaned and unaccompanied children, persons with mental or physical disabilities, persons with chronic diseases or serious medical conditions and old people without caregivers.

Protection

Main security provider in the village / neighbourhood: Police militia

Health

Most common concern: Malaria Main provider: NGO/INGO

Education

Type of facility: Formal Primary Education

Availability of learning supplies: Yes Availability of teachers: Yes



Agukic (ssid_SS0802_0012) Warrap, Gogrial West



Distance from main water source

>20 min walking

Water fit for human drinking

No

People feel safe collecting water

Yes



% collapsed or in danger of shelters*

10-25%

Average occupants

5-6

Market access (NFIs)

Yes



Conditions of most latrines

Unknown Not reported

Evidence of open defecation

Yes

Hygiene promotion campaign

Yes



Access to food

Yes offsite

Frequency of food assistance

Once a month

Market access (food)

Yes



Separate male / female latrines

Unknown

Not reported
Toilets / bathrooms lock from inside

Unknown

Not reported

Lighting around all toilets / bathrooms

Unknown

Not reported



Access to health facility

Yes

Distance from health facility

Off-site (>3 km)

Exclusion from health services

None



Security provided at location

Yes

Conflict-related incidents

No

Areas avoided by women / girls

No



Access to primary education

Yes

Distance to nearest education facility

3-5 km

% children attending primary education

51-75%

IDPs

*The share of collapsed and in danger of collapse shelters in the figure above refers to IDP/returnee shelters only.

WASH

Connections to functioning pipelines: No

Main water purification method: None

Main water source for cooking / washing: Unprotected well
Main water source for drinking: Unprotected well

No. functioning boreholes: 5 Non-functioning: 1

Complaints about drinking water quality: Ye

Main problem with water: Long queue

Type of toilet: Open defecation No. garbage disposal points:

Main garbage disposal method: No waste disposal Is solid waste a problem? No

Shelter / NFIs

Main shelter type: Tukul

Shelter materials available in nature: Poles, Rope, Grass Shelter mat. available from local market: Poles, Rope, Grass

Three most needed NFIs:

Emergency shelter kits, Hygiene kits, Mosquito nets

Food

Groups struggling most with food access:

Main source of food: Food assistance
Reason for lack of market access: NA

Warrap, Gogrial West, Kuac South [GPS 8.097436, 28.00903]



Dong

Location SSID: ssid SS0802 0017

Postcode: SS080208

Accessibility: Accessible by car

Community Leader: Yes

Registration: No

Who is being registered: NA

IOM DISPLACEMENT TRACKING MATRIX SOUTH SUDAN

100%

IDPs (not prev. abroad)

IDPs (prev. abroad)

Returnees (internal)

Returnees (abroad)

0%

0%

0%

No. IDPs: 3750 Households: 750

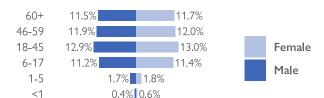
Reason for displacement: Communal Clashes

Origin of largest IDP group:

Warrap, Gogrial East

Origin of 2nd largest IDP group:

NA, NA



No. returnees: 0

Households: 0

Reason for displacement: NA

Mobility (IDPs)

Date of arrival of first IDP group: NA Date of arrival of last IDP group: NA

Have the IDPs been displaced previously?

Three main reasons preventing the majority of IDPs from returning:

Unknown

Mobility (returnees)

Date of return of first returnee group: NA Date of return of last returnee group: NA

Are there people displaced from this village / neighbourhood who have not returned yet?

Special needs

No. pregnant women: 14 No. breastfeeding mothers: 20

Total number of individuals with special needs: 43

Special needs include pregnant and breastfeeding women, separated, orphaned and unaccompanied children, persons with mental or physical disabilities, persons with chronic diseases or serious medical conditions and old people without caregivers.

Protection

Main security provider in the village / neighbourhood: Police militia

Health

Most common concern: Malaria Main provider: NGO/INGO

Education

Type of facility: Formal Primary Education

Availability of learning supplies: Yes Availability of teachers: Yes



Dong (ssid_SS0802_0017) Warrap, Gogrial West



Distance from main water source

>20 min walking

Water fit for human drinking

No

People feel safe collecting water

Yes



% collapsed or in danger of shelters*

25-50%

Average occupants

5-6

Market access (NFIs)

Yes



Conditions of most latrines

Unknown Not reported

Evidence of open defecation

Yes

Hygiene promotion campaign

Yes



Access to food

Yes offsite

Frequency of food assistance

Irregular

Market access (food)

Yes



Separate male / female latrines

Unknown

Not reported
Toilets / bathrooms lock from inside

Unknown

Not reported

Lighting around all toilets / bathrooms

Unknown

Not reported



Access to health facility

Yes

Distance from health facility

Off-site (<3 km)

Exclusion from health services

None



Security provided at location

Yes

Conflict-related incidents

No

Areas avoided by women / girls

No



Access to primary education

Yes

Distance to nearest education facility

3-5 km

% children attending primary education

51-75%

*The share of collapsed and in danger of collapse shelters in the figure above refers to IDP/returnee shelters only.

WASH

Connections to functioning pipelines: No

Main water purification method: None

Main water source for cooking / washing: Unprotected well
Main water source for drinking: Unprotected well

No. functioning boreholes: 16 Non-functioning: 5

Complaints about drinking water quality: Ye

Main problem with water: Long queue

Type of toilet: Open defecation No. garbage disposal points:

Main garbage disposal method: No waste disposal Is solid waste a problem? No

Shelter / NFIs

Main shelter type: Tukul

Shelter materials available in nature: Poles, Bamboo, Grass Shelter mat. available from local market: Poles, Bamboo, Grass

Three most needed NFIs:

Emergency shelter kits, Hygiene kits, Mosquito nets

Food

Groups struggling most with food access:

IDPs, Host community

Main source of food: Cash assistance Reason for lack of market access: NA

Warrap, Gogrial West, Kuac South [GPS 8.14, 28.18]



Guou



2017-06-21

Location SSID: ssid_SS0802_0046

Postcode: SS080208

Accessibility: Accessible by other means of transport

Community Leader: Yes

Registration: No

Who is being registered: NA

IDPs (not prev. abroad) 75.9%

IDPs (prev. abroad) 0.0%

Returnees (internal) 18.3%

5.8%

Returnees (abroad)

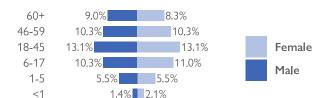
No. IDPs: 145 Households: 15

Reason for displacement: Communal Clashes

Origin of largest IDP group: Warrap, Gogrial East

Origin of 2nd largest IDP group:

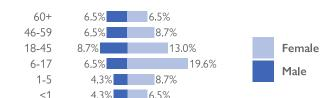
NA, NA



No. returnees: 46

Households: 15

Reason for displacement: Communal Clashes



Mobility (IDPs)

Date of arrival of first IDP group: 2016-02-13 Date of arrival of last IDP group:

Have the IDPs been displaced previously?

Three main reasons preventing the majority of IDPs from returning:

Accessibility, Lack of food, House damaged/destroyed

Mobility (returnees)

Date of return of first returnee group: 2016-11-03 Date of return of last returnee group: 2017-02-19

Are there people displaced from this village / neighbourhood who have not returned yet? Yes

Special needs

No. pregnant women: 11 No. breastfeeding mothers: 12

Total number of individuals with special needs: 48

Special needs include pregnant and breastfeeding women, separated, orphaned and unaccompanied children, persons with mental or physical disabilities, persons with chronic diseases or serious medical conditions and old people without caregivers.

Protection

Main security provider in the village / neighbourhood: Local Authorities

Health

Most common concern: Malaria Main provider: NGO/INGO

Education

Type of facility: Formal Primary Education

Availability of learning supplies: No Availability of teachers: Yes



Guou (ssid_SS0802_0046) Warrap, Gogrial West



Distance from main water source

>20 min walking

Water fit for human drinking

No

People feel safe collecting water

No



% collapsed or in danger of shelters*

Unknown Not reported

Average occupants

Unknown Not reported

Market access (NFIs)

No



Conditions of most latrines

Unknown

Not reportedEvidence of open defecation

Yes

Hygiene promotion campaign

Yes



Access to food

Yes onsite

Frequency of food assistance

Unknown

Not reported

Market access (food)

Yes



Separate male / female latrines

Unknown

Not reported

Toilets / bathrooms lock from inside

Unknown

Not reported

Lighting around all toilets / bathrooms

Unknown

Not reported



Access to health facility

Yes

Distance from health facility

On-site (>3 km)

Exclusion from health services

None



Security provided at location

Yes

Conflict-related incidents

Yes

Areas avoided by women / girls

Yes



Access to primary education

Yes

Distance to nearest education facility

1-2 km

% children attending primary education

25-50%

*The share of collapsed and in danger of collapse shelters in the figure above refers to IDP/returnee shelters only.

WASH

Connections to functioning pipelines: No
Main water purification method: None
Main water source for cooking / washing: Lake/river
Main water source for drinking: Lake/river

No. functioning boreholes: 0 Non-functioning: 0

Complaints about drinking water quality: Yes

Main problem with water: Too far

Type of toilet: Open defecation No. garbage disposal points: (

Main garbage disposal method: No waste disposal Is solid waste a problem? Yes

Shelter / NFIs

Main shelter type: Tukul

Shelter materials available in nature: Poles, Rope, Grass Shelter mat. available from local market: Poles, Rope, Grass

Three most needed NFIs:

Emergency shelter kits, Bedding sets, Hygiene kits

Food

Groups struggling most with food access: IDPs, Returnees, Host community

Main source of food: Cultivation/Sale of livestock

Reason for lack of market access: NA

Warrap, Gogrial West, Kuac South [GPS 8.13781, 28.156217]



Guryuom

Location SSID: ssid SS0802 0018

Postcode: SS080208

Accessibility: Accessible by car

Community Leader: Yes

Registration: No

Who is being registered: NA

2019-05-15

100%

IDPs (not prev. abroad) IDPs (prev. abroad) 0%

Returnees (internal) 0%

Returnees (abroad) 0%

No. IDPs: 3070 Households: 614

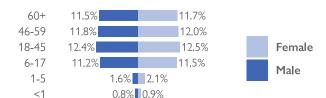
Reason for displacement: Communal Clashes

Origin of largest IDP group:

Warrap, Gogrial East

Origin of 2nd largest IDP group:

NA. NA



No. returnees: 0

Households: 0

Reason for displacement: NA

Mobility (IDPs)

Date of arrival of first IDP group: Date of arrival of last IDP group: 2017-06-10

Have the IDPs been displaced previously?

Three main reasons preventing the majority of IDPs from returning:

House damaged/destroyed, Lack of safety, No livelihood

Mobility (returnees)

Date of return of first returnee group: NA

Date of return of last returnee group: NA

Are there people displaced from this village / neighbourhood who have not returned yet?

Special needs

No. pregnant women:

24

Total number of individuals with special needs:

63

No. breastfeeding mothers:

Special needs include pregnant and breastfeeding women, separated, orphaned and unaccompanied children, persons with mental or physical disabilities, persons with chronic diseases or serious medical conditions and old people without caregivers.

30

Protection

Main security provider in the village / neighbourhood: Police militia

Health

Most common concern: Malaria Main provider: NGO/INGO

Education

Type of facility: Formal Primary Education

Availability of learning supplies: Yes Availability of teachers: Yes



Guryuom (ssid_SS0802_0018) Warrap, Gogrial West



Distance from main water source

>20 min walking

Water fit for human drinking

No

People feel safe collecting water

Yes



% collapsed or in danger of shelters*

10-25%

Average occupants

5-6

Market access (NFIs)

Yes



Conditions of most latrines

Unknown Not reported

Evidence of open defecation

Yes

Hygiene promotion campaign

Yes



Access to food

Yes offsite

Frequency of food assistance

Irregular

Market access (food)

Yes



Separate male / female latrines

Unknown

Not reported
Toilets / bathrooms lock from inside

Unknown

Not reported

Lighting around all toilets / bathrooms

Unknown

Not reported



Access to health facility

Yes

Distance from health facility

Off-site (<3 km)

Exclusion from health services

None



Security provided at location

Yes

Conflict-related incidents

No

Areas avoided by women / girls

No



Access to primary education

Yes

Distance to nearest education facility

3-5 km

% children attending primary education

51-75%

IDPs

*The share of collapsed and in danger of collapse shelters in the figure above refers to IDP/returnee shelters only.

WASH

Connections to functioning pipelines: No

Main water purification method: None

Main water source for cooking / washing: Unprotected well
Main water source for drinking: Unprotected well

No. functioning boreholes: 10 Non-functioning: 5

Complaints about drinking water quality: Ye

Main problem with water: Long queue

Type of toilet: Open defecation No. garbage disposal points:

Main garbage disposal method: Burning Is solid waste a problem? No

Shelter / NFIs

Main shelter type: Tukul

Shelter materials available in nature: Poles, Bamboo, Grass
Shelter mat. available from local market: Poles, Rope, Grass

Three most needed NFIs:

Emergency shelter kits, Hygiene kits, Mosquito nets

Food

Groups struggling most with food access:

Main source of food: Food assistance Reason for lack of market access: NA

Warrap, Gogrial West, Kuac South [GPS 8.18255, 27.998917]



Warkou



2019-05-15

Location SSID: ssid_SS0802_0040

Postcode: SS080208

Accessibility: Accessible by car

Community Leader: Yes

Registration: No

100% IDPs (not prev. abroad) IDPs (prev. abroad) Returnees (internal) 0%

0%

Date of arrival of last IDP group:

Returnees (abroad) Who is being registered: NA

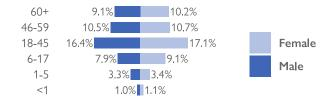
No. IDPs: 2625 Households: 525

Reason for displacement: Communal Clashes

Origin of largest IDP group: Warrap, Gogrial East

Origin of 2nd largest IDP group:

Western Bahr El Ghazal, Jur River



No. returnees: 0

Households: 0

Reason for displacement: NA

Mobility (IDPs)

Date of arrival of first IDP group: 2017-06-10

Have the IDPs been displaced previously?

Three main reasons preventing the majority of IDPs from returning:

Lack of food, House damaged/destroyed, Lack of safety

Mobility (returnees)

Date of return of first returnee group: NA Date of return of last returnee group: NA

Are there people displaced from this village / neighbourhood who have not returned yet?

Special needs

No. pregnant women: 15 No. breastfeeding mothers: 20

Total number of individuals with special needs: 43

Special needs include pregnant and breastfeeding women, separated, orphaned and unaccompanied children, persons with mental or physical disabilities, persons with chronic diseases or serious medical conditions and old people without caregivers.

Protection

Main security provider in the village / neighbourhood: Police militia

Health

Main provider: NGO/INGO Most common concern: Malaria

Education

Type of facility: Formal Primary Education

Availability of learning supplies: Yes Availability of teachers: Yes



Warkou (ssid_SS0802_0040) Warrap, Gogrial West



Distance from main water source

>20 min walking

Water fit for human drinking

No

People feel safe collecting water

Yes



% collapsed or in danger of shelters*

10-25%

Average occupants

5-6

Market access (NFIs)

Yes



Conditions of most latrines

Unknown Not reported

Evidence of open defecation

Yes

Hygiene promotion campaign

No



Access to food

Yes offsite

Frequency of food assistance

Irregular

Market access (food)

Yes



Separate male / female latrines

Unknown

Not reported
Toilets / bathrooms lock from inside

Unknown

Not reported

Lighting around all toilets / bathrooms

Unknown

Not reported



Access to health facility

Yes

Distance from health facility

Off-site (<3 km)

Exclusion from health services

None



Security provided at location

Yes

Conflict-related incidents

No

Areas avoided by women / girls

No



Access to primary education

Yes

Distance to nearest education facility

1-2 km

% children attending primary education

51-75%

*The share of collapsed and in danger of collapse shelters in the figure above refers to IDP/returnee shelters only.

WASH

Connections to functioning pipelines: No

Main water purification method: None

Main water source for cooking / washing: Hand Pumps
Main water source for drinking: Hand Pumps

No. functioning boreholes: 12 Non-functioning: 6

Complaints about drinking water quality: Yes

Main problem with water: Long queue

Type of toilet: Open defecation No. garbage disposal points:

Main garbage disposal method: No waste disposal Is solid waste a problem? No

Shelter / NFIs

Main shelter type: Tukul

Shelter materials available in nature: Poles, Bamboo, Grass
Shelter mat. available from local market: Poles, Rope, Grass

Three most needed NFIs:

Emergency shelter kits, Hygiene kits, Mosquito nets

Food

Groups struggling most with food access:

Reason for lack of market access:

IDPs, Returnees, Host community

Main source of food: Food assistance

160



Abarkou



2018-03-07

100%

Location SSID: ssid_SS0802_0054

Postcode: SS080209

0%

IDPs (not prev. abroad)

Accessibility: Accessible by other means of transport IDPs (prev. abroad)

Community Leader: Yes

Returnees (internal)

0%

0%

Registration: Yes, paper-based

Returnees (abroad)

Who is being registered: IDPs only

No. IDPs: 175 Households: 35

Reason for displacement: Conflict

Origin of largest IDP group: Warrap, Gogrial West Origin of 2nd largest IDP group:

NA. NA



Female

Male

No. returnees: 0

Households: 0

Reason for displacement: NA

Mobility (IDPs)

Date of arrival of first IDP group: Date of arrival of last IDP group: 2015-01-01

Have the IDPs been displaced previously?

Three main reasons preventing the majority of IDPs from returning:

Lack of food, House damaged/destroyed, Lack of safety

Mobility (returnees)

Date of return of first returnee group: NA Date of return of last returnee group: NA

Are there people displaced from this village / neighbourhood who have not returned yet? Unknown

Special needs

No. pregnant women: No. breastfeeding mothers:

Total number of individuals with special needs: 11

Special needs include pregnant and breastfeeding women, separated, orphaned and unaccompanied children, persons with mental or physical disabilities, persons with chronic diseases or serious medical conditions and old people without caregivers.

Protection

Main security provider in the village / neighbourhood: Local Authorities

Health

Most common concern: Malaria Main provider: NGO/INGO

Education

Type of facility: Formal Primary Education

Availability of learning supplies: No Availability of teachers: Yes



Abarkou (ssid SS0802 0054) Warrap, Gogrial West



Distance from main water source

>20 min walking

Water fit for human drinking

No

People feel safe collecting water

No



% collapsed or in danger of shelters*

0-10%

Average occupants

1-4

Market access (NFIs)

No



Conditions of most latrines

Unknown Not reported

Evidence of open defecation

Yes

Hygiene promotion campaign

Yes



Access to food

Yes offsite

Frequency of food assistance

Once a month

Market access (food)

Yes



Separate male / female latrines

Unknown

Not reported Toilets / bathrooms lock from inside

Unknown

Not reported

Lighting around all toilets / bathrooms

Unknown

Not reported



Access to health facility

Yes

Distance from health facility

Mobile clinic / HEW

Exclusion from health services

None



Security provided at location

Yes

Conflict-related incidents

Unknown

Not reported

Areas avoided by women / girls

No



Access to primary education

Yes

Distance to nearest education facility

6-10 km

% children attending primary education

25-50%

IDPs

*The share of collapsed and in danger of collapse shelters in the figure above refers to IDP/returnee shelters only.

WASH

Connections to functioning pipelines: No

Main water purification method: Filtering

Main water source for cooking / washing: Hand Pumps Main water source for drinking: Hand Pumps

No. functioning boreholes: Non-functioning: 0

Complaints about drinking water quality: Yes Main problem with water: Too far

Type of toilet: Open defecation No. garbage disposal points:

Main garbage disposal method: Unknown

Is solid waste a problem? Unknown

Shelter / NFIs

Main shelter type: Temporary shelter (Rakooba)

Shelter materials available in nature: Poles, Bamboo, Rope, Grass Shelter mat. available from local market: Poles, Bamboo, Rope, Grass

Three most needed NFIs:

Emergency shelter kits, Hygiene kits, Mosquito nets

Food

Groups struggling most with food access:

Main source of food: Cash assistance Reason for lack of market access:



Adeer



100%

Location SSID: ssid_SS0802_0055

Postcode: SS080209

IDPs (not prev. abroad)

Accessibility: Accessible by other means of transport IDPs (prev. abroad)

Community Leader: Yes

Returnees (internal)

0%

Registration: Yes, paper-based

Returnees (abroad)

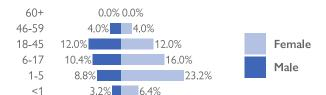
0%

No. IDPs: 125 Households: 25

Reason for displacement: Communal Clashes

Origin of largest IDP group: Warrap, Gogrial West Origin of 2nd largest IDP group:

NA. NA



No. returnees: 0

Households: 0

Reason for displacement: NA

Mobility (IDPs)

Who is being registered: IDPs, returnees and host community

Date of arrival of first IDP group: 2015-02-01 Date of arrival of last IDP group:

2017-01-01

Have the IDPs been displaced previously?

Three main reasons preventing the majority of IDPs from returning: Lack of food, House damaged/destroyed, Lack of safety

Mobility (returnees)

Date of return of first returnee group: NA

Date of return of last returnee group: NA

Are there people displaced from this village / neighbourhood who have not returned yet?

Special needs

No. pregnant women:

12

No. breastfeeding mothers:

10

Total number of individuals with special needs: 22

Special needs include pregnant and breastfeeding women, separated, orphaned and unaccompanied children, persons with mental or physical disabilities, persons with chronic diseases or serious medical conditions and old people without caregivers.

Protection

Main security provider in the village / neighbourhood:

NA

Local Authorities

Health

Most common concern:

Malaria

Main provider: NA

Education

Type of facility:

Availability of learning supplies: NA Availability of teachers: NA



Adeer (ssid_SS0802_0055) Warrap, Gogrial West



Distance from main water source

>20 min walking

Water fit for human drinking

No

People feel safe collecting water

No



% collapsed or in danger of shelters*

Unknown Not reported

Average occupants

Unknown
Not reported

Market access (NFIs)

No



Conditions of most latrines

Unknown Not reported

Evidence of open defecation

Yes

Hygiene promotion campaign

Yes



Access to food

Yes onsite

Frequency of food assistance

Once a month

Market access (food)

No



Separate male / female latrines

Unknown
Not reported

Toilets / bathrooms lock from inside

Unknown

Not reported

Lighting around all toilets / bathrooms

Unknown

Not reported



Access to health facility

No

Distance from health facility

Unknown

Not reported

Exclusion from health services

Unknown Not reported



Security provided at location

Yes

Conflict-related incidents

Unknown

Not reported

Areas avoided by women / girls

No



Access to primary education

No

Distance to nearest education facility

Unknown

Not reported

% children attending primary education

Unknown

IDPs

Not reported

*The share of collapsed and in danger of collapse shelters in the figure above refers to IDP/returnee shelters only.

WASH

Connections to functioning pipelines: No

Main water purification method: Filtering

Main water source for cooking / washing: Hand Pumps
Main water source for drinking: Hand Pumps

No. functioning boreholes: 0 Non-functioning: 0

Complaints about drinking water quality: Yes

Main problem with water: Too far

Type of toilet: Open defecation No. garbage disposal points: C

Main garbage disposal method: No waste disposal Is solid waste a problem? Yes

Shelter / NFIs

Main shelter type: Tukul

Shelter materials available in nature: Poles, Bamboo, Rope, Grass Shelter mat. available from local market: Poles, Bamboo, Rope, Grass

Three most needed NFIs:

Emergency shelter kits, Kitchen sets, Hygiene kits

Food

Groups struggling most with food access:

Main source of food: Food assistance
Reason for lack of market access: Distance



Awei Ngok



2017-01-01

Location SSID: ssid_SS0802_0056

Postcode: SS080209

Accessibility: Accessible by foot

Community Leader: Yes

Registration: Yes, paper-based

Who is being registered: IDPs only

IDPs (not prev. abroad)

IDPs (prev. abroad)

Returnees (internal)

0%

0%

Returnees (abroad)

No. IDPs: 40 Households: 8

Reason for displacement: Conflict

Origin of largest IDP group:

Unity, Mayom

Origin of 2nd largest IDP group:

NA. NA



Female Male

No. returnees: 0

Households: 0

Reason for displacement: NA

Mobility (IDPs)

Date of arrival of first IDP group: 2016-01-01 Date of arrival of last IDP group:

Have the IDPs been displaced previously?

Yes

Three main reasons preventing the majority of IDPs from returning:

Lack of food, House damaged/destroyed, Lack of safety

Mobility (returnees)

Date of return of first returnee group: NA Date of return of last returnee group: NA

Are there people displaced from this village / neighbourhood who have not returned yet?

Special needs

No. pregnant women: 2 No. breastfeeding mothers:

Total number of individuals with special needs:

Special needs include pregnant and breastfeeding women, separated, orphaned and unaccompanied children, persons with mental or physical disabilities, persons with chronic diseases or serious medical conditions and old people without caregivers.

Protection

Main security provider in the village / neighbourhood: Local Authorities

Health

Most common concern: Malaria Main provider: NA

Education

Type of facility: NA

Availability of learning supplies: NA Availability of teachers: NA



Awei Ngok (ssid_SS0802_0056) Warrap, Gogrial West



Distance from main water source

>20 min walking

Water fit for human drinking

No

People feel safe collecting water

No



% collapsed or in danger of shelters*

0-10%

Average occupants

1-4

Market access (NFIs)

No



Conditions of most latrines

Unknown

Not reported

Evidence of open defecation

Yes

Hygiene promotion campaign

No



Access to food

Yes offsite

Frequency of food assistance

Once a month

Market access (food)

No



Separate male / female latrines

Unknown

Not reported

Toilets / bathrooms lock from inside

Unknown

Not reported

Lighting around all toilets / bathrooms

Unknown

Not reported



Access to health facility

No

Distance from health facility

Unknown

Not reported

Exclusion from health services

Unknown

Not reported



Security provided at location

Yes

Conflict-related incidents

Unknown

Not reported

Areas avoided by women / girls

No



Access to primary education

No

Distance to nearest education facility

Unknown

Not reported

% children attending primary education

Unknown

IDPs

Not reported

*The share of collapsed and in danger of collapse shelters in the figure above refers to IDP/returnee shelters only.

WASH

Connections to functioning pipelines: No

Main water purification method: Boiling

Main water source for cooking / washing: Hand Pumps
Main water source for drinking: Hand Pumps

No. functioning boreholes: 1 Non-functioning: 0

Complaints about drinking water quality: Ye

Main problem with water: Insufficient amount

Type of toilet: Open defecation No. garbage disposal points:

Main garbage disposal method: No waste disposal Is solid waste a problem? No

Shelter / NFIs

Main shelter type: Tukul

Shelter materials available in nature: Poles, Bamboo, Rope, Grass Shelter mat. available from local market: Poles, Bamboo, Rope, Grass

Three most needed NFIs:

Emergency shelter kits, Kitchen sets, Mosquito nets

Food

Groups struggling most with food access:

Main source of food: Food assistance

Reason for lack of market access: Distance

Warrap, Gogrial West, Riau [GPS 8.862991, 28.206777]



Nyaath



100%

Location SSID: ssid SS0802 0058

Postcode: SS080209 IDPs (not prev. abroad) 0%

Accessibility: Accessible by other means of transport IDPs (prev. abroad) 0%

Community Leader: Yes

Registration: Yes, paper-based

Who is being registered: Returnees only

Returnees (abroad)

0%

No. IDPs: 0 Households: 0

Reason for displacement: NA

Origin of largest IDP group:

NA, NA

Origin of 2nd largest IDP group:

NA, NA

Mobility (IDPs)

Date of arrival of first IDP group: NA Date of arrival of last IDP group: NA

Have the IDPs been displaced previously?

Three main reasons preventing the majority of IDPs from returning:

Lack of food, House damaged/destroyed

Mobility (returnees)

Date of return of first returnee group: 2014-05-15 Date of return of last returnee group: 2018-03-14

Returnees (internal)

Are there people displaced from this village / neighbourhood who have not returned yet?

Yes

Special needs

No. pregnant women: 0 No. breastfeeding mothers: 0

Total number of individuals with special needs:

Special needs include pregnant and breastfeeding women, separated, orphaned and unaccompanied children, persons with mental or physical disabilities, persons with chronic diseases or serious medical conditions and old people without caregivers.

Protection

Main security provider in the village / neighbourhood: Local Authorities

Health

Most common concern: Malaria Main provider: NA

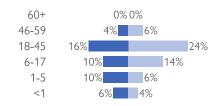
Education

Type of facility: NA

Availability of learning supplies: NA Availability of teachers: NA

No. returnees: 50 Households: 10

Reason for displacement: Conflict







Nyaath (ssid_SS0802_0058) Warrap, Gogrial West



Distance from main water source

>20 min walking

Water fit for human drinking

No

People feel safe collecting water

No



% collapsed or in danger of shelters*

0-10%

Average occupants

5-6

Market access (NFIs)

No



Conditions of most latrines

Unknown Not reported

Evidence of open defecation

Yes

Hygiene promotion campaign

Yes



Access to food

Yes offsite

Frequency of food assistance

Once a month

Market access (food)

No



Separate male / female latrines

Unknown

Not reported
Toilets / bathrooms lock from inside

Unknown

Not reported

Lighting around all toilets / bathrooms

Unknown

Not reported



Access to health facility

No

Distance from health facility

Unknown

Not reported

Exclusion from health services

Unknown

Not reported



Security provided at location

Yes

Conflict-related incidents

Unknown

Not reported

Areas avoided by women / girls

No



Access to primary education

No

Distance to nearest education facility

Unknown

Not reported

% children attending primary education

Unknown

Not reported

*The share of collapsed and in danger of collapse shelters in the figure above refers to IDP/returnee shelters only.

WASH

Connections to functioning pipelines: No

Main water purification method: Filtering

Main water source for cooking / washing: Hand Pumps
Main water source for drinking: Hand Pumps

No. functioning boreholes: 1 Non-functioning: 0

Complaints about drinking water quality: Yes

Main problem with water: Insufficient amount

Type of toilet: Open defecation No. garbage disposal points:

Main garbage disposal method: No waste disposal Is solid waste a problem? No

Shelter / NFIs

Main shelter type: Tukul

Shelter materials available in nature:

ure: Poles, Bamboo, Rope, Grass

Shelter mat. available from local market:

Poles, Bamboo, Rope, Grass

Three most needed NFIs:

Emergency shelter kits, Kitchen sets, Hygiene kits

Food

Groups struggling most with food access:

Returnees

Main source of food: Food assistance

Reason for lack of market access: Distance

Warrap, Gogrial West, Riau [GPS 8.762188, 28.203052]



Panliet



Location SSID: ssid_SS0802_0010

Postcode: SS080209

Accessibility: Accessible by car

Community Leader: Yes

Registration: Yes, paper-based

Who is being registered: IDPs only

IDPs (not prev. abroad)

IDPs (prev. abroad)

Returnees (internal)

0%

0%

Returnees (abroad)

No. IDPs: 301 Households: 50

Reason for displacement: Conflict

Origin of largest IDP group:

Unity, Mayom

Origin of 2nd largest IDP group:

NA, NA



No. returnees: 0

Households: 0

Reason for displacement: NA

Mobility (IDPs)

Date of arrival of first IDP group: 2016-01-01 Date of arrival of last IDP group: 2017-01-01

Have the IDPs been displaced previously?

Yes

Three main reasons preventing the majority of IDPs from returning:

Lack of food, House damaged/destroyed, Lack of safety

Mobility (returnees)

Date of return of first returnee group: NA Date of return of last returnee group: NA

Are there people displaced from this village / neighbourhood who have not returned yet?

Special needs

No. pregnant women: 7 No. breastfeeding mothers: 12

Total number of individuals with special needs: 21

Special needs include pregnant and breastfeeding women, separated, orphaned and unaccompanied children, persons with mental or physical disabilities, persons with chronic diseases or serious medical conditions and old people without caregivers.

Protection

Main security provider in the village / neighbourhood: Police militia

Health

Most common concern: Malaria Main provider: Government

Education

Type of facility: Formal Primary Education

Availability of learning supplies: Yes Availability of teachers: Yes



Panliet (ssid_SS0802_0010) Warrap, Gogrial West



Distance from main water source

<20 min walking

Water fit for human drinking

Yes

People feel safe collecting water

No



% collapsed or in danger of shelters*

Unknown Not reported

Average occupants

Unknown Not reported

Market access (NFIs)

Yes



Conditions of most latrines

Unknown

Not reportedEvidence of open defecation

Yes

Hygiene promotion campaign

No



Access to food

Yes offsite

Frequency of food assistance

Once a month

Market access (food)

Yes



Separate male / female latrines

Unknown

Not reported
Toilets / bathrooms lock from inside

Unknown

Not reported

Lighting around all toilets / bathrooms

Unknown

Not reported



Access to health facility

Yes

Distance from health facility

Off-site (<3 km)

Exclusion from health services

Host Community



Security provided at location

Yes

Conflict-related incidents

Unknown

Not reported

Areas avoided by women / girls

No



Access to primary education

Yes

Distance to nearest education facility

6-10 km

% children attending primary education

51-75%

*The share of collapsed and in danger of collapse shelters in the figure above refers to IDP/returnee shelters only.

WASH

Connections to functioning pipelines: No

Main water purification method: Filtering

Main water source for cooking / washing: Hand Pumps
Main water source for drinking: Hand Pumps

No. functioning boreholes: 3 Non-functioning: 2

Complaints about drinking water quality: Ye

Main problem with water: Long queue

Type of toilet: Open defecation No. garbage disposal points:

Main garbage disposal method: No waste disposal Is solid waste a problem? No

Shelter / NFIs

Main shelter type: Tukul

Shelter materials available in nature: Poles, Bamboo, Rope, Grass Shelter mat. available from local market: Poles, Bamboo, Rope, Grass

Three most needed NFIs:

Emergency shelter kits, Kitchen sets, Hygiene kits

Food

Groups struggling most with food access:

Main source of food: Food assistance
Reason for lack of market access: NA



Panyang



0%

0%

100%

Location SSID: ssid_SS0802_0057

Postcode: SS080209

Accessibility: Accessible by other means of transport IDPs (prev. abroad) 0%

Community Leader: Yes

Returnees (internal)
Registration: Yes, paper-based

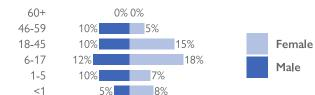
Who is being registered: IDPs only

No. IDPs: 100 Households: 20

Reason for displacement: Conflict

Origin of largest IDP group: Warrap, Gogrial West Origin of 2nd largest IDP group:

NA. NA



No. returnees: 0 Households: 0

Reason for displacement: NA

Mobility (IDPs)

Date of arrival of first IDP group: 2016-01-01 Date of arrival of last IDP group: 2017-02-06

IDPs (not prev. abroad)

Returnees (abroad)

Have the IDPs been displaced previously?

Three main reasons preventing the majority of IDPs from returning:

Lack of food, House damaged/destroyed, Lack of safety

Mobility (returnees)

Date of return of first returnee group: NA Date of return of last returnee group: NA

Are there people displaced from this village / neighbourhood who have not returned yet?

No

Special needs

No. pregnant women: 8 No. breastfeeding mothers: 4

Total number of individuals with special needs: 12

Special needs include pregnant and breastfeeding women, separated, orphaned and unaccompanied children, persons with mental or physical disabilities, persons with chronic diseases or serious medical conditions and old people without caregivers.

Protection

Main security provider in the village / neighbourhood: Local Authorities

Health

Most common concern: Malaria Main provider: NA

Education

Type of facility: NA

Availability of learning supplies: NA Availability of teachers: NA



Panyang (ssid_SS0802_0057) Warrap, Gogrial West



Distance from main water source

>20 min walking

Water fit for human drinking

No

People feel safe collecting water

Yes



% collapsed or in danger of shelters*

50-75%

Average occupants

5-6

Market access (NFIs)

No



Conditions of most latrines

Unknown

Not reported

Evidence of open defecation

Yes

Hygiene promotion campaign

No



Access to food

Yes offsite

Frequency of food assistance

Unknown

Not reported

Market access (food)

No



Separate male / female latrines

Unknown

Not reported

Toilets / bathrooms lock from inside

Unknown

Not reported

Lighting around all toilets / bathrooms

Unknown

Not reported



Access to health facility

No

Distance from health facility

Unknown

Not reported

Exclusion from health services

Unknown

Not reported



Security provided at location

Yes

Conflict-related incidents

Unknown

Not reported

Areas avoided by women / girls

No



Access to primary education

No

Distance to nearest education facility

Unknown

Not reported

% children attending primary education

Unknown

Not reported

*The share of collapsed and in danger of collapse shelters in the figure above refers to IDP/returnee shelters only.

WASH

Connections to functioning pipelines: No

Main water purification method: Filtering

Main water source for cooking / washing: Hand Pumps
Main water source for drinking: Hand Pumps

No. functioning boreholes: 1 Non-functioning: 3

Complaints about drinking water quality: Ye

Main problem with water: Insufficient amount

Type of toilet: Open defecation No. garbage disposal points:

Main garbage disposal method: No waste disposal Is solid waste a problem? No

Shelter / NFIs

Main shelter type: Tukul

Shelter materials available in nature: Poles, Bamboo, Rope, Grass

Shelter mat. available from local market:

Poles, Bamboo, Rope, Grass

Three most needed NFIs:

Emergency shelter kits, Kitchen sets, Mosquito nets

Food

Groups struggling most with food access:

IDPs, Host community

Main source of food: Host Co

Host Community Donation

Reason for lack of market access: Distance