

# WEEKLY DISPLACEMENT SNAPSHOT (09)



7 Nov 2023 | Displacement Data Reporting Date: 7 November 2023 | Mixed Cross-Border Movement Reporting Date: 05 November 2023



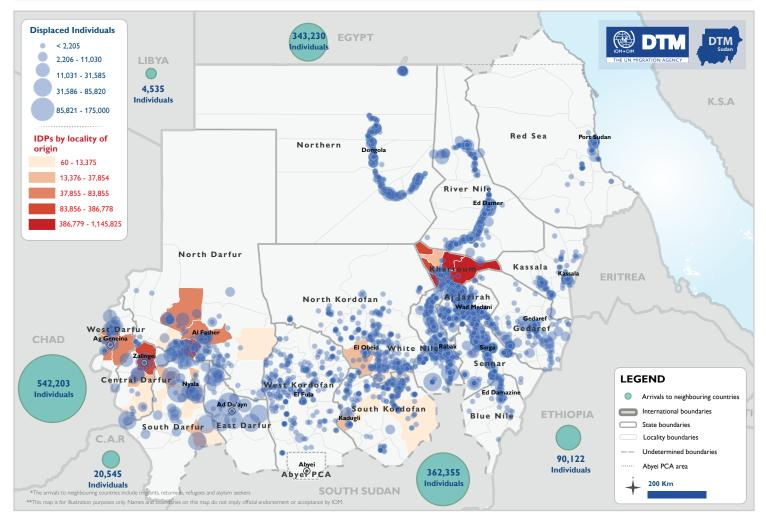
#### Overview

From 15 April 2023, armed clashes erupted between the Sudanese Armed Forces (SAF) and the Rapid Support Forces (RSF). As a result of the military clashes, DTM Sudan estimates that 4,889,616 Individuals (973,444 Households) have been recently internally displaced. The IDP caseload has been observed in 5,191 locations across all of Sudan's 18 states.\*

The highest proportions of IDPs have been observed in South Darfur (12.00%), River Nile (11.90%), East Darfur (11.01%), White Nile (8.56%), Aj Jazirah (8.32%), Northern (7.46%), and North Darfur (7.14%). Field teams report that the IDPs observed were originally displaced from eight states. The majority (3,327,351 IDPs, 68.05%) have been reportedly displaced from Khartoum state; followed by South Darfur (15.47%), North Darfur (7.54%), Central Darfur (3.86%), West Darfur (3.82%), South Kordofan (0.67%), North Kordofan (0.48%), and Aj Jazirah (0.01%).

DTM Sudan also estimates that approximately 2.48% of the IDP caseload are non-Sudanese nationals.  $\sp{\ast}^*$ 

In addition to the internal displacement, the conflict in Sudan has caused the Mixed Cross-Border Movements of 1,362,990 individuals into neighbouring countries namely Egypt, Libya, Chad, Central African Republic, South Sudan and Ethiopia. 65% of arrivals tracked in those countries were Sudanese nationals and 35% estimated foreign nationals and returnees. The majority of arrivals were reported in Chad (39.8%), South Sudan (26.6%), and Egypt (25.2%). This product provides a brief snapshot of ongoing displacement across Sudan post-15 April 2023. For more granular information on the humanitarian and displacement context, please see DTM's Monthly Displacement Overview 02.

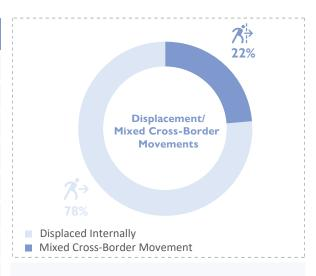


Map 1: Displacement across Sudan and into neighbouring countries since 15 April 2023.

<sup>\*</sup>The data from many locations has been gathered with the co-ordination of the Humanitarian Aid Commission.

<sup>\*\*</sup>Field teams collect information on the displacement of foreign nationals in Sudan regardless of whether those individuals have sought international protection or not. Due to the opposing operational limitations. DTM is currently unable to distinguish between those who have sought asylum and are registered as refusee and those who are not

States of Displacement	<b>Monthly02</b> 2-Nov-2023	<b>Snapshot09</b> 7-Nov-2023	Difference	% Total IDPs	Number of locations
Aj Jazirah	404,661	406,936	2,275 ↑	8.32%	1,216
Blue Nile	54,005	54,801	796 <b>↑</b>	1.12%	93
Central Darfur	300,065	296,565	3,500 ↓	6.07%	19
East Darfur	536,680	538,130	1,450 ↑	11.01%	20
Gedaref	270,496	273,021	2,525 ↑	5.58%	230
Kassala	110,170	112,302	2,132 ↑	2.30%	148
Khartoum	64,030	62,785	1,245 ↓	1.28%	59
North Darfur	340,838	349,208	8,370 <b>↑</b>	7.14%	92
North Kordofan	100,686	109,369	8,683 ↑	2.24%	394
Northern	362,516	364,541	2,025 ↑	7.46%	261
Red Sea	124,470	124,910	440 <b>↑</b>	2.55%	114
River Nile	577,568	581,958	4,390 ↑	11.90%	635
Sennar	325,836	334,934	9,098 ↑	6.85%	224
South Darfur	599,538	586,518	13,020 ↓	12.00%	39
South Kordofan	97,336	96,819	517 ↓	1.98%	337
West Darfur	112,650	118,575	5,925 <b>↑</b>	2.43%	31
West Kordofan	58,421	59,227	806 ↑	1.21%	406
White Nile	416,328	419,017	2,689 ↑	8.56%	873
Total	4,856,294	4,889,616	33,322	100.00%	5,191



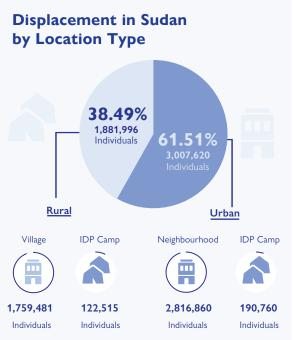
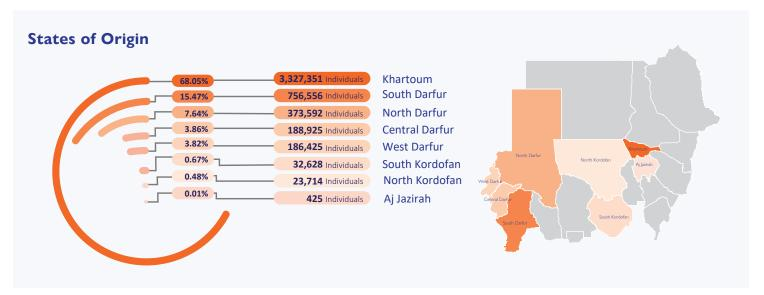


Table 1: Overview of displacement by state



Disclaimer: DTM Sudan is a suite of methodological tools which aims to track and monitor displacement. DTM collects primary data, with a focus on providing best estimates for support of the wider humanitarian community. DTM Sudan notes that military clashes remain continuous in many areas across Sudan. As such, DTM is currently collecting data through a dual combination of face-to-face and remote interviews with key informants across its network. Data on flows into neighbouring countries is based on available information from DTM flow monitoring networks and secondary sources. Figures should be treated as preliminary findings only and are subject to change via future verification exercises.

# **Shelter Categories (by households)**

	(0) 1100	,				
States	Camps	∯∱ Host Communities	Rented Accommodations	Improvised / Critical Shelters	Schools or Other Public Buildings	Open Area Informal Settlements
<b>Aj Jazirah</b> 78,835	-	61.37% 48,376	5.93% 4,678	0.08% 65	30.31% 23,895	2.31% 1,821
Blue Nile 10,948	-	64.07% 7,014	35.93% 3,934	-	-	-
Central Darfur 59,313	14.00% 8,306	34.82% 20,650	-	-	9.27% 5,500	41.91% 24,857
East Darfur 107,606	0.41% 444	91.77% 98,748	2.25% 2,426	-	4.12% 4,428	1.45% 1,560
Gedaref 54,371	2.68% 1,457	70.97% 38,588	21.65% 11,772	-	4.69% 2,551	0.01%
Kassala 22,467	-	75.18% 16,890	21.65% 4,863	-	1.91% 430	1.26% 284
Khartoum 12,547	-	66.73% 8,373	30.16% 3,784	-	3.11% 390	-
North Darfur 69,811	20.13% 14,052	44.15% 30,820	-	0.06% 44	7.74% 5,405	27.92% 19,490
North Kordofan 21,438	-	94.05% 20,163	0.45% 96	0.63% 136	4.54% 973	0.33% 70
Northern 73,363	-	82.42% 60,465	6.23% 4,569	-	11.35% 8,329	-
<b>Red Sea</b> 24,903	-	50.18% 12,498	30.90% 7,694	-	15.28% 3,804	3.64% 907
River Nile 116,251	-	76.82% 89,318	17.86% 20,758	0.22% 255	3.77% 4,379	1.33% 1,541
<b>Sennar</b> 66,825	-	77.21% 51,599	19.78% 13,218	-	2.10% 1,401	0.91% 607
South Darfur 117,302	18.43% 21,614	40.14% 47,088	-	1.88% 2,210	12.74% 14,942	26.81% 31,448
South Kordofan 18,932	-	93.83% 17,762	0.27% 52	-	5.69% 1,078	0.21% 40
West Darfur 23,715	-	34.41% 8,161	-	6.05% 1,434	42.46% 10,069	17.08% 4,051
West Kordofan 11,525	-	97.02% 11,181	1.08% 125	-	0.88% 101	1.02% 118
White Nile 83,292	20.15% 16,782	59.74% 49,761	8.98% 7,481	-	10.32% 8,592	0.81% 676
GRAND TOTAL	6.44% 62,655	65.48% 637,455	8.78% 85,450	0.43% 4,144	9.89% 96,267	8.98% 87,473

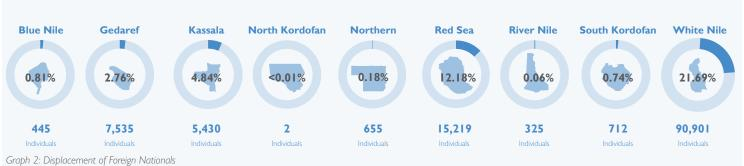
Total Households: 973,444

## Displacement of Foreign Nationals within Sudan



From the total reported IDP caseload, field teams indicate that 121,224 individuals are foreign nationals (approximately 2.48% of total IDPs across Sudan). These individuals are located across Blue Nile, Gedaref, Kassala, North Kordofan, South Kordofan, Northern, Red Sea, River Nile, and White Nile states. DTM estimates that the IDP caseload in the remaining states are all Sudanese nationals. The majority of foreign nationals (90,901 IDPs) are

located in White Nile state – where they constitute 21.69% of the IDP caseload in that state. In comparison, foreign nationals constitute smaller proportions of the observed caseload in Red Sea (12.18%), Kassala (4.84%), Gedaref (2.76%), Blue Nile (0.81%), South Kordofan (0.74%), Northern (0.18%), River Nile (0.06%), and North Kordofan (<0.01%).



Note: This percentage indicates the proportion of foreign nationals among the IDP caseload observed across all 18 states

#### Mixed Cross-Border Movement



1,362,990

Mixed Cross-Border Movement

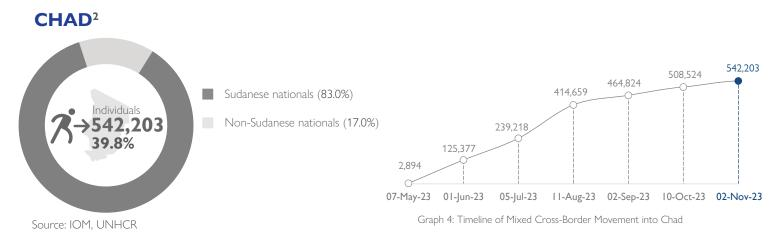
Since the onset of the conflict on April 15, 2023, DTM has noted substantial mixed cross-border movements involving both Sudanese and foreign nationals (including returnees). Field teams report that such these movements have proved challenging for communities to undertake. Security concerns, such as the both the direct implication of military clashes or following the breakdown in law and order in many areas, as well as steep fuel and transportation costs, and environmental events (for example flooding during the 2023 Rainy Season) have all impacted options for travel domestically and into neighbouring countries.

### **CENTRAL AFRICAN REPUBLIC**



Source: IOM, UNHCR, National Commission for Refugees (CNR)

Graph 3: Timeline of Mixed Cross-Border Movement into Central African Republic



- This percentage indicates the proportion of foreign nationals observed across all 18 states.
- Inis percentage indicates the proportion of foreign nationals observed across all 18 states.
   For more information on Mixed-Cross Border Movement to Chad, please visit <u>DTM Chad website</u>.

DTM SERVICES & CONTACTS
For further information, please contact IOM Sudan

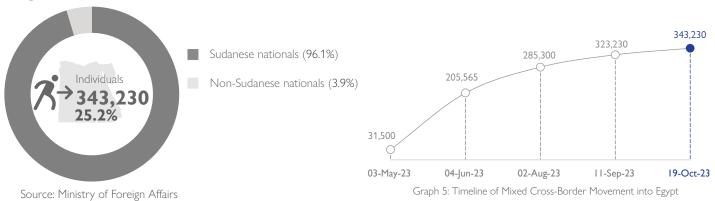
C Tel.: +249 157 554 600/1/2

E-mail: dtmsudan@iom.int

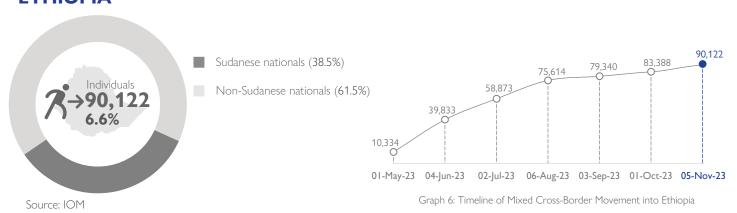
Website: http://sudan.iom.int

https://dtm.iom.int/sudan

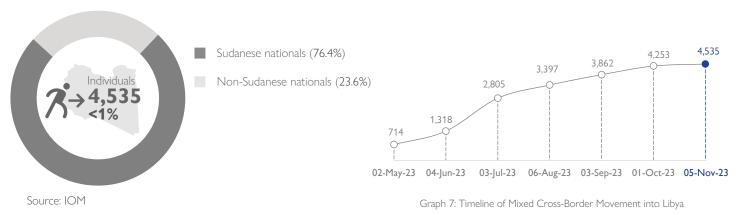
#### **EGYPT**



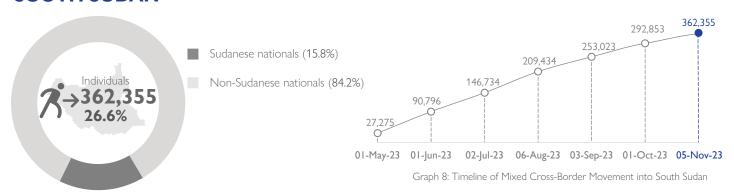
## ETHIOPIA<sup>1</sup>



#### **LIBYA**



## **SOUTH SUDAN<sup>2</sup>**



Source: IOM, UNHCR

<sup>1.</sup> For more information on Mixed-Cross Border Movement to Ethiopia, please visit Population Movement from Sudan to the East and Horn of Africa Dashbord.

2. For more information on Mixed-Cross Border Movement to South Sudan, please visit Population Movement from Sudan to South Sudan Dashboard.

