Facilities Types and Coverage Torit County, Eastern Equatoria State March, 2020 Loronyo Lafon Lafon Bur Autak Juba Loudo Mura-Hatika Hutala Isalore Isalore Tirrangora Loulang O Lofiriha Lowoi South Tirrangora Kudo Himodonge Motti Nyibira Ifwotu Imurok Magwi Central Imurok UGANDA **Imurok** Ifwotu 🢡 **Facilities** Coverage Boundaries Ikotos **Bomas Assessed** Admin 2 County Adminstrative Education Admin 3 Payam Bomas not assessed Keberek Healthcare Himodonge Admin 4 Boma Otose Roads Water Point Imakoru 📍 Religious Waterways Marshland Lowoi South Market Admin 0 Country Waterbodies Transport Chuful Admin 1 State Imilai Bomas assessed Magwi









Assessed

Not assessed

lfwotu Hafai

Education Facilities by Functionality Torit County, Eastern Equatoria State March, 2020 Loronyo Lafon Lafon Bur Autak Juba Loudo Mura-Hatika salore Loulang Lowoi South Hiyala Kudo 💡 Ibalany Torit Nyibira Tirrangora Fodo-Fodo Himodonge Imilai 🗪 Motti Hafai Nyibira Ifwotu Imurok Magwi Central Imurok **UGANDA Imurok** Ifwotu Coverage Boundaries **Education facilities** Ikotos **Bomas Assessed** Admin 2 County Functional Non-functional Admin 3 Payam Bomas not assessed Keberek Himodonge Education facilities Ifwotu`. Admin 4 Boma Otose Roads Waterways Marshland Imakoru 🢡 Lowoi South Admin 0 Country Waterbodies Chuful 75% Admin 1 State Functional Magwi Functional schools are defined as facilities where learning and teaching activities were taking place at the time of the assessment. Safe and secure learning environment is a key feature of functional Non-functional schools refer to facilities that were not operating lfwotu Hafai at the time of the assessment. In schools where the technical questionnaire was filled, insecurity was cited as the main reason Canada THE WORLD BANK Assessed Not assessed

School Curriculum Torit County, Eastern Equatoria State March, 2020 Loronyo Lafon Lafon Bur Autak **?** Hutala Juba Loudo Bur Bur Mura-Hatika /lura-Hatika Loudo Isalore Kudo Tirrangora ofiriha Lowoi South Hiyala Hiyala Nyibira Ibalany Torit Hileu Tirrangora Kudo Chuful Fodo-Fodo Himodonge Imilai 🗪 Motti Hafai Nyibira Lofiriha Ifwotu Imurok Magwi Central Imurok UGANDA **Imurok** Ifwotu Curriculum Coverage Boundaries Ikotos Admin 2 County New SSD Curriculum Bomas assessed Old SDN Curriculum Bomas not assessed Admin 3 Payam Keberek Himodonge Ifwotu`\ KEN Curriculum Otose Admin 4 Boma Roads UGA Curriculum Lowoi South Waterways Marshland Imakoru Other Curriculums Admin 0 Country Waterbodies School Curriculum Chuful Admin 1 State Imilai Bomas assessed vs not assessed ■ New SSD Curriculum Old SDN Curriculum Magwi UGA Curriculum 68% Ifoho Other Curriculums lfwotu Hafai

Assessed

Not assessed

Magwi

Canada THE WORLD BANK

ukaid

Healthcare Facilities by Functionality Torit County, Eastern Equatoria State March, 2020 Loronyo Lafon Lafon Bur Autak Juba Loudo Bur Mura-Hatika /lura-Hatika Q Loudo Kudo Torit Tirrangora ofiriha Lowoi South Nyibira Hileu . Ilangi Tirrangora forit Kudo Chuful Fodo-Fodo Himodonge lmilai 🔿 Motti Nyibira Lofiriha Ifwotu Imurok Magwi Central Imurok UGANDA **Imurok** Ifwotu 🢡 Coverage Boundaries Health facilities Ikotos **Bomas Assessed** Admin 2 County Functional 0 Non-functional Admin 3 Payam Bomas not assessed Keberek Himodonge Ifwotu` Healthcare facilities Admin 4 Boma Otose Roads Waterways Marshland Imakoru 🢡 Lowoi South Admin 0 Country Waterbodies Chuful Admin 1 State 85% Imilai Functional Non-functional Note: Magwi Functional health facilities are defined as facilities offering Ifoho health care services at the time of the assessment while non-functional facilities are facilities that were not operational at the time of the assessment. In facilities where technical questionnaire was filled, reasons for non-functionality were lfwotu Hafai attributed to insecurity and subsequent looting of materials Canada THE WORLD BANK as well as damage to the facilities. Not assessed Assessed Magwi

Improved Water Point Facilities Torit County, Eastern Equatoria State March, 2020 Loronyo Lafon Lafon Bur Autak Juba Hutala Loudo Mura-Hatika Loudo Isalore Isalore Kudo Torit Tirrangora Isalore ofiriha Lowoi South Ibalany Nyibira Hileu Tirrangora Torit Kudo Chuful Himodonge İmilai 💍 Motti Hafai Nyibira Ifwotu Imurok Magwi Lofiriha Central Imurok UGANDA Ifwotu 🢡 **Imurok** Coverage Boundaries Water point facilities Ikotos Functional **Bomas Assessed** Admin 2 County Non-functional 9 Admin 3 Payam Bomas not assessed Keberek Himodonge lfwotu` Water points Admin 4 Boma Otose Roads Imakoru • Marshland Waterways Lowoi South Admin 0 Country Waterbodies 55% Chuful Admin 1 State Imilai Bomas assessed vs not assessed ■ Functional ■ Non-functional Functional water points refer to sources of drinking Magwi and non-drinking water that were in use at the time of the assessment while non-functional water points refer to water sources that were not in use for drinking lfwotu Hafai and non-drinking purposes at the time of data collection.









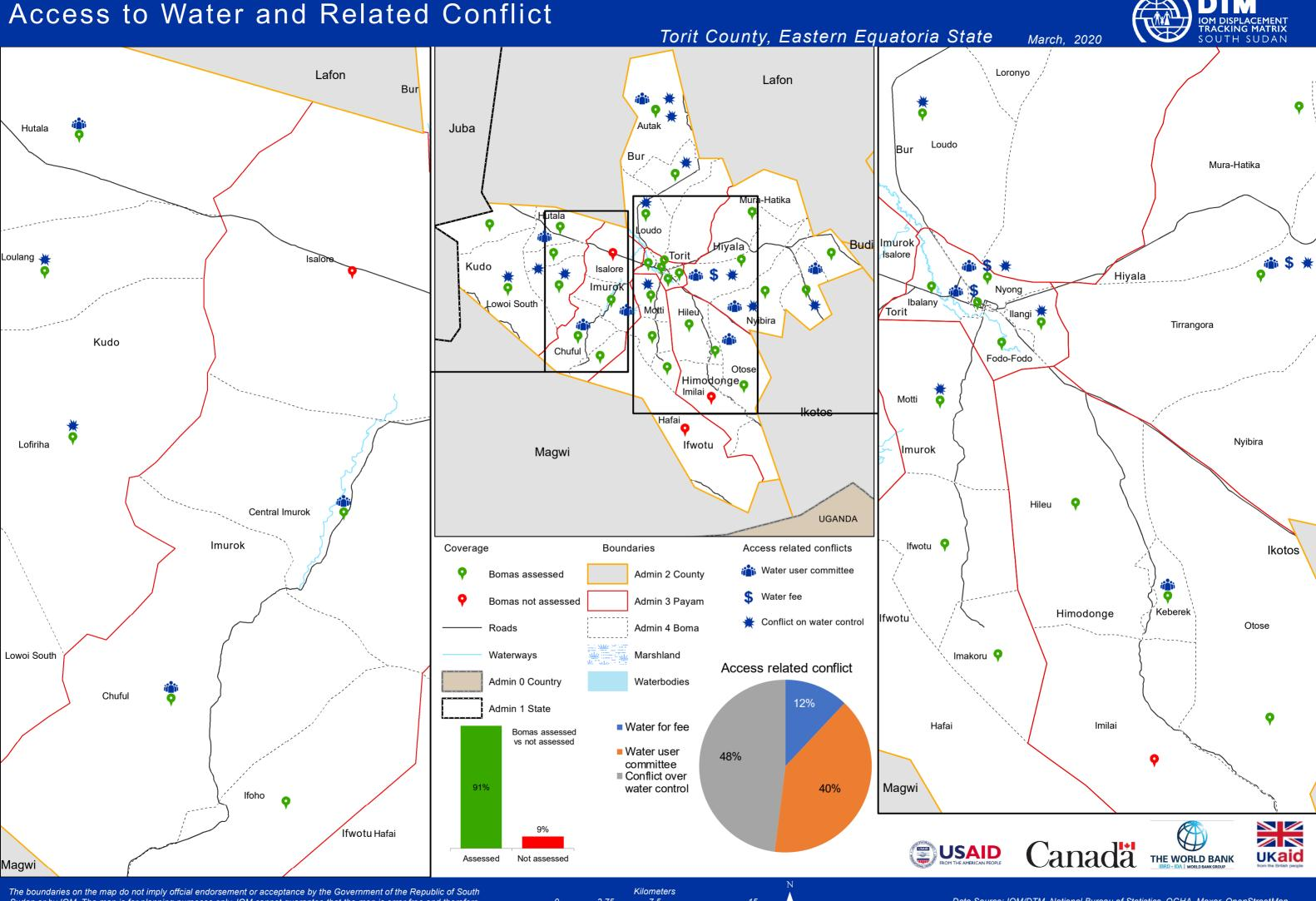
Assessed

Not assessed

Magwi

reason for non-functionality.

Damage to water sources was identified as the main



Access to Water Sources Torit County, Eastern Equatoria State March, 2020 Loronyo Lafon Lafon Bur Autak Juba Loudo Bur Mura-Hatika 9 Loulang Isalore Hiyala Torit Ibalany Lowoi South Tirrangora Kudo Chuful Himodonge Fodo-Fodo Imilai Motti Nyibira Ifwotu Imurok Magwi Central Imurok UGANDA **Imurok** Ifwotu Coverage Boundaries Water sources Ikotos Unsafe **Bomas Assessed** Admin 2 County Тар Tank Admin 3 Payam Bomas not assessed Keberek Himodonge Hafir Ifwotu` Roads Admin 4 Boma Otose Borehole Waterways Marshland Lowoi South Imakoru Admin 0 Country Waterbodies Stream Chuful Admin 1 State Imilai Bomas assessed vs not assessed Safe water sources refer to sources used for drinking water Magwi and food preparation in the assessed bomas while unsafe Ifoho water sources are sources of water that are not suitable for human consumption and are used for non-drinking purposes.



Magwi

lfwotu Hafai

Not assessed

Assessed

Canada THE WORLD BANK

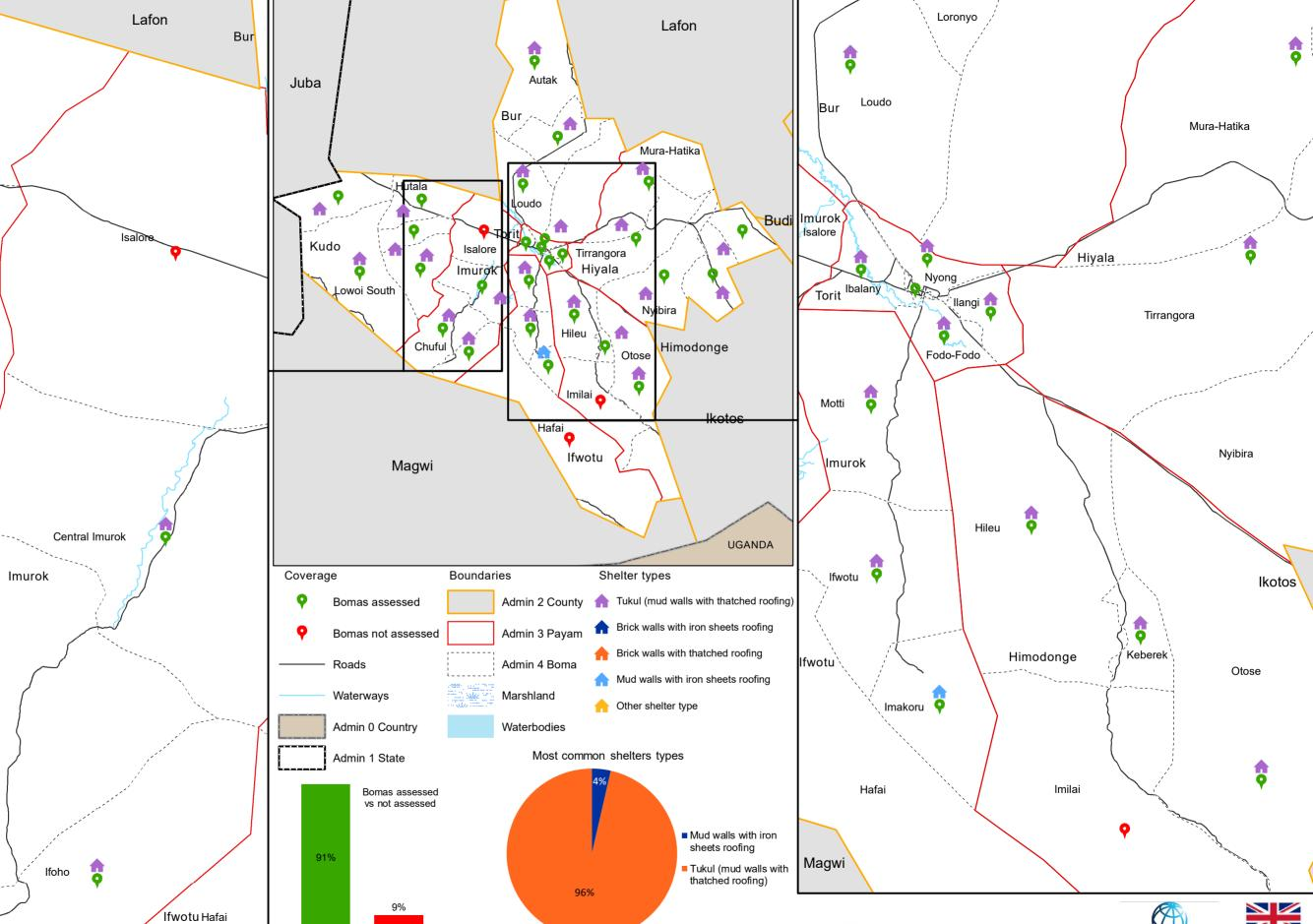
ukaid

USAID FROM THE AMERICAN PEOPLE

River Stream

Most Common Forms of Sanitation Practices Torit County, Eastern Equatoria State March, 2020 Loronyo Lafon Lafon Bur Autak Juba Loudo Bur Mura-Hatika (Ĺorony**♀**) Mura-Hatika Isalore Kudo Tirrangora Torit Ibalany Lowoi South `llangi 🛖 Tirrangora Hileu Kudo Chuful Fodo-Fodo _{lmilai} Himodong Motti Lofiriha Ifwotu Imurok Magwi Central Imurok UGANDA **Imurok** Coverage Boundaries Sanitation practices Ifwotu Ikotos Bomas assessed Admin 2 County Public latrines Admin 3 Payam Bomas not assessed 9 Household latrines Keberek Himodonge Ifwotu`. Admin 4 Boma Roads Open air/bush Otose Waterways Marshland Lowoi South Imakoru Admin 0 Country Waterbodies Chuful Sanitation practices Admin 1 State Imilai Bomas assessed vs not assessed Household latrines ■ Public latrine Magwi lfoho ■ Open air/bush 81% lfwotu Hafai Canada THE WORLD BANK Assessed Not assessed Magwi The boundaries on the map do not imply offcial endorsement or acceptance by the Government of the Republic of South

Most Common Shelter Types Torit County, Eastern Equatoria State March, 2020 Loronyo Lafon Lafon Bur Autak Juba Hutala Loudo Bur Bur Mura-Hatika











Kudo

Chuful

Lofiriha

Lowoi South

Magwi

Assessed

Not assessed

Major Livelihood Practices Torit County, Eastern Equatoria State March, 2020 Loronyo Lafon Lafon Bur Autak Hutala Juba Loudo Bur Mura-Hatika Mura-Hatika Loudo Isalore Torit Tirrangora Hiyala Torit Ibalany Lowoi South Tirrangora Hileu 🙀 🔼 Kudo Himodonge Fodo-Fodo Imilai Motti Lofiriha Nyibira Ifwotu Imurok Magwi Central Imurok UGANDA **Imurok** Ifwotu Coverage Boundaries Livelihood groups Ikotos Bomas Assessed Admin 2 County <u>} }-</u> Bomas not assessed Daily Labourer Ifwotu Keberek Himodonge Admin 4 Boma Roads Otose Fishermen Marshland Waterways Imakoru 📍 Lowoi South Admin 0 Country Waterbodies Most common livelihood groups Chuful Admin 1 State Imilai Bomas assessed Ífoho Magwi lfwotu Hafai Canada THE WORLD BANK ukaid

Assessed

Not assessed

■ Farmers ■ Daily labourers

Top Three Livelihood Shocks Torit County, Eastern Equatoria State March, 2020 Loronyo Lafon Lafon Bur Autak \Hutala Juba Loudo Mura-Hatika Loronyo Mura-Hatika Hutala Kudo Budi Imurok Isalore Hiyala Torit Ibalany Lowoi South Tirrangora Kudo Fodo-Fodo _{lmilai}Limodong Motti Nyibira Lofiriha Ifwotu Imurok Magwi Central Imurok UGANDA Ifwotu 💡 **Imurok** Coverage Boundaries Livelihood shocks Ikotos Drought Admin 1 State Shocks reported Floods No shocks reported Admin 2 County Livestock disease Keberek Himodonge Ifwotu`. Bomas not assessed Admin 3 Payam Epidemic Otose Crop disease Admin 4 Boma Lowoi South Pests Waterways Marshland Conflict Waterbodies Admin 0 Country Chuful Main livelihood shocks Imilai Bomas assessed Livestock disease Flood ■ Drought Magwi 22% Crop disease ■ Human epidemic lfwotu Hafai 22% Other Assessed Not assessed

Kilometers





Land Ownerships and Land Allocations Torit County, Eastern Equatoria State March, 2020 Loronyo Lafon Lafon Bur Autak Juba Loudo Bur Bur Mura-Hatika (Lorony 🔑 Loudo Lowoi North Budi Imurok Isalore Loulang Kudo Tirrangora Hiyala Lowoi South Imur**ø**k Nyibir Torit ' llangio Tirrangora Kudo Fodo-Fodo Himodongeo Motti Lofiriha Nyibira Imurok Magwi Central Imurok UGANDA Boundaries **Imurok** Coverage Land ownerships Ifwotu Ikotos Yes, land allocation Admin 1 State Admin 2 County 484 No land allocation Keberek Himodonge Ancestral Ifwotu`. Admin 3 Payam Boma not assessed Otose Admin 4 Boma Roads Imakoru 🢡 Lowoi South Leased land Marshland Waterways Land ownership Chuful Admin 0 Country Waterbodies Imilai Bomas assessed vs not assessed Ancestral land Free communal land Magwi lfoho Individual ownership Informal land tenure lfwotu Hafai Canada THE WORLD BANK Assessed Not assessed ukaid Magwi **Kilometers** The boundaries on the map do not imply offcial endorsement or acceptance by the Government of the Republic of South

Challenges that Affect Farming Torit County, Eastern Equatoria State March, 2020 Loronyo Lafon Lafon Bur Autak Juba Loudo Mura-Hatika 9 Isalore Hiyala Lowoi South Torit Tirrangora Kudo Himodonge Fodo-Fodo Nyibira Lofiriha Ifwotu Imurok Magwi Central Imurok UGANDA **Imurok** Ifwotu 🢡 Ikotos Boundaries Farming challenges Coverage Crop disease Bomas assessed Admin 2 County Natural disaster Bomas not assessed Admin 3 Payam Keberek Himodonge Ifwotu` Admin 4 Boma Otose Market accessibility Waterways Marshland Imakoru 💎 Lowoi South Other crop damage Admin 0 Country Waterbodies Chuful Admin 1 State Main farming challenges Imilai Bomas assessed vs not assessed 24% Crop disease Magwi Natural Disaster Other crop damage 24% lfwotu Hafai Canada THE WORLD BANK Assessed Not assessed ukaid Magwi The boundaries on the map do not imply offcial endorsement or acceptance by the Government of the Republic of South

Access to Major Markets Torit County, Eastern Equatoria State March, 2020 Loronyo Lafon Lafon Bur Autak Hutala Juba Loudo Bur Bur Mura-Hatika /lura-Hatika Loudo liyala salore Loulang Kudo Isalore Tirrangora ofiriha Lowoi South Hiyala Torit Ibalany Nyibira Hileu llangi Imurok Tirrangora Kudo Chuful Fodo-Fodo Otose Himodonge lmilai 🔿 Motti Nyibira Lofiriha Ifwotu Imurok Magwi Central Imurok UGANDA Ifwotu 🢡 **Imurok** Coverage Boundaries Ikotos Admin 3 Payam Access to market Waterways Admin 0 Country No access to market Admin 4 Boma Keberek Himodonge Ifwotu`. Admin 1 State Bomas not assessed Marshland Otose Admin 2 County Waterbodies Roads lmakoru 🢡 Lowoi South Market access Chuful Bomas assessed vs not assessed Imilai 36% 64%



Magwi







■ Accessible ■ Not accessible

Assessed

Major markets are those with a variety of commodities

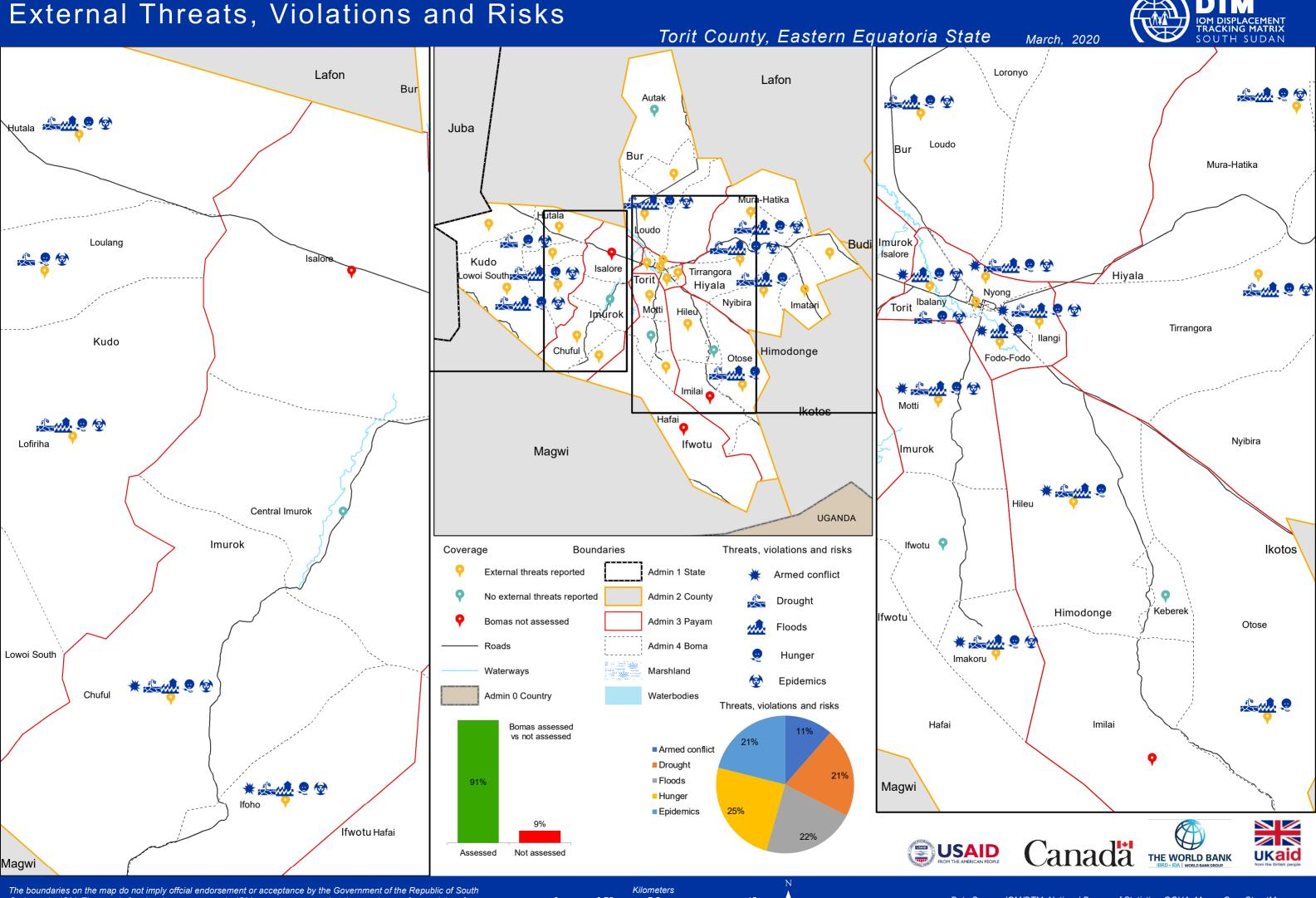
available for boma residents produce and/or needs.

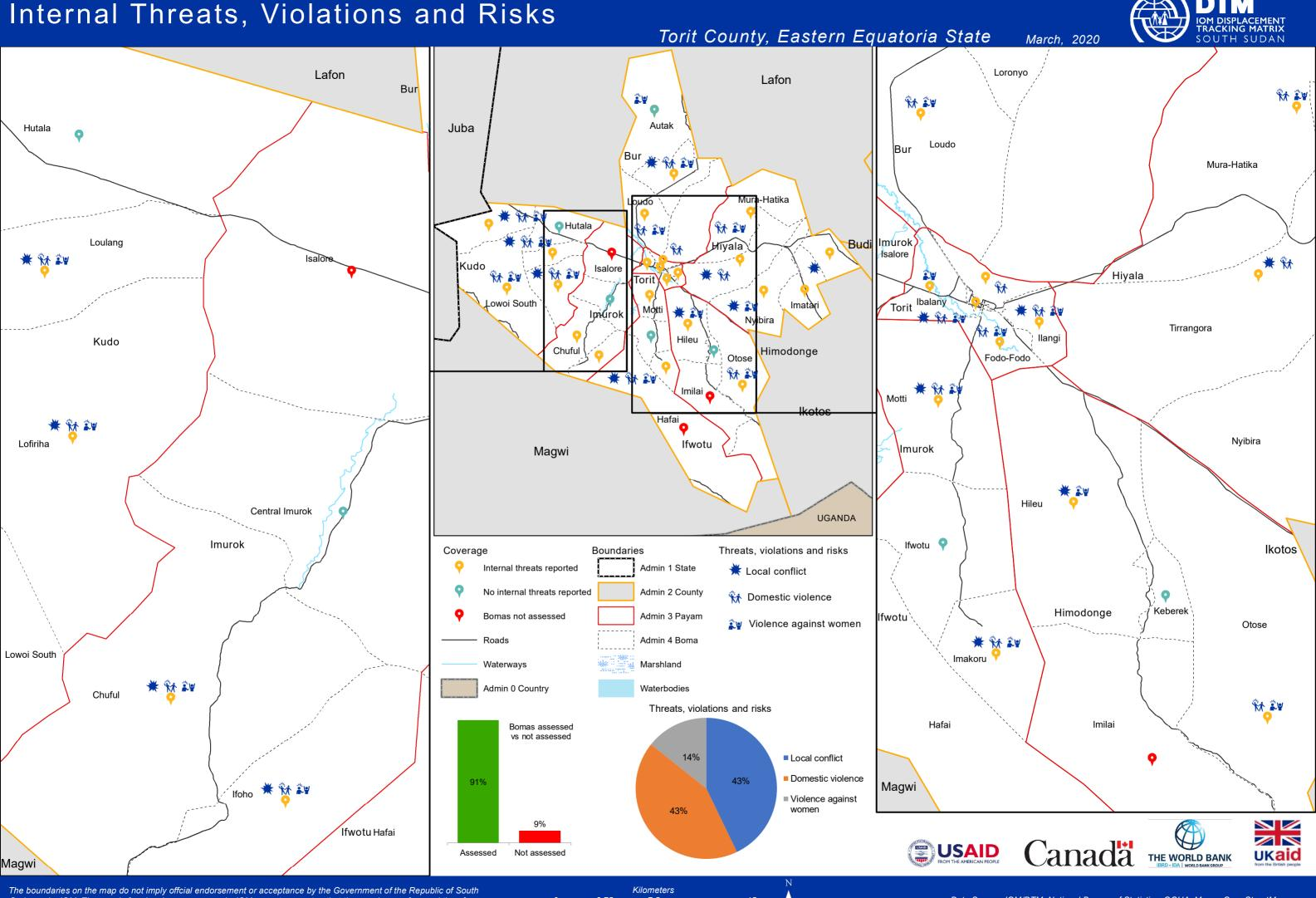
Not assessed

Magwi

lfoho

lfwotu Hafai





Presence of Mines and Demining Activities Torit County, Eastern Equatoria State March, 2020 Loronyo Lafon Lafon Bur Autak Juba Hutala Loudo Bur Bur Mura-Hatika /lura-Hatika Loudo liyala salore Loulang Kudo Torit Isalore ofiriha Lowoi South Hiyala Torit Ibalany Nyibira . Ilangi Tirrangora Kudo Chuful Fodo-Fodo Himodonge lmilai 🔿 Motti Nyibira Lofiriha Ifwotu Imurok Magwi Central Imurok UGANDA **Imurok** Ifwotu 💡 Boundaries Coverage, mines and demining Ikotos Admin 3 Payam 0 Roads Waterways Admin 4 Boma Mines and demining activities Keberek Himodonge lfwotu`. Otose Admin 0 Country Marshland Mines and no demining activities Boma not assessed lmakoru 💡 Lowoi South Admin 1 State Waterbodies Admin 2 County Mines and demining activities Chuful Imilai Bomas assessed vs not assessed ■ No mines Mines and demining activity 48% Magwi Mines and no Ifoho demining activity 33% lfwotu Hafai Canada THE WORLD BANK ukaid Assessed Not assessed Magwi The boundaries on the map do not imply offcial endorsement or acceptance by the Government of the Republic of South