

## **OVERVIEW**

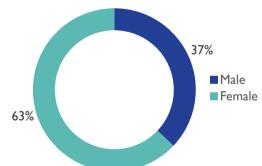
On 16 August armed bandits reportedly attacked Tudun Gyndu village in Bukkuyum ward and the villages Inligidi and Bazanjan in Adabka ward in Bukkuyum LGA of Zamfara state. These attacks affected 1,035 individuals and led to the displacement of 491 individuals from Tudun Gyndu village and 543 individuals from Inligidi and Bazanjan villages to Bukkuyum Town ,the main town in Bukkuyum LGA. In the attacks, one fatality was reported and 36 individuals were injured.

On 18 August, floods caused by heavy rainfall were reported in the Azem community of Mbatsen ward and the Dio community of Ikyurav/Mbatwer ward in Konshisha LGA of Benue state. The floods affected 42 individuals in the Azem community and 72 individuals in the Dio community. The affected population is currently displaced in neighbouring shelters within the same communities. No casualties were reported.

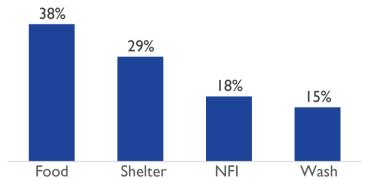
Following these event, rapid assessments were conducted by DTM (Displacement Tracking Matrix) field staff to inform the humanitarian community and government partners to enable targeted response. Flash reports utilise direct observation and a broad network of key informants to gather representative data and collect information on the number, profile and immediate needs of affected populations.

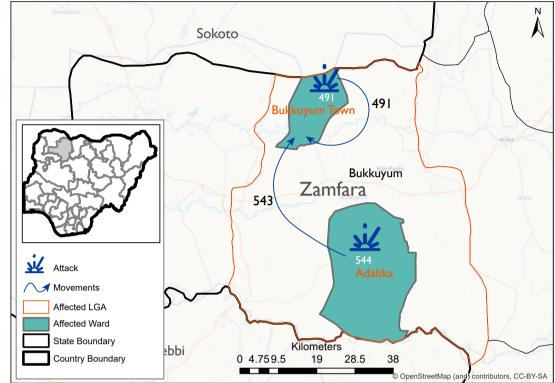
Nigeria's north-central and north-west zones are afflicted with a multi-dimensional crisis rooted in long-standing tensions between ethnic and religious groups and involves attacks by criminal groups and banditry/hirabah (such as kidnapping and grand larceny along major highways). During the past years, the crisis has accelerated because of the intensification of attacks and has resulted in widespread displacement across the region.





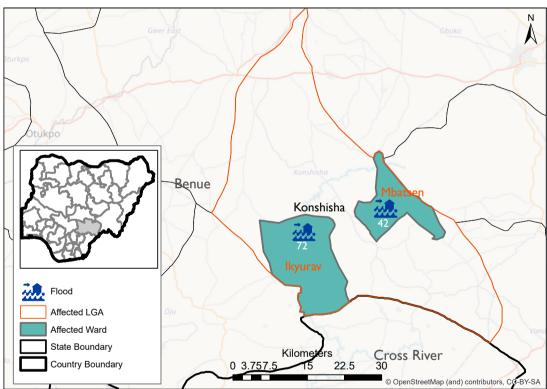
## **MOST NEEDED ASSISTANCE (FIG. 2)**





## **FLOODED LOCATIONS**

**ATTACKED LOCATIONS** 



The above maps are for illustration purposes only. The depiction and use of boundaries, geographic names and related data shown are not warranted to be error-free nor do imply a judgment on the legal status of any territory, or any endorsement or acceptance of such boundaries by IOM. The above figures stated on the maps refers to the total number of individuals affected, which includes the number of displaced persons and the fatalities recorded in the affected LGAs in the north-central and north-west region of Nigeria.

State	LGA	Cause of Incident	Number of Affected Households	Number of Affected Individuals	Casualties	Male	Female	Children	Number of damage shelters
Zamfara	Bukkuyum	Attacks	144	1,035	37	376	659	425	27
Benue	Konshisha	Floods	19	114	0	50	64	36	0
<b>Grand Total</b>			163	1,149	37	426	723	461	27

"When quoting, paraphrasing, or in any other way using the information mentioned in this report, the source needs to be stated appropriately as follows: "Source: Displacement Tracking Matrix (DTM) of the International Organization for Migration (IOM), Nigeria Mission, August 2022.""

