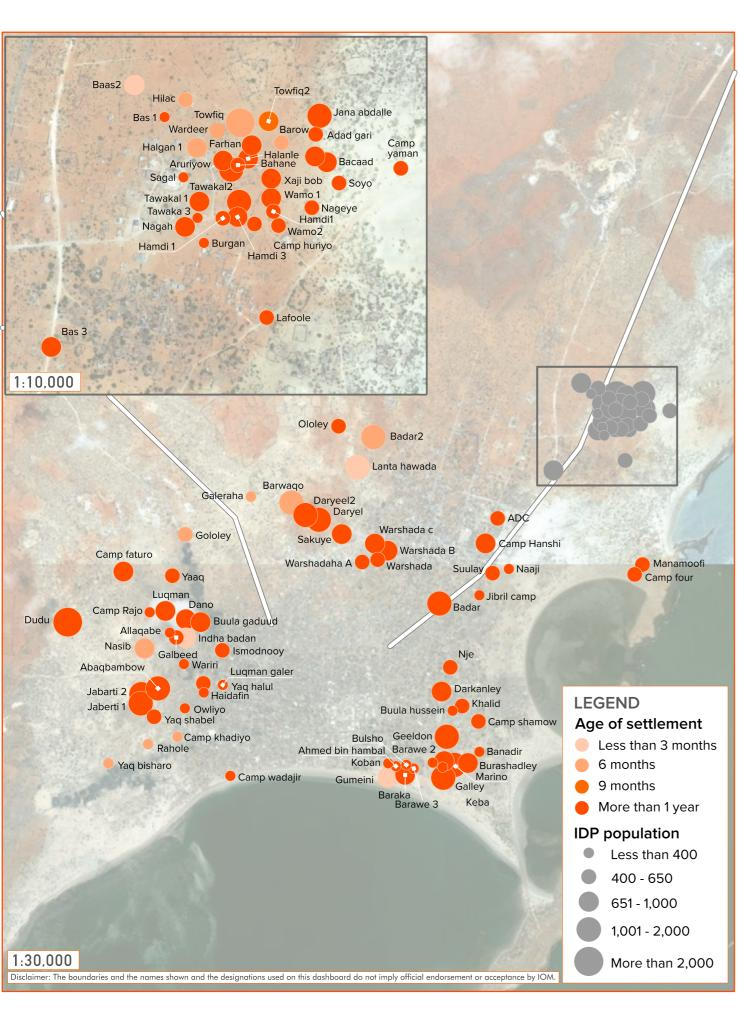
DISPLACEMENT SITUATION REPORT

JUNE 2017

KISMAYO TOWN - LOWER JUBA

SOMALIA



Kismayo, the second largest city in South-central Somalia has been devastated by civil conflict, floods, famine and the prolonged presence of armed groups. Kismayo is believed to have one of the largest IDP populations in the region, mostly coming from Lower and Middle Juba. Within Kismayo, IDPs sites are mostly in Farjano and Fanole areas. While all Key Informants (KIs) in Kismayo indicated having received humanitarian assistance at the site level, there is variation on the level of services available. Food, shelter, water and sanitation are the priority needs.

In order to better understand the geographic distribution of displacement sites and population estimates, DTM rolled out the Emergency Tracking Tool (ETT). Data collected through this tool will allow, partners to have the number of people currently residing in each displacement site in order to plan for service delivery. "Custom tables on service delivery are available upon request, and also available in the data-set".

76,900

Number of IDPs (rounded estimates)

AGE DISAGGREGATION OF IDPS

Children (0-5 years)	14,484
Children (6 - 18 Years)	21,671
Adults (18 - 59 Years)	34,404
Elders (60+ years)	5,018
Unaccompanied	1,359
children(below 18 years)	

PRIORITY NEEDS*

Food	26%
Shelter/NFIs	34%
WASH	30%
Medical services	10%

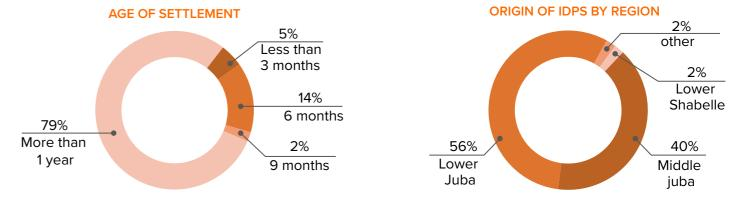
* % sites expressing this need

Data collection was conducted

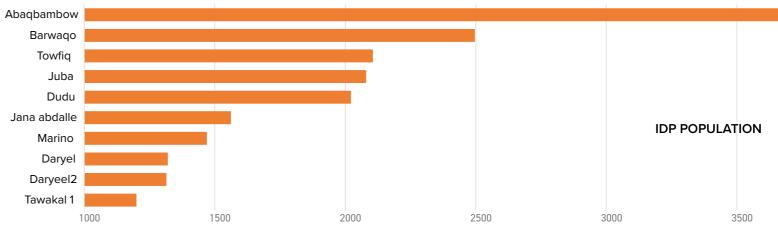
between 10 May and 3rd June 2017 through key informant interviews

TOP THREE CAUSES OF DISPLACEMENT

Drought	100%
Insecurity	81%
Diesease	60%
outbreak	



MOST POPULATED IDP SITES



FOR MORE INFORMATION



http://www.globaldtm.info/somalia Data-set is available here





