

### Event Tracking and Head Count Report Pibor UNMISS Adjacent Area (AA)

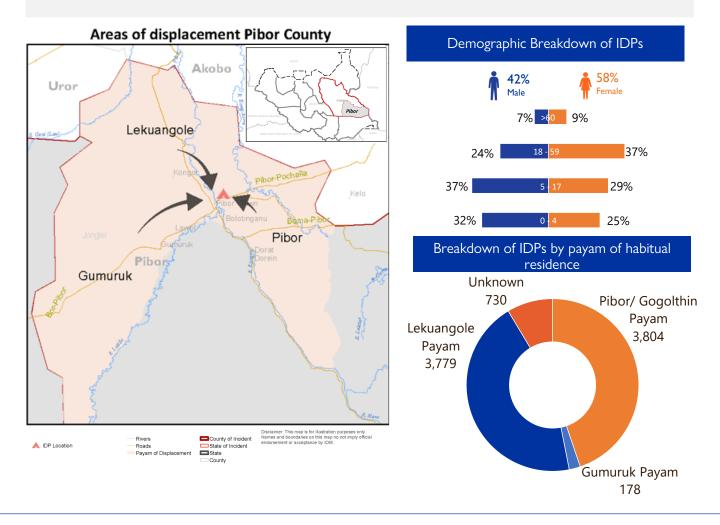
Publication date: 12 March 2020

### Pibor County, Jonglei

On 5 March 2020, IOM's Displacement Tracking Matrix (DTM) conducted a head count in the area adjacent to the UNMISS base in Pibor Town to get the most accurate estimate number of IDPs who were displaced to the site due to the ongoing communal clashes linked to cattle raiding between the Lou Nuer and Murle ethnic groups. The team counted a total of 8,491 IDPs / 1,522 households who fled to the site since 18 February 2020. Forty-four per cent of IDPs (3,804 ind. / 663 households) arrived from Pibor/Gogolthin Payam and the same proportion from Lekuangole Payam (3,779 ind. / 703 households). Another 178 IDPs (31 households) arrived from Gumuruk Payam and the remaining 730 IDPs (125 households) did not feel comfortable disclosing information about their area of habitual residence prior to displacement.

Food, shelter and non-food items were identified as the most urgent needs by the population staying on site.

DTM observed high mobility among the site residents who are leaving the site during the day to collect food (e.g. fishing on Pibor River) and shelter materials. IDPs from Pibor Town are also undertaking daily trips to check on their properties before deciding to return home with the rest of the household members. This group of IDPs expressed an intention to return as soon as security has improved / risk has reduced. Overall, IDPs from affected areas, including Lekuangole, stated that they are currently monitoring the security situation and taking stock of lost family members and neighbors in their areas of habitual residence.





## **Event Tracking Report**

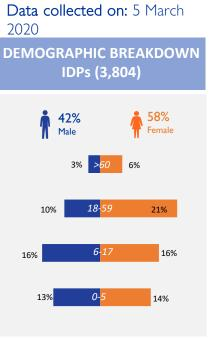
Pibor County

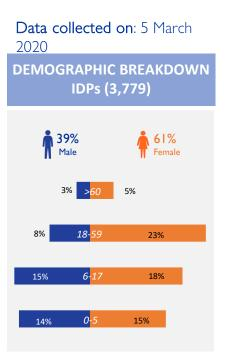
Fled from: Pibor/ Gogolthin Payam		
TRIGGER FOR MOVEMENT	Communal Clashes	
# of IDPs	3,804 (663HH)	
# of Returnees	-	
Fled to	Pibor UNMISS AA	
Mode of transport	On foot	
Nature of movement	Spontanoues	
Setting	Site	

Information source: Direct Visit/ Interviews with IDPs

Fled from: Lekuangole Payam		
TRIGGER FOR MOVEMENT	Communal Clashes	
# of IDPs	3,779 (703 HH)	
# of Returnees	-	
Fled to	Pibor UNMISS AA	
Mode of transport	On foot	
Nature of movement	Spontanoues	
Setting	Site	

Information source: Direct Visit/ Interviews with IDPs







# **Event Tracking Report**

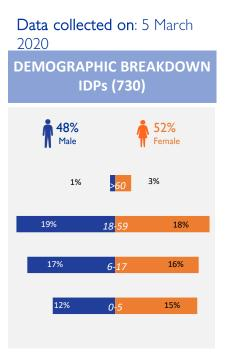
Pibor County

Fled from: Gumruk Payam		Data collected on: 5 March 2020
TRIGGER FOR MOVEMENT	Communal Clashes	DEMOGRAPHIC BREAKDOWN IDPs (178)
# of IDPs	178 (31HH)	<b>A6%</b> Male Female
# of Returnees	-	6% > <mark>60</mark> 5%
Fled to	Pibor UNMISS AA	10 <mark>% 18</mark> -59 21%
Mode of transport	On foot	10% <b>6-17</b> 11%
Nature of movement	Spontanoues	20% 0 <mark>-5 17%</mark>
Setting	Site	2070 0 2070

Information source: Direct Visit/ Interviews with IDPs

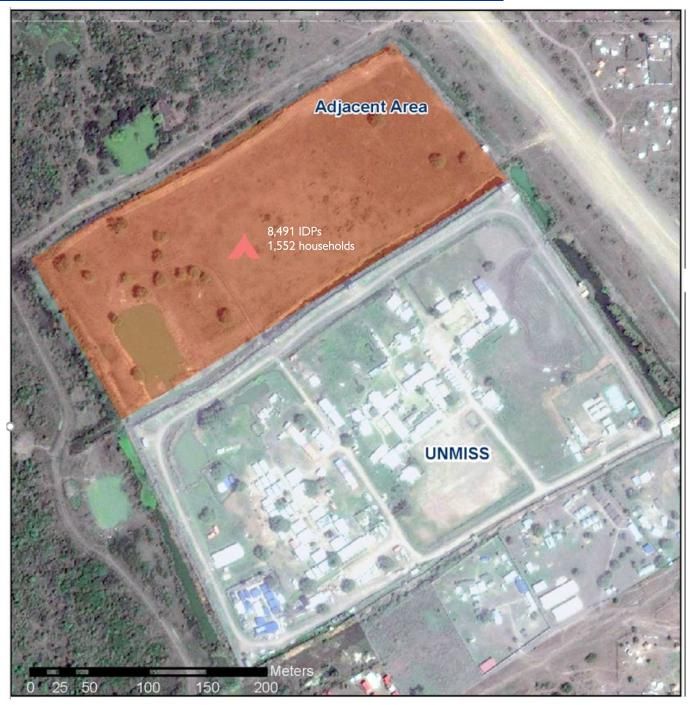
Fled from: Unknown		
TRIGGER FOR MOVEMENT	Communal Clashes	
# of IDPs	730 (125 HH)	
# of Returnees	-	
Fled to	Pibor UNMISS AA	
Mode of transport	On foot	
Nature of movement	Spontanoues	
Setting	Site	

Information source: Direct Visit/ Interviews with IDPs





Pibor UNMISS AA IDP Site – Satellite Imagery



#### Source: UNOSAT 2019-12-30

IOM DTM employs Event Tracking as a more rapid and localized assessment tool complementing overall efforts to report on IDP and returnee figures nationally. IOM teams access IDP / returnee locations and consult local key informants including community representatives, local authorities or humanitarian partners and triangulate findings to provide partners with the most accurate as possible, actionable and current data. This report combines findings from DTM Head count to provide best estimates on the population size at displacement site.

#### **DTM IS SUPPORTED BY**





